The Geology of Quarry Products

ΒY

S. W. Beyer and Ira A. Williams

WITH AN INTRODUCTION

ΒY

SAMUEL CALVIN

. = .

e

THE GEOLOGY OF QUARRY PRODUCTS

_

CONTENTS

РА	
Notes on the Geological Section of Iowa 1	
Sioux quartzite 1	93
Cambrian sandstones 1	
Prairie du Chien limestone 1	
St. Peter sandstone 1	94
Platteville and Galena limestones 1	
Maquoketa shales 1	
Niagara limestone 1	
Devonian system 1	
Lower Carboniferous, Mississippian 1	97
Pennsylvanian series 1	.98
Permian system 1	.99
Cretaceous system 1	.99
1	200
Geology of Iowa Quarry Products 2	201
Proterozoic 2	201
Sioux quartzite	201
Cambrian system 2	202
Potsdam series 2	202
Saint Croix sandstone 2	202
Ordovician system 2	203
Prairie du Chien limestone 2	203
Saint Peter, sandstone 2	203
	204
Galena limestone	204
Maquoketa shales 2	204
Allamakee county 2	205
Clayton county	207
Dubuque county 2	213
Fayette county	223
Howard county	224
Jackson county	225
Winneshiek county 2	227

CONTENTS.

Silurian system	
Niagara limestone	
Bremer county.	
Buchanan count	5y
	-
	/
_	۷
	•••••••••••••••••••••••••••••••••••••••
•	
**	
5	• • • • • • • • • • • • • • • • • • • •
	•••••••••••••••••••••••••••••••••••••••
	•••••••••••••••••••••••••••••••••••••••
	•••••••••••••••••••••••••••••••••••••••
	nty
Devonian system	
Benton county	
Black Hawk coun	ty
Bremer county	
Buchanau county	
Butler county	
	ty
	 Iles
	· · · · · · · · · · · · · · · · · · ·
•	
· · · · · · · · · · · · · · · · · · ·	
-	
	• • • • • • • • • • • • • • • • • • • •
	·····
	ous, Mississippian
	estone
	ounty
	aty
	ty
	y
Humboldt co	unty
Marshall cour	nty
Quarry ind	ustry

CONTENTS.

÷

Tests of Teclinend stone	PAGE 909
Tests of Le Grand stone	
Tama county	
Washington county	
Osage limestone	
Des Moines county	
Keokuk county	
Lee county	
Lonisa county	
Van Buren county	
Washington county	
Saint Louis limestone	
Des Moines county	
Hamilton county	422
Henry county	423
Humboldt county	425
Jefferson county	426
Keokuk county	428
Lee county	430
Mahaska county	436
Marion county	437
Tests of stone	443
Pocahontas county	444
Story county	446
Van Buren county.	448
Wapello county	454
Washington county.	460
Webster county	
Upper Carboniferous, Pennsylvanian	
Des Moines stage.	
Appanoose county	
Dallas county	
Davis county	
Guthrie county	
Hardin county	
Iowa county	
Jasper county	
Red Rock sandstone	
Lucas county	
Marion county	
Marshall county	
Muscatine county	
Polk county	
Wayne county.	
Webster county Missouri stage	
Adair county	
Adams county	
Cass county	
Clarke county	
Dallas county	487

CONTENTS.

•

PAGE
Decatur county
Fremont county
Guthrie county 494
Harrison county
Madison county 496
Analyses of shale and limestone 501
Mills county
Montgomery county 507
Page county
Pottawattamie county
Taylor county
Permian system
Webster county
Cretaceous system
Calhoun county
Cass county
Guthrie county
Pottawattamie county
Plymouth and Woodbury counties 521
Sac county
Pleistocene system
Acknowledgments
Analyses of Iowa coals 529
Analyses of limestones and chalks
Analyses of clays, shales and marls
Tests of Iowa building stones
Directory of Iowa limestone quarries by counties
Directory of Iowa sandstone quarries by counties 585

.

.

. .

.

YSTEM	SERIES	FORMATI	ON NAME	OOLUMNAR. SECTION	THICKNESS IN FEET.	CHARACTER OF ROCKS	
		Wiscons	in		0 - 80 +	BOWLDER GLAY, PALE YELLOW. VERY CALCAREOUS.	
		Peorian		Contraction of the second		SOIL BAND	
		Iowan	_		0-80+	BOWLDER GLAY, VELLOW, WITH VERY LARGE BOWLDERS.	
*		Sangam	011	and the state of the		SOIL PEAT AND FUREST BEUS.	
SYN	PLEISTOCENE	Illinoia			0-100+	BOWLDER CLAY, YELLOW.	
GUATERNASY	163		Yarmoi				SOIL, PEAT AND FOREST BEDS.
		Kansar			0-400+	BOWLDER CLAY, BLUE, JOINTED, WITH INTERCALATED STREAMS AND FOCKETS OF SAND AND GRAVEL.	
		Aftonia		strategic states and an exception of the second states of the second sta	0-40+	OF SAND AND GRAVEL. PEAT&FOREST BEDS, SOIL BANDS, ARIENS GRAVE	
		Pre-K	Sec. 1		0-80+	BOWLDER CLAYS, DARK. FRIABLE.	
48		Colorad			150	SHALES WITH SOFT LIMESTONES. IN FLACES CHALKY.	
CEDUS	UPPER ORETAGEOUS	Dakota	2		100	SANOSTONES.	
0				t Taxia da	20	RED SHALES AND SANDSTONES.	
PER-		Fort Dod	lge	a de la composition	20	GYPSUM.	
05					20	GYPSUM.	
	PEHNSYLVAHIAN	Missour	i		600	SHALES AND LIMESTONES.	
DARBORIFEROUS	F ENNS FLVENIUN	Des M	oines	and the second s	750	SHALES AND SANDSTONES WITH SOME BEDS OF LIMESTONE.	
688	MISSICSIPPIAN	St. Los	ls		100	LIMESTONE, SANDSTONE & MARLY SHAL	
0		Osaze	or Augusta		265	LARGELY CRINOIDAL LIMESTONE, WITH HEAVY BANDS OF CHERT, SOME SHAL	
		Kinderl			120	SHALE, SANDSTONE AND LIMESTONE, LIMESTONE IN PLACES OCLITIC.	
DEVORIAN	UPPER Devoniam	State (Lime Sweeth	Creek and Creek		(40) (120) (20)	LIME STONE, MOSTLY BRACHOPOD COULT MOSTLY SHALES (FEATURES EACH LINE SHALE (MIDDLE OFFONDELT ON THE MIDDLE OFFONDATION TO	
	MIDDLE	Cedar			100	LIMESTONES, SHALY LIMESTONES. SUME DOLOMITE IN THE NORTHERN COUNTIES.	
	DEVONIAN	Wapsip	injcon		60 - 75	LIMESTONES, SHALES. AND SHALY LIMESTONES.	
W		Gower			120	DOLOMITE, NOT VERY FOSSILIFERO LE CLAIRE PHASE EXTENSIVELY CROSS - BEDDED.	
SILURIAN	AIAG2RA	Hopkin	ton		220	DOLOMITE, VERY FOSSILIFEROUS, IN PLACES.	
		Maquo	keta		200	SHALE, SHALY LIMESTONES, AND, LOCALLY SEDS OF DOLOMIT	
	TRENTOH	Galena			840	DOLOMITE IN PLACES, IN PLACES UNALTERED LIMESTONES.	
NYI.		Platte	ville		00	MARLY SHALES AND LIMESTONES	
DRBOVICIAN		St.Pet	er		100	SANDSTONE.	
0.8	CANADIAN		Shakopee	P of P States	80	DOLOMITE.	
	en no carr		New Richmond		20	SANDSTONE.	
		Chien	Oneota		150	DOLOMITE	
			Jordan		100	COARSE SANDSTONE.	
BRIA	POTSDAM	POTSDAM St. Croix		a the state of the	50	DOLOMITE MORE OF LESS ARENACEOU	
CANBRIAN			Dresbach		150	SANDSTONE, WITH BANDS OF GLAUCONITE.	
ROT ER O Z O LO		Sloux	Quartzite	THE THERE	25	QUARTZITE.	

PLATE XXX-Geological section of Iowa.

.

CHAPTER IV

INTRODUCTION.

NOTES ON THE GEOLOGICAL SECTION OF 10WA.*

By SAMUEL CALVIN.

The columnar section is not drawn to scale. The approximate average thickness is indicated in the appropriate column.

The Sioux quartzite occupies only a few acres in the northwest corner of the state, and in this locality it is Cretaceous sediments which are found, in place, abutting against it. That it is pre-Cambrian in age admits of no doubt, and that it is the equivalent of the Baraboo quartzite of Wisconsin is equally certain. The 25 feet exposed in Iowa is only a small part of the thickness of this formation.

The Cambrian sandstones are exposed by the erosion of the river valleys in the northeastern part of the state. The basal contact with the older pre-Cambrian quartzites is not seen in Iowa; a thickness of fully 700 feet of this formation lies below the level of the Mississippi River at Lansing and New Albin. These sandstones have been referred to the Upper Cambrian, or Potsdam series, in the geological reports of Iowa and Wisconsin, and they have been very generally spoken of, collectively, as The *Potsdam sandstone* in discussions on the geology of the upper Mississippi valley. The special formation name, St. Croix, and the names applied to the smaller divisions, have been adopted from the reports on the geology of Minnesota.

^{*}Re-printed with some emendations, from The Journal of Geology, October-November, 1906, Chicago, Illinois 13

INTRODUCTION.

The Prairie du Chien limestone.-Following the Potsdam sandstone of the Cambrian System is a succession of beds, chiefly dolomites, which was originally recognized by Owen under the name of The Lower Magnesian limestone. Owen's name for this assemblage of strata was current among western geologists for many years after the publication of his reports, and in some recent publications the old name has been retained. It has been shown that the Lower Magnesian limestone consists of three geological units in its exposures near the Mississippi river, a sandstone member, The New Richmond sandstone, lying between masses of dolomite. The lower dolomite has been called Oneota limestone by McGee, while the upper member was described as the Shakopee limestone by the geologists of Minnesota. In the Lancaster folio, recently published by the United States Geological Survey, Owen's Lower Magnesian has been given a geographic name, and is henceforth to be known as The Prairie du Chien limestone. In the earlier reports on the Iowa Geological Survey McGee's name, Oneota limestone, was extended so as to make it the full equivalent of Owen's Lower Magnesian. Restricting the use of the term Oneota to the geological unit to which it was originally applied, and substituting Prairie du Chien for the original non-geographic term applied by Owen, the reason for the arrangement adopted in the columnar section will be apparent.

The St. Peter sandstone needs little comment further than to say that McGee, in his Pleistocene History of Northeastern Iowa, extended the application of the term downward so as to make it include the Shakopee and New Richmond of what is now termed The Prairie du Chien stage. It was assumed that the two sandstones are related, and the intervening Shakopee limestone is only an incident. Apart from the fact that they are made of quartz grains, the two sandstones have nothing in common. The New Richmond lies in thin beds; the surface of the beds is often ripple-marked; the individual grains, in the most perfect way imaginable, show secondary enlargement; some parts of the formation have been converted into a fair quality of quartzite. None of these things characterize the St. Peter.

The Platteville and Galena limestones.—The confusion which has arisen in connection with the use of the terms "Trenton" and

"Galena" as applied to certain Ordovician limestone; of the mid-western states, and the probable causes of such confusion, are discussed in the "Geology of Dubuque County," in Volume X of the *Iowa Geological Reports*. The assemblage of strata covered by the two names conjoined is divided by a persistent band of shale and shaly limestone carrying Orthis subaequata and O. tricenaria of Conrad as characteristic fossils. This band has been called the "Green Shales" in some Minnesota and Iowa reports. All the beds above the "Green Shales" are dolomitic at Dubuque, and, so far as concerns this locality, they have been consistently known as the Galena limestone ever since the publication of the report on the Geology of Iowa by James Hall in 1858. In localities where these beds are unaltered limestones, they have usually been spoken of as Trenton. Lithology, and not stratigraphy, was the basis of the classification. It is now proposed to use the term "Galena" for all the strata above the "Green Shales," whether they are dolomitic, as at Dubuque, or are non-dolomitic, as along the river at and above Decorah. Bain's name, "Platteville," is acceptable for the beds below the top of the "Green Shales."

The Maquoketa shales were so named by White in his report on the Geology of Iowa, published in 1870. The beds are, in part only, the equivalent of the Cincinnati shales of Meek and Worthen, of the Richmond shales of some recent authors, of the Hudson River shales of the New York geologists.

The Niagara limestone.—Lithologically, the Niagara series of Iowa is wholly unlike that of New York. There are no sandstones, no shales, practically no unaltered limestones. In the mid-west the Silurian is represented by a great body of dolomite in which there is more or less commingling of the Clinton and Niagara faunas of the region farther east. In some cases a number of life zones may be recognized. Syringopora tenella characterizes one of these; Pentamerus oblongus, another; another has Caryocrinus, Eucalyptocrinus, and related forms as diagnostic types; and others, like that carrying Dinobolus conradi, are marked by still different species. But these zones are not well set off one from the other, and in many localities there is more or less of intermingling of forms from adjacent zones. The lower part of the Niagara limestone, including the zones

INTRODUCTION.

between the base of the formation and the top of the Pentamerus-bearing beds, is quite distinct from the upper portion which includes what have been called the Le Claire and the Anamosa limestones. In the earlier volumes of the current series of *Iowa Reports* the lower phase was designated the Delaware stage, and the upper has been called by Norton the Gower stage. The term "Delaware," however, as the name of a geological unit, was used by Orton for a phase of the Ohio Devonian as early as 1878, and it is proposed* to use "Hopkinton" in place of the preoccupied term "Delaware" for the lower phase of the western Niagara. All the characteristics of this stage are well displayed in the quarries and ravines within a radius of two or three miles around Hopkinton in Delaware county, Iowa.

The Devonian system.—The Devonian is represented in Iowa by an assemblage of sediments carrying characteristic Devonian faunas. It is not possible, however, definitely to correlate any part of the western Devonian with any part of the sediments referred to the same system in New York. There is certainly nothing west of the Mississippi which can be said to represent the Helderberg or Oriskany of the East, and the New York Corniferous, or Onondaga, is but doubtfully indicated by a few species. The faunal relations of our Devonian, so far as it is possible to recognize such relations, are with the divisions generally known as Hamilton and Chemung. The conditions of sedimentation were different in the two areas, mechanical sediments and turbid waters prevailing in one, clear seas and organic deposits characterizing the other; geographically the basins were separate; a very large proportion of the species are quite distinct and are useless for purposes of correlation. Of the species which are common the order in which they arrived in the respective basins is not the same, some of the upper Devonian forms of New York appearing early in Iowa, while some of the earlier ones came late. In a general way, therefore, but not in any way definite or specific, the Middle and Upper Devonian may be recognized; but not even in the most general way can we point to anything corresponding to the Lower Devonian of the New York section. Indeed, the remarkable lung fish, Dipterus, which elsewhere is found only in the Upper

^{*} See report on the Geology of Winneshiek county, vol. XVI, page 60.

Devonian, occurs in Iowa in formations which have been tentatively referred to the Middle Devonian, as well as in formations which have been correlated with the upper division of this system. The system has been divided in Iowa on the basis of an apparent unconformity; faunally the two divisions are not very distinct. The intimate faunal relations between the Independence shales, near the base of our Devonian, and the Lime Creek shales, above the unconformity near the top, are noted in the reports on Cerro Gordo and Buchanan counties. The three units referred to the Upper Devonian—the Sweetland Creek shales, Lime Creek shales, and State Quarry limestone—do not lie one above the other, but each is locally developed and appears to lie unconformably on the Cedar Valley limestones.

In Cedar, Linn, and Scott counties the Devonian follows the Silurian conformably, but in the northern counties, Uloward, Winneshiek, and Fayette, there is a record of subsidince due to crustal warping after the Devonian was fairly well advanced, and the rocks of this later system overlap the whole Niagara, and, in the counties named, their eastern edge rests on deeply eroded Maquoketa.

The Lower Carboniferous, Mississippian.-It is possible, indeed probable, that there is an unconformity between the Devonian and Lower Carboniferous, but it has not been positively demonstrated. The actual contact of Devonian and Kinderhook has not been observed. The faunal break is not exceptionally great. The stromatopores, favosites, and most of the other corals characteristic of the Devonian do not appear in the Kinderhook, and the same is true of the Stropheodontas, Strophonellas, and Atrypas; but the Orthothetes, Rhipidomellas, Spirifers, and Cyrtinas have pronounced Devonian relationships. Productella pyxidata and Ptyctodus calceolus, collected in the Kinderhook of Missouri, furnish other points of affinity between the Kinderhook and Devonian faunas. On the other hand, leaving out Productella, the Productidæ of the Kinderhook are decidedly Carboniferous, and the fish fauna in general points unmistakably in the same direction. The Burlington limestone and the Keokuk limestone of the earlier geologists of Iowa and Illinois have been united under the term "Osage" or "Augusta." While the two alternative names are not quite synonymous, it is prob-

INTRODUCTION.

able that geologists will unite on the term "Osage" for the assemblage of limestones, cherts, and shales under consideration. So far as concerns Iowa, the St. Louis limestone brings the Mississippian to a close, and this formation remains as originally defined, the line between the Osage and the St. Louis being drawn at the pronounced unconformity at the top of the Warsaw beds. When the later Mississippian, the Kaskaskia or Chester, was deposited, the shore lines, so far as now known, lay outside the limits of our state. That the greater part of the Mississippian was characterized by comparatively arid climate is supported by many lines of evidence.

The Pennsylvanian series includes the productive Coal-Measures and presents the usual characteristics, biologic and lithologic, of equivalent deposits in other parts of the world. One of the most pronounced unconformities in the Mississippi valley occurs between the Upper Carboniferous and the older formations. When the Pennsylvanian series began, the shore-line was probably as far south as Arkansas. There are indications that, at that time, Iowa stood higher with respect to tide level than it does at present, and deep erosion trenches were cut in the Silurian, Devonian, and Lower Carboniferous formations. When subsidence allowed the sea to return, it advanced upon a scarred and eroded surface, depositing shales and sandstones of the Des Moines stage in old drainage channels, and over the surface generally, as far to the northeast as Delaware and Jackson counties. In the counties last named remnants of Coal-Measure strata are found in troughs cut in Silurian, even in Ordovician, beds, and similar remnants occur in old river channels cut in the Devonian limestones of Muscatine, Linn, and Johnson counties. The extreme advance of the coal-measure sea was of comparatively short duration. For the greater part of the Des Moines stage, so far as it is represented in Iowa, the shore-line oscillated back and forth over the area now occupied by the valleys of the Des Moines and the Skunk rivers. Within this area there are records of numerous slight movements of elevation and subsidence.

The sediments referred to the Missouri stage follow those of the Des Moines without break. The crustal oscillations seem to have been less numerous; the waters were clearer; the climate was less humid; arenaceous deposits are scarce; limestones and shales make up the bulk of the sediments of this stage; progress was made toward the more arid conditions of the Permian.

The Permian.—The gypsum beds in Webster county, together with the associated red shales and sandstones, have been referred by Professor Wilder to the Permian system. By some writers they have been referred to the Triassic, by some to the Cretaceous. These beds contain no fossils, and their stratigraphic relations are such as to lend no aid in determining their exact position in the geological column. They lie unconformably on deposits of the Des Moines stage; in some places they rest on St. Louis limestone, for erosion had cut through the whole thickness of the Des Moines sediments before conditions favoring the deposition of gypsum began.

The Cretaceous system.—The Dakota and Colorado stages of the Upper Cretaceous are represented in northwestern Iowa by a series of sandstones, shales, and chalky limestones. In his report on the Geology of Iowa, published in 1870, White divides the Iowa Cretaceous into the "Nishnabotany sandstone," the "Woodbury sandstones and shales," and the "Inoceramus beds." The sandstones along the Nishnabotna river, as well as those at Sergeants Bluff and Sioux City in Woodbury county, together with some interbedded shales, are referable to the Dakota stage; while the main body of shale and the calcareous Inoceranius beds represent the Fort Benton division of the Colorado. It is not certain that there is any true Niobrara in Iowa. During the long interval between the Upper Carboniferons and the Upper Cretaceous the surface of Iowa was deeply eroded, and it was on such a surface that the Cretaceous sediments of the state were unconformably deposited. Since the Cretaceous, these sediments, which were comparatively thin at the most and imperfectly consolidated, have been extensively removed by erosion, and now occur in more or less isolated patches. On the geological map of Iowa the Cretaceous is indicated over the entire area upon which it was originally spread, the thick mantle of drift covering that part of lowa making it now impossible to outline the individual remnants.

INTRODUCTION.

The Pleistocene deposits.—Iowa was exceptionally fortunate in its location with reference to the movements and marginal limits of the successive ice-invasions of the Glacial epoch. The state, therefore, offers unusual facilities for the study of the relative age and differential characters of the several sheets of drift which make up the great body of mantle rock within the limits of the glaciated area. The succession of the glacial and interglacial stages which have been recognized by members of the national and state surveys is indicated in the columnar section, and the subject will be found discussed in the national and state reports.

THE GEOLOGY OF IOWA QUARRY PRODUCTS.

BY S. W. BEYER AND IRA A. WILLIAMS.

The Proterozoic.

The Proterozoic is represented by the Sioux Quartzite, which, while known to underlie a considerable area in the northwest corner of the state, exhibits outcrops over a very limited territory in the extreme northwest corner of Lyon county. Small openings have been made and small quantities of the indurated sandstones have been removed from time to time. While Iowa is capable of producing much larger quantities, owing to lack of transportation facilities the trade is supplied from the quarries at Sioux Falls, South Dakota, and the Pipestone district in Minnesota.

The stone varies from a light pink to a deep purple in color, with shades of red prevailing. It also varies greatly in state of induration, texture and structure. As a rule it is typically quartzitic, presenting the characteristic porcelain-like fracture on freshly broken surfaces. Occasionally it is poorly cemented and may be crumbled between the thumb and fingers. In texture it presents normally a fine even grain, although conglomeratic facies on the one hand and slaty on the other are known. In general the quartzite occurs in fairly heavy to massive beds, in approximately horizontal position or dipping at a low angle. In places the beds thin greatly, lack constancy and even show false bedding.

The normal quartizte affords the most durable structural material native to Iowa, and is especially well adapted for heavy masonry and street paving and all purposes where strength and durability are required. It is also well adapted for use in fronts and trimmings of buildings. It takes and holds a high polish and is desirable for decorative purposes. On account of its great hardness it is expensive to dress and because of this fact will never be used extensively save for the most costly and permanent structures.

The Cambrian.

POTSDAM SERIES.

THE SAINT CROIX SANDSTONE.

Only the uppermost division of the Cambrian is known to occur in Iowa. The principal outcrops are confined to the Mississippi river and its immediate tributaries in Allamakee and Clayton counties and are referred to the Saint Croix stage, supposed to be the equivalent of the Potsdam of New York.

The Saint Croix comprises three rather easily separable members, the Dresbach sandstone, the Saint Lawrence limestone and




FIG. 7-St. Croix sandstone at McGregor, showing absence of well defined bedding planes.

shales and the Jordan sandstone, named in ascending order. As a rule all of the beds comprising the series are wholly unindurated or are but poorly indurated and as a consequence are of but small importance as a source of quarry products. Certain layers immediately below the Saint Lawrence shales are slightly indurated and have been used to some extent for structural purposes.

As far as known such use has been confined to Allamakee county. The chief openings were made along the Mississippi and immediate tributaries from New Albin to Lansing and from a horizon varying from one hundred to one hundred and fifty feet above the river.

The sandstone carries a calcareous cement, lacks durability and is not readily accessible and deserves mention only as having been used to a very limited extent as a structural material.

The Ordovician.

The Ordovician system of rocks comprises two series, a lower, the Canadian, and an upper, the Trenton. The former may be readily subdivided into two stages, one which is prevailingly a massive dolomite and known in the later publications of the U. S. Geological Survey as the Prairie du Chien limestone,* and the other, a well-marked sandstone horizon, the Saint Peter.

The Prairie du Chien limestone comprises a lower massive dolomite which the present Survey has designated the Oneota limestone, a medial sandstone, the New Richmond, and an upper dolomite, the Shakopee limestone. Near the base of the Oneota limestone, above about ten to fifteen feet of arenaceous limestone, there are thirty to forty feet of evenly bedded dolomite, excellently adapted for the various grades of dimension stone and the really only important quarry horizon in the Prairie du Chien limestone.

The beds representing the Saint Peter sandstone are usually not sufficiently indurated to merit consideration as a building stone. Occasional beds are indurated locally and have been developed to a very limited extent.

^{*} In the reports on Winneshiek and Clayton counties, volume XVI of these reports, this stage is called the Lower Magnesian, but this term is now superseded by the one here used in accordance with a recent decision of the Board on Geologic Names of the U.S. Geological Survey. See Lancaster-Mineral Point Folio, page 3

The Trenton series comprise the Platteville, Galena and Maquoketa stages, according to the present terminology adopted by the Survey. All of the members have furnished some structural material, although quarrying operations have been limited to the Platteville and to the dolomitized portion of the Galena. The most important horizon, known as the "Lower Buff Beds," attaining a thickness of more than twenty feet, occurs near the base of the Platteville and is separated by a few feet of shale from the Saint Peter sandstone.

The upper Platteville, while usually thinly bedded and often decidedly argillaceous, is quarried to some extent. The Galena limestone, as it occurs in Dubuque county, affords stone suitable for massive masonry and has been so utilized to a limited extent. To the northward it becomes less magnesian to non-magnesian and is practically worthless for structural purposes. The Galena is separated from the Platteville by a calcareous shale, the "Decorah Shale" of Professor Calvin, the "Green Shales" of the Minnesota geologists, which is worthless save as a possible source of material for cement manufacture.

The uppermost member, the Maquoketa, is of small importance as a source of quarry products. The Middle Maquoketa cherts may prove to be serviceable road material, while the calcareous to dolomitic layers in the Lower and Upper Maquoketa have been quarried locally. The shales of the Lower Maquoketa afford material suitable for the manufacture of Portland cement.

It is probably true that no other rock system is potentially richer in quarry products than the Ordovician. This wealth of material has been but little developed in Iowa. The lack of development is due to several causes. In the first place, first class material constitutes only a small proportion of the entire assemblage of beds. As yet the demand for the waste which could be utilized as crushed stone is small. In the second place the counties in which the Ordovician beds occur are poorly supplied with transportation facilities, away from the immediate vicinity of the Mississippi river. Third and last of the important factors, is the introduction of cheap substitutes for building stone. Stone of usable quality can be obtained in every township, oftentimes on every farm over considerable

portions of the Ordovician area. As a consequence, the outlook is not encouraging for the immediate future.

ALLAMAKEE COUNTY.

The Ordovician covers the entire county with the exception of narrow belts along the Mississippi and Oneota rivers and their immediate tributaries, where the beds have been removed through erosive agencies and the Saint Croix sandstone exposed. Good quarry stone occurs at several levels, notably near the base of the Oneota and of the Platteville limestone formations. Above the ten or fifteen feet of arenaceous limestone or calcareous sandstone at the base of the Oneota there are thirty or forty feet of evenly bedded, fine-grained, buff, dolomitic limestone in layers varying from a few inches to three feet in thickness and in blocks oftentimes many feet in width and length. In the eastern portions of the county in the vicinity of New Albin, Lansing and Harpers Ferry the beds have been worked to some extent but are not of especially good quality. In the northwestern portion of the county, the same beds afford material of superior quality for the various grades of masonry, although on account of the absence of suitable facilities for transporting the product, they have been but little developed. Great blocks detached from the parent ledges through the undermining of the friable sandstones below, retain their angularity and otherwise demonstrate their durability though they have been exposed for hundreds of years. At the present time only sufficient quarrying has been done to demonstrate the wonderful possibilities of this horizon as a source of wealth which may in time be utilized.

Above these beds in the basal portion of the Oneota there are occasional beds suitable for structural purposes but as a rule the stone is massive, with only occasional irregular bedding planes, which renders quarrying difficult. Besides, the beds are rather coarse textured, vesicular, and oftentimes arenaceous or cherty. The upper Prairie du Chien beds generally show layers of sandstone and shale interstratified with the dolomitic beds, and possess little to commend them for quarry purposes.

As a rule the Saint Peter sandstone is not sufficiently indurated to deserve notice as a quarry stone. There are a few small



FIG. 8-Effect of weathering on hard beds of Saint Peter sandstone near Heffner's.

patches which are exceptions to the general rule, the stone being sufficiently cemented to be used for rough masonry. It has been so used to a limited extent. Such outcrops may be viewed three miles east of Waukon in the south half of section 27 in Makee township and in the southwest quarter of section 14, Franklin township, near Smithfield. At the latter place the sandstone carries a siliceous cement and forms cliffs thirty or forty feet in height and in some cases breaks into massive angular blocks showing marked ability to resist the agencies of disintegration.

The second important quarry horizon in the Ordovician in the county comes in the lower Platteville and is the equivalent of the "Lower Buff Beds" of the Wisconsin geologists. These beds are separated from the Saint Peter sandstone by five or six feet of greenish or bluish shale and comprise a heavy bedded dolomitic limestone aggregating twenty to twenty-five feet in thickness and composed of layers varying from six inches to three feet or more in thickness. The stone is hard and compact and yellow to buff in color and is capable of furnishing blocks of almost any desired dimensions. These beds are available at numerous points in the county, notably in the valley of Paint creek in Paint Creek township, and in Franklin township, but they have been but little developed.

The Platteville, above the Lower Buff Beds is very variable lithologically. There is a continual alternation of shales and limestones, the limestones predominating. The limestone in general is dull colored, shades of blue prevailing and is often argillaceous. It is generally fine-grained, compact, and occurs in thin beds rarely exceeding six inches in thickness. It breaks with a conchoidal fracture and does not tool easily. Beds which appear to be firm when first quarried, slake readily when exposed to the weather. The upper beds have been quarried to a limited extent near Waukon along Village creek. The stone is a blue to slaty colored limestone, but weathers to various shades of yellow and buff; is hard and fine-grained and occurs in layers of from three to six inches in thickness. The layers are variable in composition and state of induration and, as a consequence, in weather resisting qualities, and they must be selected with considerable caution when used in permanent structures. Similar sections may be viewed north of Postville, where some quarrying has also been done.

The upper quarry beds north of Waukon are overlain by an important deposit of calcareous shale aggregating twenty to thirty feet.

The Galena as developed in Allamakee county affords nothing of importance in the way of quarry products.

CLAYTON COUNTY.

All of the major divisions of the Ordovician are well developed in Clayton county and all supply products of economic importance. The principal quarry horizons are confined to the Prairie du Chien and Galena-Platteville. The outcrops of the Prairie du Chien formation are confined to the Mississippi river and its immediate tributaries in Mendon and Clayton townships, disappearing under the river a short distance north of Guttenberg. For the most part the Oneota division is composed of a coarse, vesicular dolomite, varying from light gray to buff in color and showing but few bedding planes. The lower thirty or forty feet is in ledges varying from two to four feet in thickness and has been quarried at several points near McGregor and North McGregor. The beds near the top are sometimes cherty and some of the beds carry an abundance of calcite in the caverns. Above the quarry ledges the dolomite is more massive, coarser in texture and shows a decidedly pitted surface when weathered. As a general rule the upper fifty feet of the Prairie du Chien contains thin bedded sandy or shaly layers aggregating about fifteen feet, which are overlain by brecciated and concretionary beds, the Shakopee, aggregating a thickness of about forty feet. While the Prairie du Chien attains a thickness of more than two hundred feet in the county, only the lower beds already described have been quarried, and even these only in a small way.

The Galena-Platteville supplies two well known quarry horizons which correspond in a general way to the "Lower" and "Upper" quarry beds of Dubuque and other counties. The lower horizon is sometimes known as the "Lower Buff Beds" and consists of a fine-grained magnesian limestone which occurs




FIG. 9-Quarry in Lower Buff beds at McGregor. Thin-bedded limestone is seen at top.




PLATE XXXI-Quarry of Clayton White Sand Company, Clayton, Clayton county, Iowa. The beds developed belong to the Saint Peter sandstone and are almost free from impurities.

CLAYTON COUNTY.

in layers ranging from eight inches to three or even four feet in thickness. It is blue on fresh faces but upon exposure weathers to a buff color. It breaks readily along bedding planes into slabs of almost any thickness and is cut by sufficient vertical joint planes to facilitate quarrying. These lower beds are being developed near McGregor and Guttenberg and are easily available at numerous other points. They comprise a thickness of from fifteen to twenty feet. The lower quarry beds are overlain by thin bedded, very fine-grained and compact limestone somewhat unevenly bedded and light blue-gray in color. In places these beds are decidedly marly in character. They attain a thickness of twenty-five to thirty-five feet. These thin beds are overlain by the "Green Shales" of the Minnesota geologists. The second important quarry horizon is near the top of the Galena-Platteville and develops the dolomitic beds of the Galena. Numerous quarries have been opened in these beds, including those in the vicinity of Monona, Elkader, Garnavillo, St. Olaf, Farmersburg, in Cox Creek township, the lime kilns at Guttenberg and numerous other points. The upper Galena comprises a heavy bedded, sub-crystalline dolomite, rather coarsely granular, more or less vesicular and buff in color. It weathers very irregularly and presents a rough pitted surface when long exposed. The beds vary in thickness from a few inches to five feet or more. The heavy beds often grade downward into a less heavily bedded mottled zone which is only slightly dolomitic. A few representative sections of the Galena-Platteville are given herewith:

CLAYTON SECTION.

		FEET.
11.	Dolomite, heavy bedded (Galena)	150
10.	Shale, green, at the top of the Platteville	2 - 3
9.	Limestone, similar to No. 7	8
8.	Shale, bluish-green	2
7.	Limestone, in regular beds four to eight inches thick,	
	very fine-grained and compact, blue and buff in color.	u
	Occurs in thicker layers than No. 5	15
6.	Shales, green, calcareous, containing lenses and bands	
	of limestones rich in fossils. Among the most com-	
	mon are Orthis subaquata and branching monticulip-	
	oroids	5

GEOLOGY OF IOWA QUARRY PRODUCTS.

5.	Limestone, thin-bedded and compact, with marly layers one to two inches thick separating many of the beds. Latter are irregular in thickness and range from one to three inches. The marly partings do not always appear on fresh joint faces but stand out on weathered	
4.	surfaces Limestone, dolomitic, compact, blue when fresh but weathering to buff on exposure; in even beds eight inches to two feet thick, contains few or no fossils. The quarry beds at Guttenberg and McGregor and	25
3.	the "Lower Buff Beds" of some writers Shale, green, immediately overlying the St. Peter sand- stone	25 2
2.	Sandstone (St. Peter)	85
1.	Limestone, Prairie du Chien, to low water in Mississippi	90
	GUTTENBERG SECTION.	
5.	Limestone, dolomitic, in heavy ledges, vesicular, coarse,	FEET.
4.	buff colored, the typical Galena dolomite Limestone, magnesian, in beds two and three inches to	100
	one foot thick, mottled gray and buff, only partially dolomitized and containing sixteen per cent of mag- nesium carbonate; part of the rock is very fine-grained, compact and gray colored, while other portions are buff and have a rough, coarser feel. Contains some chert in bands and scattered nodules. In these beds	
	are located the quarries supplying rock for the lime kilns at the base of the bluff	60
3.	Limestone, gray, non-magnesian, fine-grained, compact, in thin and uneven beds. Lower portion not well exposed on the ridge, since it is partially covered with	
2.	talus and soil Limestone, dolomitic, blue when fresh but weathering to buff, beds eight inches to two feet thick. In these	85
1.	"Lower Buff Beds" the quarries are located Sandstone, Saint Peter, not exposed here, but known to rise ten feet above the river	15
	ELKADER SECTION.	
_		FEET.
5.	Dolomite, light blue, rather compact, in ledges six inches to two feet thick. Some of the upper strata are sep- arated by thin layers of reddish fissile shale	25
4.	Dolomite, light gray to buff, containing many small cav- ities, ledges varying in thickness from one to five feet,	
3.	most of them being over two feet thick Dolomite, buff, massive, weathers irregularly, forming	25
0	pitted surfaces	70
$rac{2}{1}$.	Unexposed Limestone, non-magnesian, in thin beds, compact, fos- siliferous, contains chert nodules arranged in bands,	35
	exposed to river	25

DUBUQUE COUNTY.




FIG. 10-Stone bridge at Elkader; built of Galena limestone.

Numbers 4 and 5 in the above section are being quarried. Rock for the stone bridge in Elkader was obtained from this quarry. Numerous other sections might be mentioned but the main features are given above.

In places the entire assemblage of beds appears to be nondolomitic, a feature which is not peculiar to Clayton county but is known to be characteristic of the Galena in northeastern Iowa.

The Maquoketa division of the Ordovician is more highly calcareous than equivalent beds in Dubuque and other counties to the south and yet does not contain beds which have been quarried to any extent in the county. The chert beds above the middle of the formation are sufficiently inducated to be used for road material.

DUBUQUE COUNTY.

The Ordovician system, as developed in Dubuque county, comprises four well marked divisions, the Saint Peter sandstone, the Platteville limestone, the Galena limestone, and the Maquoketa shales. Exposures of the first occur along the Mississippi bluffs from a mile or two above Spechts Ferry to Zollicoffer Lake, a distance of five or six miles. It is represented by a rather ferruginous, variegated, coarse-grained sandstone. It is friable, though the upper beds are sometimes sufficiently indurated to be used as a quarry stone. It has been used to some extent in the vicinity of Spechts Ferry.

The Platteville limestone comprises a series of interbedded limestones and shales, some of the limestone beds being dolomitized. A general section, according to Calvin and Bain, is as follows:

FEET	r
8. Shale to shaly limestone or interbedded limestones and shales. 5	
 Limestone, bluish, rather coarse-grained, in thin layers ranging from three to six inches in tbickness	
 6. Shale, bluish or greenish, very soft, plastic, with thin lenticular sheets of limestone distributed irregularly through it ("Green 	
Shales'') 12	
5. Limestone, bluish beds, weathering brown, coarser grained and less fossiliferous than beds below	
4. Limestone, heavier, coarser layers, ledges up to fifteen inches,	
resist weathering well	
erous, bedding planes very uneven and undulating, weathered surfaces show thin shale partings; shale often quite bitumin- ous. With the two zones above constitutes the "Lower Blue	
Beds''	
2. Limestone, dolomitic, earthy, impure, non-crystalline, hard, firm; beds range from eight inches to three feet in thickness	
and are well suited for heavy masonry. "The Lower Buff Beds"	
1. Shale, bluish to greenish, weathers to ashen or yellow, "Basal Shale"	
Number 2 in this section is the most highly prized for any	

Number 2 in this section is the most highly prized for quarry purposes although quite generally obscured by talus slopes. This is the horizon which has been so extensively developed and is deservedly popular for heavy masonry at Minneapolis and Saint Paul.

The following sections in the vicinity of Spechts Ferry give the details of the Platteville.

	SPECHTS FERRY SECTION.	00000
11.	Dolomite, thin-bedded, brown, with shaly partings	FEBT.
	(G a lena)	4
10.	Limestone, thin-bedded, imperfectly dolomitized, with	
	fossil brachiopod shells only slightly changed; the lime-	
	stone brown, earthy, non-crystalline, but evidently of	
	the Galena type	3

DUBUQUE COUNTY.




PLATE XXXII-View three-fourths of a mile below Spechts Ferry, showing in ascending order: 1. Saint Peter sandstone. 2. Basalshale. 3. Lower Buffbeds. 4. Thin, brittle, blue beds.

.

DUBUQUE COUNTY.

9.	,, ,, ,, ,, ,, ,, ,, ,, ,, ,, ,, ,, ,, ,, ,, ,,	FRET.
8.	(Galena) Limestone, thin beds with much shale in the partings; in part a true shale. This member is almost entirely shaly a few rods above the station on the road leading	3
	to Dubuque	5
7.	Limestone, bluish, rather coarse grained, with dissemi- nated fossils; in beds varying from three to six inches	
	in thickness	25
6.	Shale, bluish or greenish, containing occasional thin beds or discontinuous flakes of limestone; the "Green	
	Shales'' of the Minnesota geologists	12
5.	Limestone, thin-bedded, bluish, rather coarse-grained, weathering brownish in color	5
4.	Limestone in rather heavy layers which range up to fif- teen inches in thickness; bluish on fresh fracture, but	
	weathering to buff on exposure	5
3,	Limestone, brittle, fine-grained, blue, very fossiliferous, breaking up on weathered surfaces into flexuous lay-	
	ers about two inches in thickness	20
5.	Limestone, "Lower Buff Beds," exposed, about	8
1.	Limestone; unexposed to level of water in river, about	45

About three-fourths of a mile below Spechts Ferry the . "Lower Buff Beds" show a thickness of twenty feet. A quarry in section 10 of Peru township, two miles below Spechts Ferry, shows the following beds:

		FEET.
5.	Limestone, blue, thin-bedded at the top of the section	2
4.	Shale, the equivalent of the "Green Shales"	8
3.	Limestone, heavy ledges of fairly good building stone, bluish, but weathering into buff on exposed surfaces, equivalent to numbers 4 and 5 of the Spechts Ferry	
	section	10
$^{2.}$	Limestone, thin-bedded, brittle, blue, fossiliferous	16
١.	Limestone, heavy, "Lower Buff Beds," good quarry	
	stone	10

The Lower Buff Beds are not sufficiently accessible to attain much importance in the county, as a quarry stone. The pure limestone beds above while more readily available are not sufficiently durable to command attention.


The Galena limestone affords an important quarry horizon in the upper beds and one much more generally available than the Lower Buff Beds. Numerous quarries have been opened and operated in the vicinity of the city of Dubuque, near Graf on the Chicago Great Western, and along the Illinois Central at the crossing of the North Cascade road.

The rock quarried is thin-bedded above, ranging from four to ten inches and separated by thin shaly partings becoming heavier below, the beds attaining four feet or more in thickness. The rock is hard, granular, completely dolomitized, and rough and vesicular on exposed surfaces. It does not make a good appearance in dressed stone work but is excellent for ashlar, rough dimension work and heavy masonry. In bridge work, foundations and lower courses in large buildings it makes an excellent appearance.

One of the most complete and representative sections in the county may be seen at the Eagle Point Lime Works. The following sequence of beds may be studied:

	FEED	г.
15.	Loess-covered slope above the outcropping ledges of Galena	
	limestone, culminating in a prehistoric mound at the summit	
	of the bluff	5
14.	Dolomite in ledges, varying from two to three feet in thickness 10)
13.	Dolomite, two or three rather heavy ledges containing large	
	numbers of the problematic fossil, Receptaculites oweni	
	Hall. Receptaculites is found sparingly in other members	
	of the section. At this horizon, which will be called the	
	Receptaculites zone, it is exceedingly abundant	2
12.	Dolomite, heavy-bedded, typical (jalena, hard, crystalline and	,
12.	relatively free from chert; in ledges three to six feet in thick-	
	ness	0
11.	Dolomite, bed containing pockets of calcite; the calcite in	0
11.	,	3
10	Dolomite, bed containing large quantities of chert	-
10.	,	t
9.	Limestone, ledges showing the characteristics of the typical	
	Galena, hard, compact, crystalline, completely dolomitized,	ò
0	with small amount of chert	-
8.	Dolomite, thick, massive beds with large amount of chert 12	
7.	Dolomite, thick beds, crystalline, the ordinary type 6	5
6.	Dolomite, ledge varying in texture, containing small pockets	•
	of calcite and some chert; a single specimen of Receptacu-	
~	lites found in this ledge	ł
5.	Dolomite, heavy ledge nearly on a level with the top of lime	~
	kiln	5
4.	Dolomite varying in aspect according to degree of weathering;	_
	at Eagle Point showing bedding planes 10 to 18 inches apart. 15	5
3.	Dolomite; massive, crystalline; bedding planes almost com-	
· .	pletely obliterated)
2.	Limestone, incompletely dolomitized beds with shaly partings	
	at intervals of six, eight, or ten inches 10)

DUBUQUE COUNTY.



.

PLATE XXXIII-Quarry and plant of Eagle Point Lime Co.. Eagle Point, Dubuque county, Iowa.

.

·




PLATE XXXIV-The chert beds of the Maquoketa afford excellent material for road work. Clermont, Fayette county, Iowa.

FAYETTE COUNTY.

FEET.

Numbers 12 to 14 inclusive, comprise the most important quarry beds. The chert beds comprising numbers 6 to the base of 12 are suitable for crushed stone products and are also used for lime. They are not considered desirable for structural purposes.

From the Eagle Point Lime Works the beds dip more or less uniformly to the south and west.

Most of the quarries near Dubuque operate the beds above number 13 in the Eagle Point section. About the middle of this division occurs the "cap-rock" of the miners, a heavy, firm layer about two and one-half feet in thickness with an eight or nine inch layer below it.

The Maquoketa shales contain certain indurated layers throughout and impure, earthy dolomite layers above. None, however, are of sufficient importance to be worthy of special mention for structural purposes and have not been quarried in the county.

FAYETTE COUNTY.

The Maquoketa occupies a considerable area in the northeast corner, practically the entire area north of Turkey river, and appears along the principal streams in the northeast third of the county, notably along the Volga, Turkey, and Little Turkey rivers, and Otter and Bear creeks. Some quarrying has been done in the vicinity of Clermont, the Lower Maquoketa beds being developed. In a few places the less cherty layers of the Middle Maquoketa division yield a material suitable for rough masonry. The chert beds of the Middle Maquoketa as developed at Clermont are dolomitic and cherty and afford an abundance of material suitable for road work, railway ballast and concrete. The beds of the Upper Maquoketa are predominantly argillaceous and are of interest as a possible source of material suitable for the manufacture of Portland cement.




FIG. 11-Beds of Isotelus maximus which constitute the basal deposits of the Maquoketa shales; north of the bridge in section 35. Clermont township. The beds have attracted some attention as a possible source of Portland cement materials.

HOWARD COUNTY.

Both members of the Ordovician as developed in Howard county are exposed in the vicinity of Florenceville. Excellent sections of both the Galena-Platteville and the Maquoketa occur in the northern tier of sections in Albion township but as yet the beds are almost wholly undeveloped. The quarry below the mill at Florenceville shows the following beds:

			FEET.
	2.	Limestone, irregularly bedded, fine-grained, fossiliferous,	
		with shaly partings; some of the layers represented by	
		detached nodules and irregular lenticular slabs of	
		limestone imbedded in shale	10
	1.	Limestone, regularly bedded in layers a foot or more in	
		thickness, without shaly partings, rather coarse-	
		grained, beds cut by definite joints, joint faces pitted	
•		and roughened by weathering	8
		•	

Number 1 furnishes a durable grade of building stone. The rock is magnesian, sub-crystalline and practically non-fossiliferous.

JACKSON COUNTY.

A few outcrops of the Platteville stage of the Trenton series appear in Tete de Mort township from St. Donatus to the Mississippi river and southward. Several small quarries have been opened but have not been operated extensively. Perhaps the largest quarry has been opened near the top of the bluff at Gordons Ferry station. A large amount of material has been taken from the bluff in the vicinity and used in the construction of wing dams along the river. The section exposed presents a massive dolomite in ledges from four to six feet in thickness. The beds are sub-crystalline and quite free from chert. A small quarry near the village of St. Donatus shows the following beds:

ST. DONATUS SECTION.

SI. DORATOS SECTION.			
		FEET.	
5.	Dolomite, grayish yellow, in layers three to eight inches in		
	thickness, which are separated by narrow partings of shale;		
	containing a number of fossils in the form of casts or molds	$5\frac{1}{2}$	
4.	Dolomite, yellowish, similar to No. 5 above, and containing		
	similar fossils	2	
3.	Dolomite, yellow, two layers, each about eight inches in thick-		
	ness, which are separated from each other and from those		
	adjacent by two-inch bands of shale	$1\frac{3}{5}$	
2.	Dolomite, rather hard, which is imperfectly separated into		
	layers respectively 2, $\frac{1}{2}$, 2, $\frac{4}{2}$ and $1\frac{1}{2}$ feet	$6\frac{1}{2}$	
1.	Dolomite, yellow, fossiliferous and somewhat vesicular, con-		
	sisting of layers 2, 3, $2\frac{1}{2}$, $\frac{1}{2}$ and 3 feet in thickness	11	

Other quarries have been operated along Tete de Mort creek. A more extensive natural section may be viewed on the northeast quarter of section 24 in the same township. This exposure shows the following succession of beds:

	FI	EET.
8.	Dolomite, weathered ledge, hard, yellowish gray, indistinctly	
	separated into layers and presenting a very rough surface	6
7.	Dolomite, hard, buff, in three layers, respectively 3, 3 and 1	
	feet in thickness, the surface showing numerous small cavities	7
6.	Dolomite in heavy layers, yellow, Receptaculites oweni abundant	
	near the middle portion	5
5.	Limestone, hard, sub-crystalline, yellow in color, showing	
	numerous cavities, fossils few and poorly preserved	4
15		

GEOLOGY OF IOWA QUARRY PRODUCTS.

	I I I I I I I I I I I I I I I I I I I	FEET.
4.	Limestone similiar in character to No. 5 above, weathering into	
	indistinct layers three to six inches in thickness	5
3.	Limestone ledge consisting of two layers, each about two feet in	17.C
	thickness, containing a number of indistinct fossil remains	4
2.	Dolomite, hard, buff colored, similar to No. 3	3 1
1.	Dolomite, hard, massive ledge, yellow, vesicular, down to level	
	of water	41

The upper layers of Galena become thinner with numerous thin shale partings and the Galena cliffs are almost invariably overlain by Maquoketa slopes.

The Maquoketa beds are supposed to be responsible for the slopes which appear at the base of the massive Silurian limestone cliffs which face the Mississippi and its immediate tributaries and also appear in Fairfield and Van Buren townships. The Maquoketa beds are predominantly argillaceous but grade upward into thin layers of indurated limestone interbedded with thin shale layers. These transition beds have been quarried locally at Bellevue and at a few other points in the northeastern portion of the county. The material breaks down rapidly when exposed to the weather and is not of a durable character. A representative section may be seen near the northeast corner of the town of Bellevue. The sequence is as follows:

BELLEVUE SECTION.

		FEET.
8.	Dolomite, hard, massive, crystalline, in heavy layers three to six feet in thickness; indistinct remains of fossils not rare. Niagara limestone	13
7.	5	10
	without chert nodules	14
6.	Limestone, argillaceous, earthy, in layers two to six inches in thickness; containing a few fossils. On weathered faces	
	thin partings of shale appear between the layers	19
5.	Stone, yellowish, argillaceous, bluish gray where not exposed to the action of the atmosphere; in layers one to three feet in thickness; weathering into narrow bands one to three inches thick. Occasional nodules of chert appear in lower	
	part	15
4.	Shale, grayish blue, indurated, calcareous, weathers into thin bits; without fossils but carrying a few chert nodules	31
3.		- 0
0.	decayed and showing numerous close lines of lamination	}

22	1771	r –
L. Y.		

2 .	Shale, bluish	gray,	somewhat	indurated,	weathering into	
	small polyg	onal and	d irregular	fragments,	without fossils	10
1.	Shale, blue, p	lastic, n	onfossilifer	ous		30

In the above section number 8 represents the basal portion of the Niagara limestone, which forms an overhanging cliff. Numbers 6 and 7 represent the transition phase of the Maquoketa, beds which have been quarried to a limited extent. The shales are a possible source of materials suitable for the manufacture of Portland cement.

WINNESHIEK COUNTY.

Good quarry stone is available at a number of horizons in the Ordovician as developed in Winneshiek county. The lowest beds eminently suitable for structural purposes occur near the base of the Oneota limestone in Highland and Pleasant townships. The lower thirty or forty feet, resting directly on the Jordan sandstone, is a light buff, evenly bedded dolomite, fairly




FIG. 12-Exposure of New Richmond sandstone in the northwest quarter of the northwest quarter of section 13, Glenwood township.

uniform in texture and obtainable in blocks of almost any dimensions up to thirty inches in thickness and easily dressed. The outcrops are practically limited to the bluffs facing Bear creek from Highlandville to the county line, and limited outcrops on sections 23, 24, 25 and 26 in Pleasant township. These beds are almost wholly undeveloped in the county on account of the absence of transportation facilities. The upper beds of the Oneota are less desirable for structural purposes on account of their more drusy character, absence of regular bedding planes and general lack of uniformity in texture, structure and composition. At the present time none of the beds belonging to the Oneota are quarried in Winneshiek county.

The Galena-Platteville limestone, as in adjoining counties, affords several well defined quarry horizons. The three divisions recognized by the Minnesota and Wisconsin geologists are very marked here. The lowest division or Platteville limestone is again divisible in three parts, "Lower Buff Beds," "Thin,




FIG. 13-Cliff of Galena limestone at Blufiton. The face of the cliff coincides with the face of one of the master joints which cut the formation.

Brittle Beds." and "Thicker Quarry Beds" in ascending order. As a whole the Platteville thickens southward and as a consequence is much thicker in Dubuque than in Winneshiek county. The Lower Buff Beds do not exceed five or six feet in the latter county, with eight inch layers, and have been developed at but few points and then in a small way. The heaviest ledges of the Lower Buff Beds occur in the valley of the Upper Iowa in the vicinity of Freeport and east. The Thin, Brittle Beds were quarried formerly to a limited extent, and while apparently in heavy beds where protected, they break down when exposed to weathering influences and are of little economic importance. The uppermost member or Thicker Quarry Bed attains a thickness of from four to eight feet and is evenly bedded. The stone is hard and compact, fine-grained, non-dolomitic limestone, and is of a bluish color. The individual layers range from six to eight inches in thickness, are remarkably uniform and can be obtained in sheets or tablets of almost any desired dimen-




FIG. 14-Exposure of the Decorah shales with overlying basal ledges of the Galena limestone, at the Dugway, Decorah.

sions. This horizon has been quarried extensively in the vicinity of Decorah and Hesper. The beds are composed chiefly of finely comminuted and firmly cemented brachiopod shells. From one of the quarries north of the river at Decorah attempts were made to produce an ornamental stone by sawing into thin slabs and polishing by machinery. The product possessed a rather pleasing appearance and was used to a limited extent for table tops and interior decoration.

A number of quarries have been opened in the Galena limestone, above the level of the Decorah shale. Many are small and were operated only temporarily to supply some immediate local need. At no point does quarrying in the Galena assume commercial importance. The upper quarry of Mr. Halloran is worked at the level of the lower Receptaculites zone, about fifty feet above the Decorah shales. The quality of the stone is not as good as that from the upper part of the Platteville. The bedding is not so regular; the texture is less uniform; much of the stone is liable to split into small chips on long exposure to the weather. There is a large quarry at Nordness which is opened in the upper beds of the Galena. The Maguoketa begins only a few feet above the exposure. The upper beds are badly checked and weathered, but below these there are some quite firm ledges varying from ten to fourteen inches in thickness, with which there is associated a ten inch band of shale. About the middle of the quarry face there is a belt of irregularly bedded concretionary limestone, three feet in thickness, altogether lacking in the homogeneity requisite for good quarry stone. Below this belt there are six feet of more regular and more homogeneous beds, with some of the individual courses fully ten inches in thickness. Another quarry at the same horizon as that at Nordness is opened on the south side of the Yellow river, in the north half of the northeast quarter of section 13. Bloomfield township, on land belonging to the estate of Mr. Melvin Green. The characteristics are the same as at Nordness except that there are several bands of shale, ranging from two or three to ten inches in thickness, interstratified with the limestone. Another quarry which includes the uppermost beds of the Galena is located on the south side of the diagonal road in the southwest quarter of section 17, Bluffton township.

WINNESHIEK COUNTY.

There are other small quarries, worked temporarily or intermittently to supply the purely local demands, near Kendallville, Plymouth Rock and Burr Oak. In the southeast quarter of section 7, Fremont township, are some small quarries opened in beds of dolomitized Galena, a phase of the formation resembling that at Dubuque. Dolomitization here is local, being restricted to an area of three or four square miles. The many other small openings in the Galena limestone are too numerous to be individually noted.




FIG. 15—Portion of retaining wall around Court House Square in Decorah showing unreliable character of Platteville limestone.

Much of the Galena limestone is very unreliable. When quarrying has been carried into the hillside beyond the zone of weathering, the ledges may appear to be thick, firm, durable, suitable for any kind of construction; but after being placed in walls and exposed to alternations of temperature and the chemical effects of air and moisture they split into thin laminæ and eventually break up into small, irregular chips. The effect is well shown in the portions of the old retaining wall still standing around the court house square at Decorah.

Quite an amount of quarrying has been done in the Maquoketa formation. The Isotelus zone is very regularly and evenly

GEOLOGY OF IOWA QUARRY PRODUCTS.

bedded, and in a few instances it is firm enough to serve for building stone. One quarry at this horizon, located in the northwest quarter of section 18, Springfield township, is noted by Calvin in connection with the general discussion of the Maquoketa beds of this county.* In some cases the strata lying between the Isotelus zone and the Clermont shale are capable of furnishing a fair grade of building material for rough walls and foundations; but the principal quarry horizon in the Maquoketa is that of the Fort Atkinson limestone. This, not infrequently, is a hard, granular, crystalline dolomite, comparable to some phases of the Galena limestone in Dubuque county. At Fort Atkinson quarries have been worked in this formation for many years, and one of these, located a few yards west of the old fort (Fig. 16), is capable of yielding blocks of any desired dimensions up to three feet in thickness. Another quarry in




FIG. 16-Quarry in the Fort Atkinson limestone, at the town of Fort Atkinson, a few rods west of the old Fort.

^{*}Iowa Geological Survey, Vol. XVI, page 101.

the same limestone, on the east side of the fort, has been operated intermittently for some time and has furnished quite an amount of fairly good material. In the southwest part of Military township there are many quarries and natural exposures in the Fort Atkinson beds. The small quarry near the center of the southwest guarter of section 33, and that near Ossian in the northwest guarter of section 15, will be found noted with some detail in the part of the report on Winneshiek county which treats of the Fort Atkinson limestone.* On the north side of the Cresco-Calmar ridge the Fort Atkinson formation comes to the surface and is guarried near the center of the southwest guarter of section 27, Springfield township, and about sixty rods south of the northwest corner of section 5, Bloomfield. At the point last named the rock is yellower, softer, less crystalline than at Fort Atkinson. The rocks of this horizon become more earthy or shaly toward the northeast, and gradually lose the qualities of a pure dolomite which distinguish them at the type localities in Fort Atkinson and Clermont.

LIME.

While no lime is now manufactured in Winneshiek county, the materials for making a high grade product are not wanting. The upper two-thirds of the Oneota is particularly well suited for this purpose. This is a hard, granular, crystalline dolomite of much the same character as the Galena limestone which is so successfully made into lime at Eagle Point, Dubuque. At Waterville in Allamakee county lime is made and shipped excensively, and the stone used is the Oneota, the same stone that is so well developed at Highlandville and Canoe, and along the river below Freeport, in Winneshiek county. The non-dolomitic Galena formation in Winneshiek would make an excellent lime if it were used soon after it is burned, but it will not keep as well as lime made from the Oneota dolomite. It is liable to deteriorate by becoming air slaked if kept in stock for even a comparatively short time, and, if in this condition it is used for mortar, it is easily crumbled and washed out of the joints. The greater part of the Niagara limestone should make a good grade

^{*}Iowa Geological Survey, Vol. XVI, pages 107, 108.

of lime. There is nothing in the Devonian that can be recommended for lime making, unless it may be the small amount of the lithographic phase in section 7 of Orleans township.

The Niagara.

mail delet.

The Niagara limestone, as developed in Iowa, comprises two stages, the Hopkinton, typically developed in Delaware and adjoining counties and formerly known as the Delaware stage, and the Gower, from Gower township in Cedar county, where this stage shows its typical development. The Hopkinton stage comprises a series of dolomites varying considerably in composition and structure. In general, they occur in heavy beds, with bedding planes obscure or wanting. At certain horizons and in certain localities, the beds are evidently laminated and even become flaggy in character. They range from hard, slightly vesicular, sub-crystalline, massive dolomites, to soft, earthy deposits. Certain horizons carry large quantities of chert. The Hopkinton attains its maximum development in Dubuque and adjoining counties. According to Professor Calvin^{*} the following members of the Hopkinton can be recognized and he assigns their thickness as follows:

		FEET.
7.	Upper quarry beds	20
6.	Cerionites beds	25
5.	Pentamerus beds	. 50
4.	Syringopora beds	65
3.	Chert beds	25
2.	Lower quarry beds	. 20
1.	Basal beds	15
	Total	220

Number 5 is often sub-crystalline and essentially a pure dolomite and is of excellent quality for lime burning. It is used extensively in Jackson county.

The Gower includes two fairly distinct sub-stages, the Le-Claire and the Anamosa.

The latter consists typically of soft, laminated, light buff to yellow dolomite in thin to medium heavy beds which are often practically parallel and nearly horizontal. Texturally the beds

^{*}Geology of Dubuque county, page 459.

are porous, often highly vesicular, and usually present a rather dull and earthy luster. The layers are divided by occasional vertical joints.

The LeClaire beds on the other hand, comprise a hard, bluish gray to a grayish yellow, sub-crystalline dolomite. The prevailing color above the ground water level is some shade of yellow or buff. Texturally, while the LeClaire is usually sub-crystalline, it is generally vesicular and presents a decidedly rough appearance on a freshly fractured surface. It is sometimes brecciated or conglomeratic. Structurally, the LeClaire occurs in mounds and presents a very uneven surface which is filled by the even beds of the Anamosa. It sometimes appears to be massive, the bedding planes being scarcely recognized; at other times the bedding planes are apparent but are highly inclined; in still others, the beds are evidently laminated and nearly horizontal. The LeClaire, when typically developed, is an essentially pure dolomite and excellently adapted for the manufacture of a superior grade of lime and is so utilized at a number of points in Iowa and Illinois; notably, Cedar Valley, Sugar Creek and Viola in Iowa, and Port Byron in Illinois; while the Anamosa beds are especially prized as a dimension stone on account of their unusual uniformity in bedding, composition, texture and state of induration. More than three-fourths of the bridge and dimension stone of the state is derived from these beds. The leading quarries are located at Cedar Valley, Stone City, LeClaire and Mt. Vernon.

BREMER COUNTY.

The Niagara limestone is known to appear at the surface at but few points in Bremer county. The most important section appears along Baskin creek in the southeast quarter of section 17, range XIII west, township 91 north. The beds which may be seen in this quarter are as follows:

		FEET.
3.	Limestone, brecciated; composed of sharp angular fragments	;
	of a drab, laminated limestone of lithographic fineness of	
	grain, in a gray matrix	1
2.	Sandstone, filled with small angular fragments of white chert,	
	in two or three layers, apparently conformable with 1	ł
1.	Dolomite, light buff, sub-crystalline, vesicular, with cavities	5
	up to eight inches in diameter; in heavy, irregular, rough-	
	faced beds up to two feet thick	13

The lower beds were quarried formerly and used in the manufacture of lime of excellent quality.

Similar, but less extensive sections occur in section 20 of the same township and in section 36 in Douglass township, three and one-half miles west of Tripoli. An analysis of the last mentioned occurrence shows its true dolomitic character, and is given below:

Silica	1.53
Iron oxide	0.48
Calcium carbonate	54.32
Magnesium carbonate	43.41
Combined water	0.26

None of the outcrops mentioned have been utilized to any extent commercially. All are located remote from towns and railways and notwithstanding their excellent quality for lime, and the fact that but little stripping is required, it is not probable that they will be important in the quarry industry for some time to come.

BUCHANAN COUNTY.

The Niagara limestone occupies a triangular area in the northeast one-third of the county. Outcrops appear along Otter creek in Hazelton township, and in Buffalo and Madison townships. The usual type exposed is the coarse, granular dolomite. Near Hazelton, in section 2 of Hazelton township, the coarse dolomite passes beneath fine-grained non-dolomitized limestone, varying in color from light drab to blue. Small openings have been made in all of the above areas but little stone has been taken out.

CEDAR COUNTY.*

Cedar ranks among the first counties of the state in the value of the yearly output of building stone, a pre-eminence due chiefly to the quarries at Cedar Valley. Formerly Lime City was an important producer, but at the present time, it contributes but little to swell the county total. Building stone of excellent quality is found widely distributed over the county, and while the small quarries which have been opened in almost every town-

^{*}Professor Norton's excellent write up on Building Stone in his report on the Geology of Cedar county has been revised and used almost in its entirety.




PLATE XXXV-Main pit of Bealer Quarry showing channelers in foreground. Cedar Valley, Cedar county, Iowa.

CEDAR COUNTY.

:37

.

No. V

.

CEDAR COUNTY.

ship do not greatly add to the large amount contributed by the Cedar Valley district, yet their value and convenience to the rural districts and neighboring towns is greater than mere statistics could show. There is hardly a section in the county where a farmer or townsman can not get a load of cheap good stone within easy hauling distance. Thus in Pioneer township there are quarries at Peet's mill and elsewhere on Clear creek; in Cedar township at Cedar Bluff and two and one-half miles north of that village; in Gower township at Cedar Valley and Plato; in Center at several quarries south of Tipton; in Rochester along Rock creek; in Iowa near Atalissa; in Sugar Creek at Lime City and a number of quarries north of that village; in Springfield southwest of Lowden; in Massilon along the Wapsipinicon, and in Dayton township near Clarence. Nearly all of the building stone quarried in the county is furnished by the Gower stage of the Silurian, the only exception being that of the Devonian quarries in Iowa township near the Muscatine county line. The good qualities of the Anamosa phase of the Gower limestone have long been recognized and have frequently been set forth in the county reports on the counties of eastern Iowa. Its even and smooth bedding, its uniform grain, its comparative softness in working with saw and chisel when fresh from the quarry, and its hardness when recementation has taken place on drying, its obduracy to all chemical agencies of rock decay, and its resistance to frost, its pleasing color and the absence of any injurious minerals which might weaken or strain the stone or impair its ease of working, all these characteristics contribute to make the Anamosa one of the best building stones of the west.

Bealer Quarries.—In value of output, and perfection and cost of machinery, these quarries are the most noteworthy in Iowa and are among the largest of the Mississippi valley. They are located some six miles southwest of Tipton on the right bank of the Cedar. The village which has sprung up about them is called Cedar Valley, and a spur connects with the Cedar Rapids-Clinton line of the Chicago, Rock Island and Pacific railroad, near Plato, about two miles northwest. The sequence of beds is as follows:

GEOLOGY OF IOWA QUARRY PRODUCTS.

BEALER'S QUARRY, CEDAR VALLEY.

	· 1	EET.
9.	Limestone, buff, magnesian, very soft, Coggan stage	14
8.	Limestone, weathering into chipstone, in layers up to six	
	inches	11
7.	Limestone, light gray, rough, massive, very vesicular	3 ·
6.	Limestone, fragmental, argillaceous	1
5.	Seam of blue agillaceous material extending for] 180 feet	
	along quarry face	0-2
4.	Limestone in thin spalls, hard, dense, "flinty"	5 1
3.	Limestone, hard, rough, buff, crystalline, highly vesicular,	
	with moulds of spire-bearing brachiopods, the spires often	
	remaining in casts	5
2.	Limestone in layers from two to eight inches, laminated	4
1.	Limestone, light buff, granular; lustre dull, homogeneous in	
	grain, slightly vesicular, destitute of silica in any form,	
	fracture even, soft when first quarried, rapidly hardening	
	on drying, bedding planes horizontal, even and compara-	
	tively distant, laminated, joints distant, master joints	
	running south-southeast. All quarried for building stone,	
	together with Nos. 2-8, Gower stage	94

The quarries were opened nearly a quarter of a century since by Mr. E. J. C. Bealer, who, as a practical bridge architect, saw the great value of the stone at this point for bridge piers and all heavy masonry. The chief quarry now in operation was opened some years ago, and no expense has been spared to equip it with modern and effective machinery. A levee costing \$20,000 has been built along the river front for protection against floods. Railway tracks in the guarries are so built that the force of gravitation is utilized to the utmost and no locomotive engines are required to make up the train of loaded cars which in busy seasons is sent out daily. The stripping of the quarry, consisting of twenty-five feet of soft silt known as loess, and less than ten feet of pebbly glacial clay, is cheaply and expeditiously handled hydraulically by means of a high duty steam pump and suitable pipes and hose. In quarrying the stone there are employed one single and three double steam channellers and several steam drills. The plant is well equipped with boilers and engines of sufficient capacity to furnish an abundance of power to operate the channellers, drills, pumps, machine shop equipment, crusher plants and numerous derricks. A large machine shop. well equipped for repairing and rebuilding the tools and machinery of the plant completes the equipment.

CEDAR COUNTY.




PLATE XXXVI-Quarry methods in vogue at the Bealer Quarry. a. Hand gadding. b. Steam drill, a common type of rock drill. c. Double channeler.

L

.

. . .

.

CEDAR COUNTY.

The output consists chiefly of bridge stone of three grades. The proprietor contracts for completed bridge piers and has a large force employed in their construction. Dressed dimension stone is cut in the yards and crushed stone, rip-rap, rubble and curb stone are included in the products of the quarry.

The quarries were opened in natural ledges fronting the river in the face of the bluffs, rising about 120 feet above the stream. These ledges have been quarried away over an area of several acres, and on the platform thus formed an extensive pit has been sunk to a depth of sixty feet below the level of water in the river, and another of like dimensions has recently been opened. The lower ninety-four feet is used for bridge and dimension stone, the stone becoming of finer grain and better quality, it is said, with increasing depth, to the present quarry floor. Above this lies a ledge of twenty-two feet thick used only for rip-rap, rubble, railway ballast, and macadam for which it is admirably adapted. It includes hard, fine-grained spalls, a four-foot layer of hard, highly vesicular, crystalline limestone, and four feet of laminated limestone in layers from two to eight inches thick. On this ledge rests a bed of about twelve feet of soft, earthy limestone, called the Coggan, wholly worthless for any industrial purpose, and constituting a part of the stripping.

The quarry stone belongs to the Gower stage of the Niagara, according to Norton. It consists of laminated, light buff, granular, even bedded dolomite which withstands chemical decay and mechanical disintegration remarkably well. Open bedding planes are so few that they are found to be practically impervious, a fact markedly at variance with similar beds in Anamosa and Stone City in Jones county. The chemical composition of the rock was found to be as follows:

BUILDING STONE QUARRY, LIME CITY.

Calcium carbonate (CaCO ₃) 55.1	3
Magnesium carbonate (MgCO ₃) 43.	0
Ferric and aluminum oxides (Fe ₂ O ₃ and Al ₂ O ₃) 1.	4
Silica (SiO ₂) 0.	6
· · · · · · · · · · · · · · · · · · ·	-

100.3

BUILDING STONE, BEALER'S QUARRY, CEDAR VALLEY.	
Calcium carbonate (CaCO ₃)	56.4
Magnesium carbonate (MgCO ₃)	42.6
Ferric and aluminum oxides $(Fe_2O_3 \text{ and } Al_2O_3) \dots \dots \dots \dots$	0.7
Silica (SiO ₂)	0.4
	100.1

The rock, however, is laminated throughout and may be split along these planes to layers one foot in thickness without difficulty, and in places to eight and nine inches. On natural outcrops adjacent, long-weathered surfaces often show close lines of lamination, but these are strongly coherent, beyond the usual in this formation, and permit the quarrying of permanently solid blocks of as great thickness as called for. The common size of the blocks raised from the lower part of the quarry is six and one-half feet long and three and one-quarter feet wide and thick, weighing each something more than four tons.

In some of the outcrops of the Anamosa phase of the Gower stage, there are found, especially toward the summit, thin layers or laminæ of a compact, drab, fine-grained limestone, called by workmen "flint" on account of its hardness, brittleness, and fracture. Such seams are a direct injury; under the weather they break into small rhombic chip-stone. Since their coefficient of expansion is different from that of the adjoining layers, they tend to form in time a horizontal cleavage of the block of which they form a part. At Bealer's quarry these seams are practically absent, and the stone free from this element of weakness as well as of all deleterious accessories, can be strongly recommended as of the highest durability.

Cedar Bluff.—Immediately above the bridge at this village, a ledge of Anamosa stone has been quarried to some extent for local supply. The face of the ledge is here some thirty-five feet. The upper seven or eight feet are weathered to thin spalls. In the middle lies a stratum of seven feet of fine-grained, light yellow limestone of pure Anamosa type. Below this the stone shows an alternation of harder and softer laminæ, the harder being of finer grain and more brittle. The best building stones are said to be taken from the bed of the river at the base of the ledge. Below the village the same formation outcrops on both sides of the river, in ledges up to fifty feet in height, showing the same granular laminated limestone, horizontally bedded in even courses, weathering in places to thin calcareous plates, but for the most part standing in undivided layers up to two feet in thickness.

McLeod's Quarry, southwest quarter of section 12, township 82 north, range I west.—On the left bank of the Wapsipinicon, less than one-half mile below Massilon, this quarry shows a face of twenty-five feet of vesicular, semicrystalline limestone, the upper fifteen feet massive or obscurely bedded, the lower ten feet in rough layers from eighteen to thirty inches thick, all buff in color, and sparingly fossiliferous. Just below the village on the right bank of the stream, the same layers form a picturesque ledge about thirty feet high.

Frink's Quarry, northwest quarter of southeast quarter of section 14, township 82 north, range II west.—The following section is here shown:

		FEET.
4.	Limestone, rough, in layers from one-half to one foot thick,	
	weathered	4
3.	Limestone, in eight inch layers	2
	Limestone, exceedingly rough, crystalline, deeply pitted with	
	rounded cavities up to five inches in diameter	2
1.	To creek level, not exposed	13

The layers here form a gentle syncline dipping 2° north at the south end and 6° south at the north end.

Burrough's Quarry, southwest quarter of section 22, township 80 north, range III west.—The Gower is here quarried on a small scale on the left bank of Rock run. For eight feet above the creek, a very fair granular building stone lies in layers from seven to eighteen inches thick, weathering superficially to spalls two to four inches thick. The dip to the southeast is perceptible. An adjacent ledge reaching a height of twenty feet above water level is composed of laminated limestone, hard, gray and crystalline. A few rods away an old pot kiln attests the possibilities of the stone as a lime maker. Here a layer identical with No. 4 of Whann's quarry is found above the limerock. Across the creek and down the stream on the same farm, about fifty feet of this hard, crystalline, laminated limestone is displayed in overhanging ledges and hillside outcrops. Toward the base the rock weathers to thin spalls, but above the laminæ are coherent and the cliff breaks down in immense blocks. About fifteen feet above the limestone a few fragments of yellow sandstone were seen in a shallow ravine, but no distinct outcrop was found. All the limestone in this section resembles the Anamosa stone in its lamination and in its horizontal or nearly horizontal bedding. Nowhere is it disturbed, tilted, or conglomeratic, as is so commonly the case with the LeClaire. And yet in their hardness, color, and crystalline texture, these beds on Rocky run are distinctly of the LeClaire type.

Wallick's Quarry, east half of section 16, township 81 north, range IV west.—Two and one-half miles north of Cedar Bluff the Anamosa phase is quarried for local uses. The rock rises to the surface in the low hills, so that no stripping, except of weathered spalls, is necessary. The rock is of the ordinary phase of the finely laminated, fine-grained, light buff building stone of the Gower. It is in thin layers, dipping 11° SE., and shows a face of twenty feet.

Hecht's Quarry, northeast quarter of northeast quarter of section 14, township 82 north, range II west.—The following section is seen at Hecht's quarry:

	F	EET.
3.	Limestone, spalls, irregularly shaped chipstone, buff, resem- bling conglomerate of harder centres with matrix of lime-	
	stone meal	4
2.	Limestone, rough, semi-crystalline, cores gray, weathering to	
	buff	1
1.	Limestone, for the most part evenly bedded, buff or gray,	
	thickness of layers from above downward in inches: 8, 18,	
	10, 15, 19, 24, 12, 18, 18. At west end a dip of 3° W.; in	
	center slightly S.; at east end a perceptible dip SW	$11\frac{5}{6}$

Cary's Quarry, southwest quarter of section 13, township 80 north, range III west.—About two and three-fourths miles southwest of Tipton, two quarries have been opened on Rock creek. Mr. M. C. Cary here quarries a face of fifteen feet in layers mostly of the thickness of flagging, but some reaching nine inches. At the west end of the quarry, the stone is hard and crystalline, of the LeClaire phase, in layers six inches thick and

CEDAR COUNTY.

upward and dipping 12° SSE. Two rods east this has passed into the Anamosa phase, but slightly harder and more crystalline than typical, dipping 3° E., the juncture being now concealed.

Twenty-five rods southwest of this section a small quarry has been opened showing a mound of hard limerock at the north end, and, the juncture again being obscured, at the south Anamosa stone, some layers being soft and granular, and others harder and more compact. The layers here run from one and two inches to nine and twelve, and dip from 30° WNW. to 38° NNW.

Whann's Quarry, northeast quarter of northwest quarter of section 14, township 80 north, range III west:

		FEET.
5.	Limestone, light buff, hard, fine-grained, luster earthy, re- sembles Bertram beds of Linn county	
4.	Limestone, buff, softer, with numerous branching vertical	
	tubes one to two mm. in diameter	1
3.	Limestone, hard, gray, crystalline	15
2.	Limestone, buff, more or less vesicular, in layers from 8 to	
	30 inches thick, with bands of harder crystalline gray rock.	5
1.	Limestone in layers as above, buff, granular, laminated	63

The dip here is a gentle one to the southwest. A few rods up stream the ledge is seen to form a low syncline.

LIME.

Rock of the highest excellence for the manufacture of lime is as broadly distributed over the county as is good building stone. This is due to the many areas where the Gower limestone is exposed by erosion, and to its rapid alternation at the same horizon between its two lithological phases. At no great distance from the quarries of the granular, evenly bedded Anamosa stone, there will be found outcrops of the crystalline, massive or obliquely bedded dolomite, which takes its name from LeClaire, the town in Scott county where its typical features were seen and described by Hall nearly fifty years ago. Thus at Lime City and at Cedar Valley, lime and building stone quarries are in close proximity. It is to these two places that the manufacture of lime is at present restricted. This is not due to any special advantage in the quality of their limerock over that of other localities in the county too numerous for mention, but to the facility with which the rock can be handled and the product placed on the market. In almost all portions of the county the explorer of outcrops of the country rock finds the white heaps of half burned lime and the ruined walls left to show the place of pot kilns. Owing to the increasing scarcity of wood and introduction of the clay limes from Missouri and the reduced price of Portland cement, the lime industry has become almost extinct.

The upper beds of the Silurian furnish a limerock of the highest degree of excellence. It is from them that some of the largest kilns in Ohio, Wisconsin and Illinois, as well as Iowa, draw their supply. The lime burned in Cedar county is identical with that of the well known kilns at Racine and Port Byron. Its pre-eminence depends upon its chemical and physical qualities. It is notably free from silica in all its forms and from argillaceous or ferruginous impurities. The large per cent of carbonate of magnesia present makes it a cool lime, slow to slack, slow to set. The hardness and durability of mortars made from this lime approach those of cement. Buildings are seen in which it was employed, where, after thirty-five years of weathering, the joints seem as fresh as when struck. Wholly minor advantages are the brittleness of the rock, which aids in its breaking to suitable dimensions for the kiln, and its vesicularity, which gives more ready access to heat in burning and to water in slaking.

The purity of the Gower dolomite is demonstrated in the following analysis made in the chemical laboratory of Cornell College under the supervision of Dr. Nicholas Knight:

Ledge on Rock Creek, southeast quarter of the southwest quarter of section 23, township 80 north, range III west:

Calcium carbonate (CaCO ₃)	55.76
Magnesium carbonate (MgCO ₃)	43.85
Ferric oxide and aluminum oxide (Fe ₂ O ₃ and Al ₂ O ₃)	0.26
Silica (SiO ₂)	0.12

The total impurities of this specimen of the dolomite used in lime making throughout the county are but little more than onethird of one per cent.

Lime City.—The quarries of this plant are situated on the right bank of Sugar creek, five miles northwest of Wilton, a spur of the Chicago, Rock Island and Pacific connecting them with

248

s




PLATE XXXVII—Horizontal Coggan beds overlying the oblique-bedded LeClaire phase of the Gower limestone at Lime City. The lower beds are a ċ remarkably pure dolomite and were formerly used in the manufacture of lime.

• •

CLAYTON COUNTY.

the main line at that junction. The rock is of the usual LeClaire facies. The following section may be taken as a fair average:

F	EET.
Limestone, light buff, non-laminated, soft, earthy, with a	
strong odor of petroleum when struck with the hammer; in	
layers from six to twelve inches in thickness, cherty, nod-	
ules up to a foot in diameter	18
Limestone, dolomitic, sub-crystalline, hard, massive; beds	
highly inclined; readily separated from beds which are hori-	
zontal	25
	Limestone, light buff, non-laminated, soft, earthy, with a strong odor of petroleum when struck with the hammer; in layers from six to twelve inches in thickness, cherty, nod- ules up to a foot in diameter Limestone, dolomitie, sub-crystalline, hard, massive; beds highly inclined; readily separated from beds which are hori-

Dynamite was used in blasting and the stone was sent to the kilns by a tram running on a trestle. Four patent draw kilns were used and the lime could be loaded from the sheds directly on the cars. Some years since petroleum was used as fuel in one of the kilns, but later only wood was employed for calcination. The region about Sugar creek is forested, and wood was obtained at moderate expense. The output found ready market along the lines of the Chicago, Rock Island and Pacific Railway in Iowa and the states west. The amount of stripping is very slight. The beds of the Coggan, which overlie the limerock, are shipped for riprap and ballast, being wholly unavailable for lime or building stone. No lime has been produced here for some years and the plant is dismantled.

Cedar Valley.—The lime plant at Cedar Valley consists of three patent draw-kilns, each with a capacity of 120 barrels, and the usual storage and cooper sheds. Of the quarry face of sixty feet, scarcely any is unavailable for lime, and the expense of stripping is inconsiderable. The rock is economically handled, and the lime is loaded on the cars of the Chicago, Rock Island and Pacific Railway. It has found a wide market over Iowa and the adjacent states to the west. Wood is employed as fuel and is brought in from the heavily wooded hills of the Kansan upland on both sides of the river.

CLAYTON COUNTY.

The Niagara limestone covers an extensive area in the southern portion of the county, an irregular area on the divide between the Volga and Turkey rivers and small outliers in Grand Meadow and Marion townships. A large number of outcrops are available along the numerous stream ways. Quarries have been opened near Gunder and Strawberry Point. An extensive quarry is opened just across the line in Fayette county. The beds developed are similar to those available in Clayton county. The Niagara beds are somewhat variable but consist generally of a buff, heavy bedded dolomite, the ledges varying from two to four or more feet in thickness. The Wilkes Williams quarry which is described later under the discussion of Fayette county may be accepted as representative for the northern outliers in Clayton county. In section 15, Cass township, about one mile north of Strawberry Point, the following quarry section may be observed:

 Dolomite, coarse-textured, buff, containing chert nodules, in ledges eighteen inches to three or four feet thick..... 8-10

FEET.

Similar sections have been developed at other points in the neighborhood. The beds are some sixty to seventy feet above the base of the Niagara. They are almost white, fine-grained and rather soft when first quarried and attain a thickness of twenty to twenty-five feet.

LIME.

Clayton county has a wealth of raw material suitable for the manufacture of good lime. Kilns have been operated at various points in the county and materials from several horizons were used. At the present time only two kilns are operated, both being located at Guttenberg and both utilize the transition beds of the Galena-Platteville. A better grade of lime could be made from the fully dolomitized beds of the Oneota, Galena or Niagara. Only sufficient lime is produced to supply the local demand.

CLINTON COUNTY.

With the exception of a small area close to the Mississippi in Elk River and Spring Valley townships, which is underlain by

the Maquoketa shales, the country rock of Clinton county belongs to the Niagara stage of the Silurian. There are said to be exposures of Niagara limestone in every township in the county, save one, Berlin township.

It is quarried particularly in the vicinity of Clinton, where considerable thicknesses of the limestone are exposed in the bluffs bordering the valley of the Mississippi. There are also many small openings from which stone is removed, that are scattered so universally over the county that it is scarcely possible to segregate them into districts. Next to the Clinton quarries, in the depth of strata exposed as well as in commercial importance, come, no doubt, the group of small quarries in the south tier of townships near the Wapsipinicon and in the neighborhood of Wheatland, Calamus, and Dewitt.

The Niagara consists typically of beds of dolomitic limestone and dolomite, varying in nature from fine-grained, yellow, thinly laminated and porous layers, to heavy beds as great as six feet in depth, of brown to bluish gray compact stone. Chert in bands and nodules occurs very commonly throughout the Niagara strata. As mentioned, the stone has been quarried at a number of localities in different parts of the county. The following characteristic sections will afford an idea of the quality of the rock, the succession of the beds and the extent and possibilities of the building stone industry. They are taken in the principal quarry districts.

Clinton quarries.—The Clinton City quarry is located at Fourth Avenue and Bluff Road. The usable strata here consist of an upper four to five feet of soft, thin-bedded stone which grades into a somewhat firmer gray to bluish rock below. All of the beds are porous and often cavernous on a small scale. There are six to eight feet of weathered dolomitic residue and a varying depth of loess overlying the quarry. The lower beds are being used in city street work.

The Thomas Purcell quarry is located at Eighth Avenue and Sixth Street. A face of fifteen feet is open, running nearly a block parallel to Eighth Avenue and consisting of strata similar to those described above. Below the upper five feet the beds are heavy; in some instances individual ledges are three feet thick. The bottom stratum contains nodules of white chert. Further quarrying here is limited by the city improvements.

The Union Park quarry belonging to the Turner Society and worked by Henry Jessen is situated at the intersection of Union Street and Bluff Road. A maximum of thirty feet of the Niagara is exposed, covered by three to four feet of drift and ten to twenty feet of loess. The upper portions of the dolomitic beds are fissured and weathered in places to a residuum or "geest." The top beds are also soft and of an ocherous yellow color. The bottom ledges are denser, of a gray color and run one to three feet in thickness. Only the latter are solid enough for foundation or other important masonry work. The quarry is worked constantly, hand methods only being practiced. The heavy and increasing amount of stripping necessary to obtain these lower strata is a great handicap to extensive development.

The quarry of Thomas Carey on Fourth Street, near Lamb's, is the most extensive opening in Clinton. There is less of the worthless disintegrated material here above the solid ledges. Thirty-five to forty feet of usable stone have been opened up and a large amount taken out. The individual beds vary in thickness from a few inches to three feet and products of any desired dimensions are obtainable. Fifteen to twenty feet of loess are removed to reach the quarry beds. The output consists of foundation material and some dimension stone from the deepest beds, while the upper strata are crushed for road and concrete work. The quarry is equipped with a portable jaw crusher made by the Western Wheeled Scraper Company.

The dolomitic beds are exposed at other points near Clinton, especially to the north in the vicinity of Lyons and in many places in the hills to the west along small tributaries. At all points the surface layers are usually badly honeycombed by weathering and solution, and often nothing remains but a yellowish crumbling dolomitic sand or dolomitic elay residumu. It is therefore necessary to remove in most cases great quantities of the disintegrated portions to reach the deeper solid and more durable ledges. These surface materials are serviceable in the shape of crushed stone, although they are not of the best quality, even for this purpose.




PLATE XXXVIII—Thomas Carey quarry section showing the general character of the Niagara beds of the region. The chert beds are rather prominent in the middle section. Clinton, Clinton county, Iowa.

. . . .

CLINTON COUNTY.

The accompanying section is given as showing the general character of the lower Niagara beds to which the Clinton quarry rock belongs:*

		FEET.
6.	Drift	. 5
5.	Geest	. 3
4.	Porous and yellow, dolomitic limestone, irregularly bedded full of small crevices lined with calcareous incrustations. This is known as (tabell real)? among the supersumers	
0	This is known as "shell rock" among the quarrymen	
3.	Finely granular, yellow, dolomitic limestone with numerous small cavities, often lined with a coating of crystalline cal- cite. Bands of chert occur at intervals of from two to four feet. Seven of these were each about five inches in thick-	- r
	ness	. 30
2.	Buff-brown, dolomitic limestone of fine-grained texture, with many bands of chert, also scattered nodules of chert. The chert is most abundant below. Some of the chert bands have a thickness of one foot. These thicker bands occur above and the thinner lie below. Thirteen bands in al were counted. The lowermost, of which some were no more	e s r l
	than an inch in thickness, lie close together	
1.	Blue shale (Maquoketa)	. 15

In Orange township, the principal exposures are on Barber creek. On the land of A. A. Barber, in the southeast quarter of section 29, the following beds are in view in an old quarry:

		FEET.
4.	Soil	. 1
3.	Shattered and disturbed, yellow, thin bedded, limestone	9
2.	Very thinly laminated, yellow limestone, separating very	7
	readily along bedding planes into thin slabs of even a	ı
	fraction of an inch in thickness	11
1.	The above rests on a floor which dips steeply to the north and	I
	consists of heavy, firmer ledges of weathered, porous lime-	-
	stone, some few feet of which have been worked.	

The top, No. 3, "slate," is being used as macadam and appears to give good service in this capacity on country roads.

Mrs. A. Smith has a small quarry south of Barber creek in the southwest quarter of the southeast quarter of section 29. Eight to ten feet of porous yellow limestone are exposed in beds from six inches to less than one inch in thickness. There is little drift or soil covering. The same stone crops out in the hills along both sides of Barber creek, southeastward, through sections 29 and 30. The strata are seldom horizontal but no uni-

^{*}Geology Clinton county, Iowa Geological Survey, Vol. XV, page 401.

form direction of dip was made out. In some instances the lack of horizontality is likely due to creep, but in general it seems to be the result of disturbances on a broader scale, which are indicated also by the shattering of the beds themselves.

Near the southwest corner of the northeast quarter of section 9, near Buena Vista, Olive township, F. C. Huehl has worked a quarry on the land of S. B. Walker. The beds are similar to those on Barber creek south of Grand Mound. They are less weathered and harder, more durable stone is obtained relatively near the surface and without much stripping.

In the vicinity of Big Rock post office in Spring Rock township the porous yellow dolomite is exposed in the cliffs along Rock run, and at numerous places to the south of the river in Scott county.

In Sharon township, stone has been quarried on the farm of Henry Kiel, one-half mile east of Lost Nation. The beds here are porous, uneven and cherty.

The quarry section given below is exposed one-fourth of a mile east of the center of section 15, Sharon township:*

		CEEI.
10.	Drift	5
9.	Geest	4
8.	Fine-grained and laminated rock, breaking along the horizontal seams into slabs from one to three inches in	4
	thickness	4
7.	····· · · · · · · · · · · · · · · · ·	
	dolomitic rock, without well marked lamination	3
6.	Fine-grained dolomitic limestone, in places with very distinct crystalline texture, and weathering into slabs	
	about four inches in thickness	3
5.	Yellow rock with occasional pockets set with crystals of	
	calcite	4
4.	A single layer of fine-grained, dolomitic rock	3
3.	Brownish, dolomitic limestone of compact texture, breaking much in quarrying, and having occasional crystals of	
	calcite	3
2.	Laminated, fine-grained and compact, dolomitic limestone, breaking into layers one inch in thickness, occasionally	
	bearing chert	1
1.	Solid and compact ledge of gray, dolomitic limestone, with some empty crevices lined with a thin coating of crystals	1
	of calcite	2
	or emerced and the second s	-

*J. A. Udden, Iowa Geological Survey, Vol. XV, page 400.




PLATE XXXIX-Old Randall quarry near Big Rock, Clinton county, Iowa, showing heavy Niagara beds.

• and Part

.

DELAWARE COUNTY.

The Niagara limestone forms the country rock over nearly the entire county and furnishes an unlimited quantity of stone suitable for structural purposes, crushed stone and lime. Numerous outcrops appear along the principal rivers and most of their tributaries and these have been developed to meet the merely local demand. Quarries have been opened at a large number of points, especially in the northeastern half of the county. According to Calvin there are two horizons at which evenly bedded, easily quarried stone occurs, and the quality of the stone at both horizons is such as to place it among the best in Iowa. The lower stone horizon begins about thirty feet above the base of the Niagara limestone and has a thickness of more than thirty feet. The other horizon occurs near the top of the Delaware stage, above the Pentamerus beds, and has about the same thickness as the lower quarry-stone horizon.

The principal quarries of the lower horizon are located in Elk township. There are at least four in section 16, one in section 23, and two or three occur in section 2. All are worked more or less constantly during the summer season.

The Wilcox quarry is located on the southwest quarter of section 16, and is typical of all the others at this geological level. It presents a vertical face of about thirty feet. The beds range from three or four, to thirty-six inches in thickness. The heavier layers are toward the top of the exposure, and some of these contain numerous cherty concretions. Near the base of the quarry the stone lies in thinner layers and is free from chert. The quarry is capable of yielding good material for cut dimension stone, all kinds of ashlar work, rubble and heavy dimension stone for bridge piers. A great number of joints trending southwest-northeast cut vertically through the strata. The best material for cut stone lies about the middle of the quarry section. Here the beds are free from chert, and the surfaces of the individual layers are comparatively parallel planes. Near the base of the quarry the layers present uneven surfaces, the irregularities resembling the effects of wave action.

The Wilcox quarry is situated on the north side of a triangular ridge separating two converging valleys. Around the point of

the hill, and almost opposite the exposure operated by Wilcox, another opening has been made in layers corresponding to those in the upper part of the Wilcox quarry. The stone is weathered at the top, and is overlain by dark brown residual clay, residual chert and a thin layer of loess. There are no signs of drift. If the Kansan drift was ever laid down in this locality it was entirely removed by erosion before the deposition of the loess. All the other quarries opened at this horizon show essentially the same details as those described.

Regularly bedded limestone, apparently the same as the beds worked, continue below the base of the Wilcox quarry for at least fifteen feet, and hence there is a total thickness of forty-five feet of beds that might be quarried. Between the quarry stone and the horizontally laminated beds at the base of the Niagara there is a rather gradual transition through strata intermediate in character. No fossils were noted either in the basal beds or in the quarry stone.

There are quarries at the same horizon in Bremen township. One of these is located south of the center of section 13, and there are two or three in section 26. A quarry in the northern part of section 26, furnishes good stone for rough masonry. The rock is granular, vesicular, much pitted by weathering where exposed, rather evenly-bedded; beds are horizontal and vary from a few inches to more than a foot in thickness. The pitted condition due to weathering is peculiar and distinguishes the rock of this locality from the equivalent beds on Elk creek. The quality is inferior when compared with stone from the Elk creek quarries. Another quarry in which the stone shows similar peculiarities of weathering occurs a short distance southwest of the center of section 26, Bremen township.

Beds of this lower quarry stone horizon, resembling those on Elk creek, are exposed at many points along the Little Turkey river and its branches in the northeastern part of Colony township.

The best exposures of the upper quarry horizon are seen in Union township, a few miles southwest of Hopkinton. The Merriam quarry, in the southeast quarter of section 23, has been worked longer than any of the rest, and may serve as a general illustration. The section is about as follows:

DELAWARE COUNTY.

MERRIAM SECTION.

	· I	EET.
11.	Layers of limestone alternating with layers of chert each	01
	about three inches thick	$2\frac{1}{3}$
10.	Single layer, with embedded concretions of chert	2
9.	Three to six inch layers of limestone, alternating with two to	
	three inch layers of broken chert	5
8.	Fair rock with little chert	11
7.	Even-grained rock, cleavable	5
6.	Good quarry stone in several layers	3
5.	Compact layer with large, flat Pentamerus	2
4.	Lowest layer worked	<u>5</u>
3.	Vesicular ledges below base of quarry	3
2.	Cherty layers	4
1.	Cherty and vesicular layers down to talus	18

The Merriam quarry has from fifteen to twenty feet of excellent quarry stone. There are two or three other quarries worked at the same horizon in the same quarter section.

The Loop quarry is situated in the northwest quarter of section 25, township 87 north, range IV west, about one mile southeast of the Merriam quarry. This quarry has been worked for a number of years, and it is capable of furnishing a large amount of valuable building stone. The stone is fine-grained, homogeneous, easily worked and of good color. As the quarry is carried farther back into the hill, the aggregate thickness of the available stone will increase to twenty-five or thirty feet. The beds now exposed furnish excellent material for rubble, range courses and dimension stone up to ten inches in thickness.

Quarry stone belonging to the Merriam quarry horizon crops out at a number of points along a small ravine in the east half of section 17, South Fork township. The bedding seems to be thinner here than on the west side of the Maquoketa in Union township. Some of the beds, however, are ten inches in thickness; and quarries worked on the northeast quarter of section 17, and on the southeast quarter of the same section, have furnished a large amount of good building stone for local use. Another small opening at this same horizon was noted in section 14 of South Fork township.

There are several quarries in the upper building stone beds in Milo township. The largest are located in the eastern part of section 9, near the north end of the highlands, called in Calvin's report on Delaware county the Delhi plateau. The land on which the quarrying is done is nearly 200 feet higher than the Maquoketa river at the nearest point. The rock is here less magnesian than at other exposures in the county. A large proportion of it is bluish in color, and there are many large pockets of calcite. The bedding is quite regular, but the quality of the stone is not equal to that at the Merriam and Loop quarries farther south. A much better quality of stone is furnished by the Matthews quarry located near the center of section 4. The Matthews quarry has beds ranging from two inches up to two feet in thickness. The stone has a good color, rather fine texture, and may be used for the better grades of structural work.

In Delhi township the upper quarry stone is worked to some extent at Beal's quarry, in the town of Delhi. It is exposed and might be easily quarried, in the bluff south of Fleming's mills, in section 29, and there are a number of other exposures, though at rather inaccessible points, along the bluffs of the Maquoketa, in sections 29, 30, 33, 34 and 35. A small quarry capable of affording very excellent stone is opened on the northeast quarter of section 23.

The Pentamerus beds are usually massive and break on quarrying into shapeless pieces, but at a few points in the county they



Fig. 17-Regularly bedded Pentamerus-bearing limestone in section 31, Bremen township one mile east of Earlville, Delaware county, Iowa.

DELAWARE COUNTY.

lie in comparatively thin, even layers that may be quarried without difficulty, and yield stone suitable for a number of purposes. The position of the Pentamerus beds is between the two quarry stone horizons already described. A small quarry is worked in the Pentamerus horizon in the northwest quarter of section 3, Colony township. In the same township there is another quarry at this horizon near the center of section 27, and still another is worked in the southwest quarter of section 35. The last mentioned has been operated more extensively than the other two. The quarry face is about eight feet in height. The beds are somewhat shattered near the top. Chert is abundant as partings between the layers or as concretions embedded in them. The limestone is overlain by a very reddish brown, pebbly Kansan drift.

Some of the most important quarries worked in the Pentamerus beds are located in the southwest quarter of the northwest quarter of section 31, Bremen township. In one of these quarries there is an exposed section, thirteen feet in thickness, which shows:

FEET.

2.	Coarse vesicular stone in heavy ledges, ledges varying from	
	eight to thirty inches in thickness	8
1.	Evenly-bedded stone in layers two to six inches in thickness.	
	Some of the layers contain Pentamerus oblongus with shells	
	partly preserved. Stone is soft earthy dolomite, with some	
	chert	5

The massive beds of No. 2 contain Lyellia, Favosites and other corals. These thick ledges are undermined in taking out the thinner layers of No. 1, and great blocks left without support fall down on the floor of the quarry.

Some stone is obtained from this horizon near Sand Spring in South Fork township. Pentamerus limestone is used for foundations and bridge piers at Forestville in Richland township. Near the northwest corner of section 2, Milo township, there is a small quarry that with rather coarse, thin-bedded limestone, furnishes an unusual amount of chert.

LIME.

With an abundance of stone of first-class grade for lime burning, it is a little surprising to find that no lime is produced in Delaware county. There are no kilns that are operated continuously or that attempt to do more than supply some temporary local demand. There are scores of localities where the Pentamerus and coral-bearing beds, lving between the two quarry stone horizons, are massive, crystalline and free from chert. In such case, if properly managed, they will produce a superior quality of lime. Remains of abandoned limekilns are found in almost every neighborhood where the Niagara limestone outcrops, but no kilns are in operation at the present time. There are half a dozen or more of these old kilns in the neighborhood of Hopkinton. No better lime was ever made anywhere than that which these kilns produced when they were operated. The raw material is abundant and easily obtained. What is lacking is capital, organization and efficient management. Dubuque lime, and other limes not one whit better than the home product, but made on a large scale by improved methods, are able to supplant the home product when made by the primitive appliances adopted by the pioneer settlers of the county.

DUBUQUE COUNTY.

The Niagara limestone covers the western portion of the county and has been quarried at several points. Two well defined quarry horizons have been developed, one near the base of the series between the fifteen feet of basal beds and the chert beds, and the other at the top of the Niagara series as they occur in Dubuque county. Each horizon comprises about twenty feet of good quarry stone, the lower beds being typically shown in the quarries about Farley, while the most important quarries in the upper beds have been opened near Cascade. The basal beds and beds between the lower and upper quarry beds, while suitable for rubble and crushed stone purposes, are not quarried extensively at any place in the county.

Typical sections of the lower beds may be seen in the quarry of Peter Milesi, east of Farley, and in the Arquitt quarry north of the same town. The Milesi quarry, located in the southwest quarter of section 8, Taylor township, on the Illinois Central railway, shows the following beds and layers:

DUBUQUE COUNTY.

MILESI SECTION.

		INCHES.
8.	Coarse-grained bridge stone	. 21
7.	Stone of medium grade	. 28
6.	Ledge of fine-grained stone, with some chert	. 24
5.	Stone similiar to number 6	. 14
4.	Fine-grained stone of good quality	. 4
3.	Stone of same quality as number 4	. 17
2.	Stone similar to 3 and 4	. 9
1.	Stone like 2, 3 and 4	. 26

The North Farley quarry, located on the Chicago Great Western railway, shows practically the same series but with slightly different thicknesses and other unimportant differences. The sequence is as follows:




FIG. 18—Arquitt Bros. quarry, somewhat obscured by an excessive amount of talus. North Farley, Dubuque county, Iowa.

GEOLOGY OF IOWA QUARRY PRODUCTS.

NORTH FARLEY QUARRY.

		INCHES.
9.	Thick course used for cellar rock and rip-rap	. 36
8.	Heavy course used for bridge rock	. 24
7.	Bridge rock	. 24
6.	Bridge rock	. 16
5.	Cherty layer, furnishes some good material	18
4.	Coarse, cherty in places, but sometimes furnishes very good	1
	stone	. 14
3.	Coarse with some chert, used for cellar walls	12
2 .	Stone of excellent quality, easily sawed to requisite	e
	dimensions	. 16
1.	Bottom ledge of good quality, caps along certain planes.	,
	easily sawed	. 26
	-	

The beds quarried at each place are dolomitic limestones, light yellow to buff, fine-grained and finely laminated. The courses are separated by shaly partings and are soft and very easily worked. In the Arquitt quarry the stone is sawed and dressed by machinery and very closely resembles the Cedar Valley and Stone City stone. The lower quarry beds appear and are quarried farther east; small quarries have been opened on section 2, Taylor township, and section 36, Iowa township. At the former the Niagara-Maquoketa contact may be seen and the beds exposed are as follows:

FEET.

5.	Chert beds consisting of coarse-grained dolomite in very un-	
	even, thin layers, interbedded with a large amount of chert	4
4.	Lower quarry stone in courses varying from eight inches to	
	two feet in thickness; stone light gray to cream color, rather	
	fine-grained, the upper layers carrying more or less of chert	14
3.	Basal beds in heavy layers which are, however, capable of	
	being split along lamination planes into relatively thin	
	divisions	12
2.	Transition beds of Maquoketa	13
1.	Plastic shale of the Upper Maquoketa; not measured.	

The Iowa township quarry shows beds higher in the series and less good quarry rock than the Taylor township section.

About 165 feet of almost worthless material intervene between the lower quarry beds and the upper quarry beds. The rock which constitutes these upper beds is in even layers varying from three to ten inches in thickness, fine-grained, cream to light buff in color and affords an excellent quality of material for the less massive grades of building stone. The stone was used in

FAYETTE COUNTY.

building Saint Martin's church at Cascade. Numerous outcrops of the upper beds appear in White Water and Cascade townships. The beds intermediate between the upper and lower quarry beds are well shown in the cliffs near the southwest corner of section 32, White Water township. The sequence is as follows:

		FEET.
11.	Light-colored, fine-grained rock resembling the upper quarry beds	2
10.	Dolomite, soft, yellow, easily decomposed, Cerionites beds	4
9.	Dolomite, moderately hard, yellow	5
8.	Dolomite, soft, fine-grained, gray, Cerionites beds	15
7.	Dolomite, coarse, massive, standing in vertical cliffs; Penta-	
	merus oblongus horizon	45
6.	Dolomite, hard, very compact, with many casts of Penta-	
	merus, and some chert	5
5.	Soft, rapidly weathering, light gray beds, with Pentamerus	
	oblongus and non-silicified corals	2
4.	sector se	
	the same corals found in number 3	7
3.	Hard, dark gray beds, with many colonies of Favosites	
	hisingeri, Halysites catenulatus, Syringopora tenella, and	
	Heliolites interstinctus; all the corals are silicified; a good	
	lime-burning rock	8
2.	Dolomite, coarse, granular, light buff, weathering irregularly	
	and showing definite bedding planes; silicified corals, as	
	in number 3	20
1.	Slope to level of water in stream, rock not exposed	20

The intermediate beds have been quarried in this vicinity and also near Dyersville and other points in the county.

FAYETTE COUNTY.

The Hopkinton stage of the Niagara occupies a very irregular area over the north, east and south portions of the county. The larger streams of the area have cut entirely through the heavy beds of limestone and expose the Maquoketa shales, the undercutting of the softer beds tending to produce and maintain escarpments facing the streams. Numerous outcrops appear upon the entire area and quarrying on a small scale has been done at a number of points. The most important quarry in the county is located on the northeast quarter of section 24, Clermont township, and is owned and operated by Wilkes Williams. The beds exposed are as follows:

GEOLOGY OF IOWA QUARRY PRODUCTS.

WILLIAMS QUARRY SECTION.

		FEET.
8.	Clay, reddish, largely residual, but containing occasional pebbles and small bowlders of greenstone and granite	3
7.	Dolomite, much decayed, yellow, containing very abundant	
	nodules of chert; long exposed surfaces present numerous	
	cavities from which chert masses have weathered; lami-	
	nation planes irregular and imperfectly developed, indicated	
	by bands of chert	14
6.	Dolomite, coarse-grained, yellow, containing a large amount	
	of chert in the upper part	2
5.	Dolomite, heavy ledge, yellow in color and rather coarsely	
	granular in texture, without chert	$3\frac{1}{2}$
4.	Dolomite, coarse-grained, yellow in color, containing no	
	chert	1
3.	Dolomite, regular layer, rather fine-grained, without chert	15
2.	Dolomite, yellow, resembling No. I in texture, two and	
	one-half feet in thickness at the south end of the quarry, in-	
	creasing to four feet in thickness at the north	4
1.	Dolomite, heavy ledge, homogeneous, fine-grained with no	
	tendency to split along planes of lamination, and containing	
	no fossils or chert nodules; increasing in thickness toward	
	the north	4

The quarry is located near the Clayton-Fayette county line, and the beds which are being developed belong to an outlier of Niagara separated from the main body. Several other outliers similar in character appear in the immediate neighborhood. About twelve to fourteen feet of stone is utilized for various structural purposes and gives excellent satisfaction. Lack of transportation facilities greatly limits the capacity of the quarries, as the stone must be hauled to Clermont or Postville for shipment. Over the northern portion of the county the Hopkinton beds are remarkably pure. Near Auburn the beds are prevailingly a gray limestone, in layers two to six feet in thickness, somewhat vesicular and lamination planes not evident. The stone is very hard and brittle, breaking with a conchoidal to uneven fracture and in one direction about as readily as in another. Samples were collected and analyzed with the following results:

FAYETTE COUNTY.

	1	2	3	4	5	6
	49,60	0.68	11.95	33.82	7.55	18.3
Alumina Iron oxide		0.50	2.80	$\{ \begin{array}{c} 7.83 \\ 1.92 \end{array} \}$	3.43	3.6
Lime carbonate		98.52	84.80		78.69	73.4
Magnesium carbonate			0.45		2.40	3.1
Magnesia Soda	0.20 0.35	17				••••
Potash Moisture	0.90	12	· · · · · · · · ·	4.25	• • • • • • • • • • •	0.0
Loss on ignition Sulphur trioxide	13.56			$15.60 \\ 1.62$	$6.90 \\ 0.84$	1.5

L. G. Michael, analyst.

- 1. Maquoketa shale, Auburn Mills. Average samples.
- 2. Niagara limestones, Auburn Mills. Average samples.
- 3. Argillaceous limestone, near Clermont.
- 4. Shale near Clermont.
- 5. Natural cement rock near Clermont.
- 6. Shaly limestone near base of Maquoketa at Elgin.

Auburn Mills is an inland town and while both shale and limestone are exposed in unlimited quantities they are not available commercially at the present time.

Over the southern portion of the county the Niagara limestone is a rather coarse-grained, yellowish brown dolomite, and belongs much higher in the series than the beds exposed in the Williams quarry. In places it becomes arenaceous and usually carries large numbers of chert nodules. In the vicinity of West Union the material is often fine-grained, very hard, light gray limestone, containing a large amount of chert concretions. Near the northeast corner of section 22 in Union township, the following succession of beds is exposed:

WILLIAMS AND DAVIS QUARRY SECTION.

8.	Limestone, impure, yellowish gray in color, and fine-grained;	
	no chert	11
7.	Limestone, gray colored, very hard, in places showing a tend-	
	ency to separate into layers eight, three, two, four and eight	
	inches in thickness respectively; without fossils, and con-	
	taining no chert	2
٨.	Limestone, much shattered, gray, containing a very large	
	amount of chert in the form of nodules and irregular masses	$1\frac{1}{2}$
	6	

FEET.

GEOLOGY OF IOWA QUARRY PRODUCTS.

		FEET.
5.	Limestone, dense, fine-grained, gray in color, without fossils, almost free from chert in the middle portion	1
4.	Limestone, gray, consisting of layers two to four inches in thickness, which are separated from one another by bands	
	of chert	4
3.	Limestone, fine-grained, gray, in two layers one and one-third feet and one foot in thickness; containing much chert and separated by a chert seam	$2\frac{1}{2}$
2.	Limestone, massive, containing a very large amount of chert in the form of bands and imbedded nodules	43 1
1.	Limestone, gray, cherty, in layers three to six inches in thickness	

Number 1 in the above section is believed to be the equivalent of the upper portion of number 7 in the Williams quarry. The beds here are not dolomitized save for a few feet near the top.

Small quarries have been opened at other points in Fairfield and Auburn townships to supply the local demand. Good natural outcrops are available at many other places.




FIG. 19-Wilkes Williams quarry showing the rough, heavy bedded facies of the Niagara, section 22, Union township, Fayette county, Iowa.

JACKSON COUNTY.

JACKSON COUNTY.

The Niagara limestone immediately underlies the drift over more than five-sixths of the surface of the county and supplies the chief rock quarried, for both lime and structural purposes. All of the beds developed, with the exception of a small area in Brandon township, belong to the Hopkinton stage. They consist, for the most part, of very heavy layers of sub-crystalline dolomite ranging from two to eight feet in thickness and imperfectly stratified. The basal beds form an almost continuous outcrop along the Mississippi and appear in Van Buren and Fairfield townships. Good sections appear at numerous points along the principal streamways in the interior of the county. From this wealth of outcrops only a few quarry sections are given, however, sufficient to give the general features of the beds and indicate their availability. The Hopkinton is represented by a basal vellow dolomite, which is non-fossiliferous and free from chert. It ranges from four or five to ten or twelve feet in thickness. These layers are overlain by the chert beds, which consist of an earthy yellow dolomite, thinly bedded and interstratified with bands of chert, and attain a thickness of from eighteen to twenty feet. The chert beds are followed by the massive, granular dolomite which constitutes the main portion of the Hopkinton. It attains a thickness of from fifty to eighty feet and is used extensively in the manufacture of lime. The following sections are fairly representative. A quarry located near the northeast corner of the southwest guarter of section 20, Iowa township, shows the following succession of layers:

		FÉÉT.
7.	Dolomite, decayed, earthy, yellow, containing much chert; the	
	bedding planes destroyed by the breaking down of the rocks	
	on weathering	10
6.	Dolomite, yellow, very cherty, weathering into layers about	
	one inch in thickness	3
5.	Dolomite, very cherty	$2\frac{1}{2}$
4.	Dolomite, earthy, with chert	2
3.	Dolomite, yellow, bearing, near the center, a band of chert	
	two inches in thickness. Weathering into thin layers one	
	to two inches thick	$2\frac{1}{3}$
2.	Dolomite, yellow, free from chert	14
1.	Dolomite, yellow colored, rather fine-grained, without chert,	
	in a single layer	2
18		-

The above section illustrates the basal members of the Niagara as developed in the county. Numbers 1 to 3 represent the noncherty member, and numbers 4 to 7 represent the chert beds.

Hurst's line quarry section east of the river at Hurstville, shows the upper member. The beds are as follows:

HURST'S LIME QUARRY SECTION.

		FEET.
З	. Dolomite, somewhat decayed, yellowish brown, weathered	
	into layers from a few inches to three or four feet thick;	
	containing Cerionites, crinoids and Pentamerus	15
2	. Dolomite, massive, yellow, imperfectly separated into layers	
	six to eight feet in thickness, which contain crinoids and	
	Halysites and Favosites besides numerous individuals of	
	Pentamerus	30
1	. Dolomite, buff, crowded with rather small individuals of	
	Pentamerus oblongus	8




FIG. 20-Quarry furnishing stone for lime burning at Hurstville showing the massive character of this phase of the Hopkinton. Jackson county, Iowa.




PLATE XL-A. Hurst Lime Company plant at Pinhook, showing elevated track, kilns and stock house. A fair representative of the lime manufacturing plants of the state. Jackson county, Iowa.

.

The entire assemblage of beds is used for lime burning. A heavy ledge ten to twelve feet in thickness occurs below number 1 of the section, but it contains chert in such quantities as to make it unsuitable for lime manufacture.

JOHNSON COUNTY.

The Niagara limestone occupies a small triangular area in the northeast corner of the county. The two phases of the Gower stage, well marked in other counties, are represented in section 2 along the Cedar river in Cedar township. The hard, finegrained, sub-crystalline, light cream colored dolomite, aggregating twenty feet in thickness, represents the LeClaire beds, while the massive, vesicular, laminated dolomite, aggregating forty feet in thickness, is referred to the Anamosa stage.

A complete section of the bluff which faces the Cedar river in sections 2 and 3 in Cedar township is as follows:

		FEET.
5.	Loess, arenaceous, light colored	2-4
4.	Drift, pebbly, containing a large number of bowlders from	
	one to three or four feet in diameter	4-6
3.	Limestone, laminated, without definite partings, cherty	3 0
2.	Limestone, yellow, non-laminated, in layers from four to	
	eleven inches in thickness	10
1.	Dolomite, light colored, subcrystalline	20

Number 1 represents the LeClaire horizon and is essentially a pure dolomite admirably adapted for the manufacture of a high grade of lime. Numbers 2 and 3 belong to the Anamosa beds and have long found favor with the quarrymen, although the beds have never been developed extensively on account of lack of transportation facilities.

JONES COUNTY.

The Niagara limestone series comprises the country rock over the entire county and excellent exposures may be viewed along the principal streams. While each stage of the Niagara furnishes construction materials suitable for some economic use, the Anamosa stage and the evenly bedded horizon near the top of the Hopkinton, furnish the only building stones of commercial importance, while the hard, sub-crystalline, irregularly bedded Le-Claire affords an inexhaustible supply of material suitable for high grade limes. The building stone beds of the Hopkinton stage afford.some excellent material, particularly in the neighborhood of Clay Mills, Canton and Temple Hill. Near Clay Mills the ledges vary from three to fourteen inches in thickness. The stone is generally of good color, it is firm, compact, without laminæ, and in the most trying situations, it resists admirably the action of the weather. All the exposures of the Hopkinton stage building stone are unfortunately located, so far as relates to facilities for transportation. Their only use for many years to come will be the furnishing of building material to supply local demands.

The commercial quarries are all dependent on the evenly bedded, finely laminated strata of the Anamosa phase of the Gower stage. The most important quarries of this phase are located near the western border of the county in Fairview and Cass townships.

The evenly bedded stone in the river bluffs west of Anamosa early attracted attention. The first extensive use of it was made by the United States army in constructing military roads while Iowa was yet a territory. Some of the old bridge piers built under the direction of the military engineers, are still standing and bear conclusive testimony to the durability of stone from this horizon. For some time the quarries were worked on a small scale and supplied only a local trade, but the market widened as the qualities of the stone became better known, and long wagon hauls were made in order to secure this material for use in structures of sufficient importance to justify such expensive methods of transportation. In 1852 stone was hauled from what is now Stone City to Mount Vernon for use in construction of one of the first buildings belonging to Cornell College.

Shipments by rail began from this locality in 1859, and after that time the stone industry of the region increased rapidly. From supplying a very restricted local trade, the business of quarrying and shipping stone has grown until it now reaches markets distributed throughout Iowa, Illinois, Wisconsin, Minnesota, South Dakota, Nebraska, Kansas and Missouri. Many of the most important structures in the several states named are built of Anamosa stone. It competes in Chicago and Minneapolis with the product of quarries more advantageously located,

JONES COUNTY.

so far as distance is concerned. All the important railways of the northwest have used Anamosa stone in the construction of bridge piers. The stone has been used extensively in erecting the shops and other buildings at the Rock Island Arsenal. Iowa and Nebraska have both used it in building hospitals for the insane. It meets the requirements of all grades of architectural work from the humblest to the highest.

The Anamosa limestone varies locally, but in general it is composed of evenly bedded, perfectly laminated layers of impure dolomite that ranges in color through shades of buff to gray on the one hand, and almost white on the other. The beds are broadly undulating, but may be practically horizontal. The same beds thicken and thin gradually, but for limited distances are essentially parallel faced. The stone splits much more easily along bedding planes than in other directions, although clay partings are not common. Vertical joints are few and far between although more numerous in some quarries than in others. Texturally the stone varies considerably, from fine-grained, compact, non-laminated beds to somewhat vesicular, coarsegrained and evidently laminated beds. At Stone City the Anamosa beds have an aggregate thickness of sixty feet and are divided into two nearly equal parts by a porous, worthless ledge. The lower thirty feet is known as the "gray limestone" while the beds in the upper half constitute the "white limestone." The most valuable quarry stone comes from the lower or gray limestone. The upper beds are imperfectly cemented, and the cleavage along lamination planes is more perfect than in the beds below, for which reason the rock in this part of the quarry tends to split into thin slabs, and long exposure to the weather reduces it to chipstone. As a consequence its range of usefulness is somewhat limited, but it gives good service when used in ordinary masonry. The lower beds, on the other hand, lie below the level of the ground water, are more perfectly cemented, and furnish excellent material for almost all kinds of structural There are some planes in this division, however, purposes. along which the rock is vesicular, the cavities being of rather indefinite shape and ranging up to two or even three inches in diameter. Some of these are decorated with crystals of calcite or

quartz or both. Cherty concretions are found in the upper limestone.

The most important quarries are located along the Wapsipinicon in Stone City and vicinity, and along Buffalo creek about three miles west of Anamosa, where the State quarries are located.

STONE CITY.

Four important companies are operating here at the present time, as follows:

J. A. Green & Son; H. Dearborn & Sons; J. A. Erickson; and John Ronen.

All of the quarries exhibit about the same sequence of beds, and all of the companies have about the same equipment. All have railway connections, own and use one or more channelers (single gang) and a number of steam drills, steam derricks, pumps for hydraulic stripping, and a crusher plant each to utilize the refuse. All of the quarries furnish crushed stone, riprap, rubble, bridge stone, flagging, and all grades of dimension stone. Professor Calvin has worked out a detailed section for Champion quarry No. 1, which fairly represents the district and also classifies the various ledges according to their uses. The section is given herewith. The quarry was opened by Mr. Green in 1867.

CHAMPION QUARRY No. 1. SECTION.

		FEET.	INCHES.
26.	Loess, varying in thickness, maximum	20	
25.	Fine sand associated with loess, the sub-loessial		
	sand of Norton	2-6	
24.	Drift and residual clay	1	
23.	"Shelly stone" the partially decomposed beds of		
	the upper, or white limestone, broken into thin		
	flakes or chips	2–10	
22.	"White stone" splitting readily into smooth sur-		
	faced slabs, used chiefly for riprap	16	
21.	"Rotten layer," a soft vesicular ledge of poor qual-		
	ity which separates the gray from the white lime-		
	stone	2	4
20.	Compact fine-grained ledge, good building stone	1	5
19.	Same as 20	1	5
18.	Ledge of good building stone		11
17.	Same as 18		11
16.	Upper bridge stone, coarse	2	6



PLATE XLI-Champion quarry showing track and derrick arrangements and channeler. Stone City, Jones county, Iowa.

JONES COUNTY.

	FEL	T. INCHES.
15.	Inferior layer containing many small cavities lined	
	with calcite	10
14.	Fine-grained building stone 1	1
13.	Ledge containing at base a thin layer of very fine-	
	grained, compact limestone, which cracks into	
	angular fragments under the action of frost (the	
	bands of very fine-grained limestone differing	
	from the ordinary granular dolomite are called	
	"flint" by the quarrymen) 1	3
12.	Ledge with bands of "flint" 1	11
11.	Solid ledge of good building stone 1	4
10.	Compact ledge, best quality afforded by the quarry 1	2
9.	"Wavy ledge" good for ordinary masonry; the lam-	
	ince are more or less undulated $\dots 2\frac{1}{2}-3$	
8.	Good building ledge	11
7.	"Flint ledge," compact limestone, breaking into	
	angular fragments on exposure to weather ½-1	4
6.	Flagging ledge, easily split 1	4
5.	Ledge containing cavities lined with crystals 1	
4.	Ledge of good building stone	11
3.	Lower flagging ledge	
2.	Lower bridge stone ledge, very durable, though	
	occasionally containing cavities lined with crystals 2	4
1.	Ledge that may again be split into blocks conven-	
	ient for building purposes 3	

Below the quarry stone there are here, as everywhere in this region, massive beds of the LeClaire limestone. The uppermost ledge of the LeClaire at the Champion quarry ranges from two and one-half to three feet in thickness and was formerly quarried to a limited extent for use in heavy bridge piers.

J. A. Green & Son also own and operate Champion quarry No. 2, which was opened in 1866, and they also own a quarry on Buffalo creek near the State Quarry.

STONE CITY QUARRIES.

The Stone City quarries were opened by Mr. H. Dearborn in 1869. They are now owned and operated by H. Dearborn & Sons. They are located near the middle of the south half of the northeast quarter of section 6, Fairview township. The quarry face forms a long sweeping curve about a quarter of a mile in length and nearly parallel with the sweep of the Wapsipinicon river that here flows close to the foot of the bluffs in which the quarries were opened. The quality of the stone and the succession of ledges are essentially the same as at the quarries already described. Overlying the stone is a bed of loess, sand and drift, with an average thickness of five feet and a maximum thickness of fifteen feet. Some six or eight feet of stone at the top of the quarry are to be counted with the refuse, the beds being broken into small angular pieces as a result of weathering prior to the deposition of the superficial drift and loess. These quarries expose the whole thickness of the "graystone" or lower half of the Anamosa beds, above which are serviceable beds of the "white stone," or upper half, having a thickness of ten or fifteen feet. The beds are worked out down to heavy ledges of nonlaminated LeClaire. The quarries are capable of furnishing dimension stone from three to thirty-three inches in thickness, and of any desired length and width.

ANAMOSA QUARRY.

The Anamosa quarry was the first in this locality to ship stone abroad, the first shipments by rail being made in 1859. The quarry was opened by David Graham, but its present owner is Mr. J. Ronen, who has operated it since 1881. The Anamosa guarry is located near the northwest corner of the southwest quarter, section 5, Fairview township. Mr. Ronen's quarry is indeed double, for there are two openings a short distance apart. At the first opening the amount of clay stripping is very small. Beneath the clay there are a few feet of non-laminated worthless rock belonging to the Bertram stage. Then in descending order there follow fragmentary beds of the "white limestone," "shell rock," then the usual succession of ledges down to the lower bridge layer, or No. 2 of the Champion quarry section. Owing to the eastward dip of the beds at this locality, the lower bridge rock at the second Ronen quarry is too low to be worked, the lowest workable beds being about the level of the "flint ledge," or No. 7 of the section at the Champion.

STATE QUARRY.

In 1884, the present State quarry, or Penitentiary quarry, was opened. Formerly the stone for the penitentiary buildings at Anamosa was obtained from what is known as Champion quarry No. 2. In the year named the state bought property on Buffalo creek, in the southwest quarter of section 33, Cass township, and began operating the present quarry. The quarry is worked




PLATE XLII-John Ronen quarry, showing arrangement of tracks, derricks and crusher plant. Stone City, Jones county, Iowa.




PLATE XLIII—State quarry, Anamosa, Jones county, Iowa. This quarry is unique amoung the larger quarries of the state in the absence of improved machinery. All power is hand power.

•

JONES COUNTY.

altogether by convict labor. Above the stone is a bed of loess and drift varying in thickness from a few inches to ten or twelve feet. Below the drift there are a few feet of decayed and broken "shell rock" belonging to the upper part of the "white stone" of the Anamosa phase. Lower in the quarry the ledges present the same features as in corresponding parts of other exposures. The Anamosa beds dip strongly to the north to accommodate themselves to the uneven upper surface of the LeClaire. Most of the work at this quarry is done by hand. There are several large derricks for handling the stone, but they are all operated by hand power. The stone is shipped over a spur of the Northwestern Railway, which runs up the valley of the Buffalo and accommodates all the quarries in this part of the Anamosa stone basin.

Other quarries have been opened in the vicinity, but show no new features worthy of mention.

In addition to the Anamosa and Stone City district, there are several small areas where the Anamosa beds are available and are being developed on a small scale. The two worthy of notice are near Olin and Hale. The Rummel guarry near Olin in Rome township may be taken as a type in the district. (Northeast quarter of the southeast quarter of section 24, township 83 north, range III west.) The quarry is opened in the low bluff on the west side of the valley of Sibyl creek. The stone belongs to the Anamosa phase of the Gower stage, and, except that it is buff in color, it corresponds well with the "gray stone," or lower portion of the formation as seen near Stone City. There are no definite bedding planes, but the rock cleaves readily along any of the planes of lamination. The surfaces of the laminæ are not so smooth and true as they are at the corresponding horizon near Stone City, but are irregularly undulated, apparently as a result of wave action at the time the beds were forming. The strata dip southeast at an angle of 5° .

In quarrying, only the simplest tools are used. Drills, crowbars, wedges, picks, shovels and wheel barrows make up the equipment. The soil or clay overlying the stone is only a few inches in thickness. For two or three feet below the soil the beds are broken into chips or spalls by weathering. With better

means for quarrying, the greater part of the exposure would furnish marketable stone. The present method of quarrying, however, involves the use of large quantities of powder in a single blast. Drill holes are filled, or nearly filled, with powder, and the firing of such a blast loosens up great masses which are further separated and removed with pick, crowbar and sledges. The firing of these great blasts shatters the stone badly, rendering much of it worthless, and leaving even the best of it in condition suited for use in only the cheaper grades of masonry. Were the demand such as to justify the expense of putting in improved machinery, stone of high grade for many purposes might easily be obtained.

Several other quarries have been opened in the immediate vicinity but present no new features of importance.

The Hale quarry located near the center of section 11, Hale township, three-fourths of a mile east of the village of Hale, may be taken as a type of the district of the same name. The stone in the Hale quarry is finer than that in the quarries near Olin, but it resembles the Olin stone in the uneven, wave-marked surface of the several beds. The stone comes practically to the surface, there being only a few inches of soil overlying the upper beds. For about six feet at the top of the quarry the stone is much broken and disintegrated, as a result of weathering. Below the weathered portion the rock is solid and shows the characteristic lamination of this horizon. Partings between the beds are inconspicuous. The flexures of the beds and the dip in all directions (quaquaversal dip) forming a low dome near the north end of this quarry, are interesting features. The quarry supplies local trade only.

Quarries have also been opened south of the town and south of the river. An enormous amount of excellent material is available, but at the present time is not being utilized.

LIME.

Lime is not made on a commercial scale anywhere in Jones county, although beds suitable for its manufacture occur abundantly in the Hopkinton stage and the LeClaire phase of the Gower. Lime was formerly made at points near Anamosa, Stone City, Olin, Clay Mills, and Hale. There are LeClaire beds

LINN COUNTY.

near the quarries on the Buffalo, and there are others near Anamosa and Stone City capable of furnishing material for manufacture into lime of the highest excellence. At the points named the facilities for shipping are good. There are many other equally good exposures of lime burning stone, but they are less favorably situated with reference to easy access to markets.

LINN COUNTY.

The Niagara limestone includes an irregular strip which crosses the east end of the county and comprises one-third of its superficial area. Tongue shaped projections extend up all of the more important streams, reaching Cedar Rapids along the Cedar. The Niagara presents its usual phases, including lower heavy bedded, coarse, cherty dolomite now referred to the Hopkinton, which is followed by the sub-crystalline, hard, brittle, often highly inclined beds of the LeClaire and these in turn, succeeded by the smooth, evenly bedded, gray to buff, dolomitic layers of the Anamosa phase of the Gower, which are followed in turn by hard, compact, brittle, magnesian limestones, which Norton has designated the Bertram, and which complete the series.

Practically all of the important quarries in the county are operating in the Anamosa beds which are typically developed at Stone City, while the lime producers are developing the LeClaire beds. A wealth of exposures occurs along nearly all of the principal streams. A few only, are given by way of illustration. The sections already given for Stone City and vicinity, may be taken as a standard, as the beds are more extensively exposed and developed at that point than at any point in Linn county. At Mount Vernon practically the same beds appear and differ only in being of slightly coarser grain. The quarries are connected by a switch with the main line of the Chicago and Northwestern railway and are equipped with a steel derrick, cars, trackage, an inclined plane to a No. 3 Gates crusher and the usual number of elevators, screens and bins. The quarry section shows the following sequence of layers:

GEOLOGY OF IOWA QUARRY PRODUCTS.

	i i i	FEET.
4.	Soil, loess and drift	0-10
	Limestone, dolomitic, weathered to spalls and chip-stone	6-8
2.	Limestone, dolomitic, in layers up to eight inches in thick-	
	ness	3-5
1.	Dolomite, in layers ranging from six to thirty-six inches in	
	thickness, aggregating, exposed	12

The pit is filled with water at the present time so that number 1 is obscured very largely. The property is in litigation and the quarry has not been operated save in a very small way during the past few years. Stone suitable for bridge work, caps and sills, dimension and cut stone purposes is available and equal in quality to any produced from the Niagara in Iowa. Other quarries have been opened in the district, some of which are still operated intermittently.

Splendid sections of the Anamosa stone may be viewed along the Wapsipinicon northwest of Stone City. Several quarries have been opened at Waubeek and vicinity, but owing to the lack of proper transportation facilities, stone is produced to supply the local demand only. The beds available are essentially the same as those exploited at Stone City and are as easily accessible.

LIME.

The LeClaire limestone supplies all of the lime burned in the county. Kilns have been built and operated at Viola and Mount Vernon, but recently only the plant at Viola has been in operation and even that only intermittently. The Viola Lime Company is developing the highly inclined beds of the LeClaire, which attain a thickness of about twenty feet and rest on heavy beds of dolomite which are practically horizontal. The upper beds only are used for lime and consist of a hard, brittle, subcrystalline dolomite which is only slightly vesicular. The company is using the Eldred process of manufacture and uses Hocking Valley coal for fuel. The lime produced is one of the best in the state.

SCOTT COUNTY.

The Silurian rocks in Scott county belong to the Niagara series and form the country rock over the northern two-thirds of the county. The lowest stage of the Niagara, the Hopkinton,

has not been recognized in the county and all of the Silurian limestones are referred to the upper stage, the Gower of Norton. Exposures of the Gower occur in all the townships north of a line extending from Valley City slightly northwest to about five miles north of Durant, save in Sheridan and Lincoln townships where the drift completely conceals the country rocks.

The two distinct lithological phases of the Gower are well shown in the county. The pure, hard, sub-crystalline dolomite, free from chert and especially adapted to the manufacture of lime, is known as the LeClaire from its occurrence at the village of that name. The upper beds, comprising light buff, vesicular, evenly bedded dolomite, are generally known as the Anamosa stone.

A distinguishing characteristic of the LeClaire rocks is the absence or abnormal disposition of its bedding planes. It often apparently occurs in large mounds in which scarcely a trace of stratification is visible. Such an example may be seen at Schmidt's lime quarry south of Dixon. The LeClaire often exhibits false bedding on gigantic scale; the beds being inclined from zero to 40 degrees. The dip is exceedingly inconstant, varying both in inclination and direction in short distances.

The Anamosa beds are intimately associated with the Le-Claire, and usually lie in even and horizontal or slightly undulating layers. Chemically the Anamosa stone is a dolomite, differing in its constituents from the LeClaire in the larger per cent of the impurities present. In Scott county the stone runs in even parallel courses, whose thickness depends largely upon weathering. Layers from eight to twelve inches are the most common and blocks can be taken out of almost any dimensions. The Anamosa beds are generally laminated, but grade downward insensibly into the LeClaire by the lamination planes becoming obscure, and the stone becoming sub-crystalline. By another type of lithological variation the rock becomes hard and compact with a sub-conchoidal fracture, resembling the lithographic phase of the Devonian. These layers are often termed "flint" by the quarrymen, although destitute of silica.

Outcrops of both the LeClaire and Anamosa are generally distributed along all of the principal waterways. Numerous quarries have been opened, but with a few exceptions they are of local importance only. A few typical exposures are given below. The LeClaire beds are exposed and have been quarried on sections 13, 14, 15, 18 and 22, Liberty township, and section 5 in Cleona township, in the west end of the county. The beds range from twelve to thirty feet in thickness and show the usual Le-Claire characteristics. The LeClaire also occurs in section 7, Allen Grove township, where it has been burned for lime for more than a half century, and at a number of points near Big Rock. It occurs and has been quarried near Princeton and Le-Claire.

The Anamosa beds have been developed extensively in the vicinity of Princeton and LeClaire. North of the latter place the LaClaire Stone Company has opened and is operating the largest quarry in the county. The quarry is connected with the Iowa and Illinois railway.

The beds exposed are as follows:

LECLAIRE SECTION.

		FEBT.
8.	Loess and drift, thickness variable	0-10
7.	Limestone, buff, dolomitic, much weathered, thinly	
	bedded and often almost clayey in appearance	10-30
6.	Dolomite, cavernous, most vesicular layer in the quarry,	
	hard and brittle, sub-crystalline; some of the cavities	
	contain crystals	5-6
5.	Dolomite, thinly bedded and much weathered in places;	
•••	often hard and brittle and bluish when fresh	4
4	Dolomite, heavy bedded, somewhat vesicular and ir-	•
•••	regularly indurated	2
		4
	Spring line here.	
3.	Dolomite in remarkably even beds and very soft when	
	first quarried. The best dimension stone in the quarry;	
	in six layers	6
2.	Dolomite, in heavy beds, upper portion shows a tendency	
	to split irregularly; brittle	6
1.	Dolomite, thinly-bedded, cavernous in places, exposed	4
	Proces,	~

The quarry is equipped with steam drills and derricks and an Austin crusher plant. The stone is carried from quarry to cars and crusher by means of derricks and very little trackage is required. Three sizes of crushed stone, in addition to the dust, are put upon the market. The quarry also supplies rubble and riprap and all sorts of dimension stone.




PLATE XLIV-General view of LeClaire Stone Company quarry, near LeClaire, Scott county, Iowa, The handling of material is done by derricks alone,

SCOTT COUNTY.

• . . . -

The Anamosa beds here dip toward the northwest at a low angle.

Other quarries have been opened near LeClaire but show no new features. The beds developed are usually less regular than those just described. Of the large number of quarries which have been worked from time to time in the vicinity of Princeton, only one is given here. Several quarries have been opened at the base of the high bluffs which skirt the valley of the Wapsipinicon, northwest of the town of Princeton; one of the most extensive is located on the northwest quarter of section 34, Princeton township. The succession of beds is as follows:

		FEET.
5.	Superficial deposits resting on unpitted rock surface	2
4.	Limestone in thin layers, mostly from 2 to 4 inches thick, a few	
	reaching 8 inches, and some consisting of thin calcareous	
	plates	12
3.	Limestone, close, granular, slightly harder and more brittle	
	than typical Anamosa stone, in even, horizontal courses from	
	6 to 20 and 24 inches in thickness, buff in color, with few	
	cavities and smooth surfaced, including a foot or so of thinly	
	laminated "flinty" limestone	14
2.	Limestone in layers from 2 inches to 18 inches, semi-crystalline	7
1.	Limestone in thin, gray, crystalline, calcareous plates	5

Beds intermediate in character between the Anamosa and Le-Claire beds, supply an abundance of quarry stone. Small quarries have been opened in Liberty, Cleona, Butler, LeClaire and Pleasant Valley townships.

These intermediate beds are buff, non-laminated, regular and heavy. They are generally highly vesicular, and often subcrystalline. A representative section may be seen in a small quarry on the northeast quarter of section 1, in Liberty township. Natural ledges, aggregating twenty or thirty feet, appear along the gorge of the Wapsipinicon and show an earthy dolomite in massive beds up to three feet or more in thickness. The stone is non-laminated and is sub-crystalline in places. The bedding planes are rough and cavities of considerable size are present. In Cleona township a quarry located on the northwest quarter of section 7 shows the following succession:

		FEET.
4.	Limestone, magnesian, horizontally bedded, brown, semi- crystalline, weathering into small chipstone, with one or two	
	6-inch layers more resistant	9
3.	Limestone, magnesian, light gray, laminated, earthy, in places vesicular, more thinly bedded than above, passing in places into thin beds. This includes a distinct layer of buff mag-	
	nesian limestone 1 foot thick	6
2.	Limestone, magnesian, gray, irregularly bedded, thin layered,	
	weathering to small, sharp angled chipstones	6
1.	Limestone, magnesian, brown, earthy, ocherous, in thicker beds than above, partly cemented	3

Similar but less extensive sections may be viewed at numerous points in the northeastern townships.

WINNESHIEK COUNTY.

Several small outliers of the Niagara limestone appear in Washington township and are believed to be the northernmost outcrops of that formation in the state. The stone commonly representing the Niagara here is a yellow-buff, dolomitic limestone. Some of the layers exposed in an old quarry west of Festina comprise a hard, buff, sub-crystalline dolomite comparable with typical Niagara dolomites exposed farther south. The beds are of small importance and have been but little developed in Winneshiek county.

The Devonian.

The Devonian as developed in Iowa comprises a rather diversified assemblage of limestones and shales. The latter are of interest as a quarry product only so far as they are suitable for the manufacture of Portland cement. The limestones vary greatly in composition, texture, state of induration, thickness of beds and weathering qualities. They range in composition from a pure calcium carbonate as in the white, compact, brittle limestones, developed in Cerro Gordo and Mitchell counties, to typical granular dolomites, and argitlaceous limestones. They range texturally from rather coarse sub-crystalline limestones and dolomites to compact lithographic stone. The range in state of induration is equally pronounced, from hard limestone which gives a metallic sound when struck with the hammer to

BENTON COUNTY.

soft, earthy limestone. In certain horizons the beds are thin and flaggy while in the "State Quarry" type, the beds attain thicknesses of five or six feet. The beds in the so-called Fayette sub-stage are much broken or crushed and are practically worthless for coursing stone. All of the divisions of the Devonian furnish some quarry stone, though the most important horizons are found in the Wapsipinicon, Cedar Valley and State Quarry stages. In all three of these stages, deposits ranging from hard, brittle limestones to dolomites prevail and afford excellent material for crushed stone purposes.

The Devonian beds occupy a belt varying from twenty-five to seventy-five miles in width and extending across the state in a northwest-southeast direction. The belt is included between Worth to Howard counties on the north and Muscatine and Scott on the south. The most important quarries belonging to the Wapsipinicon stage occur in 'the southern portion of the area; the Cedar Valley stage is quarried throughout, but perhaps most extensively in the northern portion while the State Quarry stage is limited to Johnson county. Detailed descriptions follow by counties.

BENTON COUNTY.

All of the outcrops of indurated rocks in the county belong to the Devonian. All of the important sections are found in the northeast third of the county, along the Cedar river and its immediate tributaries. The best quarry rock belongs to the Coggan beds which are at the base of the Devonian series as exposed in Benton county. Good exposures of these beds are practically limited to Cedar, Harrison and Taylor townships where they have been exploited at a number of points. The rock is essentially a highly magnesian limestone, very hard and finegrained and yellowish in color, imperfectly bedded and nonfossiliferous. These dolomitic beds outcrop low in the bluffs and are overlain by brecciated limestone belonging to the Flavette sub-stage. Near the southwest corner of section 31, Harrison township, a representative exposure may be seen. The quarry operated by Aungst Brothers is in the west bluff of the Cedar river and shows the following beds below the drift:

		FEET
2.	Limestone, brecciated, gray; the angular fragments usually	
	small and very fine-grained in texture, non-fossiliferous	20
1.	Limestone, buff, magnesian, massive ledge which is fine-	
	grained, imperfectly separated into layers one to two feet in	
	thickness, non-fossiliferous	12

Similar exposures are to be found in section 36, Cedar township, and section 6, Taylor township. The beds have been quarried at both places. The brecciated beds have been developed at several points in addition to those just mentioned, notably on the south bank of Prairie creek, near the northeast corner of section 10, Taylor township, where the following succession of beds may be studied:

	•	FEET.
6.	Soil and drift of variable thickness	
5.	Limestone, shattered, light gray, fragments irregular in size and shape	
4.	Talus slope	12
3.	Limestone, light gray, in broken layers from three to six or seven inches in thickness	
2.	Limestone, gray, made up of imperfect layers two to eight inches in thickness	
1.	Limestone, light gray, a rather massive bed which is cut by numerous oblique joints into rhomboidal blocks, some of which are slickensided; material weathers readily into small, irregular fragments	
	5 5,	

Some years ago the above quarry was operated by the Iowa Paint Company of Vinton. Number 1 was pulverized and used as a basis in the manufacture of paint. The company has since moved its plant to Fort Dodge, Iowa. In Benton county, as elsewhere, the brecciated stone is imperfectly bedded and only rough, irregular blocks can be obtained. It is suitable only for rough masonry and crushed stone purposes. At the present time there is not a single crusher in the county and as a consequence, the brecciated beds are not in demand.

A large percentage of the stone produced in the county comes from the beds of the Cedar Valley stage. While the grade of stone furnished by these beds is not equal to the stone lower in the series it is suitable for foundations for ordinary buildings, for walling up dug wells and for retaining walls. The stone has been used to some extent for bridge work with fair results. BENTON COUNTY.




FIG. 21-Exposure in an abandoned quarry, section 15, Taylor township. The Acervularia davidsoni coral reef appears at the top. The view shows the character of the layers between this coral reef and the zone of Acervularia profunda.

Near the county line a quarry has been opened a short distance below the bridge and near the northwest corner of section 6, Harrison township. The layers exposed are as follows:

		FÉÉT.
12.	Dark colored, fine-grained, pebbleless soil	1
11.	Bed of reddish brown clay, containing numerous pebbles of quartz and greenstone with occasional granite bowlders of	
	larger size	2
10.	Layer of much decayed fragments of brown limestone; with-	
	out fossils	3
9.	Bed composed of two layers of yellow, earthy limestone, each about eight inches in thickness, fine-grained and without	
	fossils	18
8.	Bed of gray limestone which weathers into thin layers about	
	one inch in thickness; without fossils	3
7.	Layer of very hard, earthy limestone, yellow in color and fine-	
	grained in texture; fossils wanting	5
6.		, i
	inches in thickness, which are fine-grained in texture and	
	non-fossiliferous	31
		02

		FÉET.
5.	Layer of yellow, impure limestone which weathers into indis-	
	tinct layers three to six inches in thickness; without fossils	11
4.	Layer similar to number 5 above	2
3.	Yellowish brown-layer of fine-grained, impure limestone;	
	carrying occasional concretions of chert which are most	
	numerous adjacent to the division planes	21
2.	Layer of variable, impure limestone, fine-grained and very	
	hard. Near the base of this layer chert nodules are abun-	
	dant	2
1.	Bed made up of two layers of buff, earthy limestone in which,	
	at irregular intervals, occur bands and numerous masses	
	of chert; without fossils; to base of the exposure which is	
	about four feet above the level of the water	4

The layers in this quarry are cut by numerous, oblique joints which divide the ledge into large rhombic masses. The material of which the beds are composed is mostly a fine-grained, earthy limestone. Many of the layers are strongly magnesian, and some of them are so thoroughly dolomitic that they respond but slightly to the application of cold hydrochloric acid. The entire ledge is regularly bedded, and furnishes quarry stone of convenient dimensions and durable quality.

Similar sections may be seen down the river, and quarries have been opened at several points on both sides of the stream. Near the northwest corner of section 27, Taylor township, a quarry has been opened in the east bank of Mud creek. The beds exposed are as follows:

VINTON SECTION.

FFFT

10.	Soil, dark colored, fine-grained and without pebbles	$\frac{1}{2}$
9.	Gravel and sand stained a reddish brown color	2
8.	Limestone, composed almost wholly of coral fragments	5
7.	Limestone, hard, gray, weathers into thin pieces, crinoidal	3
6.	Limestone, light gray, very hard, which weathers into layers	
	ranging from four inches to a foot in thickness	6
5.	Limestone, gray, very hard, composed largely of brachiopod	
	fragments	11
4.	Limestone, similar to 5, but finer textured	11
3.	Limestone, drab, similar to number 8, but less compact	1
2.	Limestone, white, fine-grained; shows a bluish tinge in a fresh ledge, cherty, much shattered and weathering into	
	thin layers	2
1.	Limestone, very hard, cherty and crinoidal	$1\frac{1}{2}$

The lower two numbers are supposed to belong to the brecciated stage and are equivalent to number 1 in the old quarry of the Iowa Paint Company. In the above section they are hard and the most durable stone that the quarry produces. It is used extensively in Vinton. In addition to the lower beds, numbers 4 to 7 furnish an acceptable material for foundations and the rougher grades of masonry.

On the south bank of Bear creek near the middle line of section 14, Canton township, a quarry shows the following beds which may be considered representative for this part of the county.

SHELLSBURG SECTION.

		FEET.
9.	Soil, dark gray, without pebbles or bowlders	1 1
8.	Drift	2
7.	Limestone, much decayed	3
6.	Limestone, coralline	$2\frac{1}{2}$
5.	Limestone, light gray, weathers into chipstone	$1\frac{1}{4}$
4.	Limestone, gray, hard, in places forms a single ledge, fossilif-	
	erous	4
3.	Limestone, dark gray, two ledges of about equal thickness	$3\frac{1}{2}$
2.	Limestone, similar to 3, but shelly	1
1.	Limestone, in three layers	41

East of north of the Shellsburg quarry on the Cedar river, Wild Cat bluff presents an escarpment of more than forty feet of limestone. Nothing especially new is developed however.

Away from the river, westward, quarries have been opened on section 8 in Cedar township, and section 28 in Jackson township, near Garrison. The latter is the more representative and is given below.

GARRISON SECTION.

		FEET.
9.	Soil and drift	5
8.	Limestone, light gray, sub-crystalline, very hard, and some-	
	what brecciated, containing numerous spherical stromato-	
	poroids	3
7.	Limestone, gray, massive, dense, composed largely of various	
	species of stromatoporoids and masses of Idiostroma-like	
	stems, few of which can be recognized. This bed is also	
	somewhat brecciated in places	6
6.	Limestone, bard, gray, weathers into two indistinct layers,	
	and contains masses of spherical stromatoporoids	31
5.	Limestone, very hard, white, sub-crystalline; without fossils	11

		FEET
4.	Limestone, yellowish gray, non-fossiliferous, fine-grained and	
	very hard. The upper portion bears numerous small cav-	
	ities, the largest of which are nearly one inch in diameter	4
3.	Limestone, dense, gray, fine-grained and very resistant to	
	weathering; without fossils	3‡
2.	Linestone, composed of several layers, very hard, fine-	
	grained, white in color and without fossils. The layers are	
	six to fifteen inches in thickness	54
1.	Limestone, bed made up of two layers, yellowish brown. The	
	material is fine-grained, and contains no fossils	3)

The upper and middle beds in the above section more closely resemble the beds of the Cedar Valley stage as developed in other counties, notably, Johnson county to the south, and Mitchell, Floyd, and Cerro Gordo, to the north. While an abundance of stone crops are available, and numerous quarries have been opened in times gone by, none of the quarries now in operation are of more than local importance as no stone is exported.

LIME.

Lime has been manufactured at several points in the county but at the present time only one kiln is operated and that intermittently. The magnesian beds of the Coggan are used and a good grade of lime is produced. The entire output is consumed at home.

BLACK HAWK COUNTY.

With a single exception all of the indurated rocks which appear at the surface in the county may be referred to the Cedar Valley stage of the Devonian. A very insignificant natural exposure of Wapsipinicon beds, according to Arey, appears along Spring creek, on the northwest quarter of section 13 in Fox township. It is of no importance from an economic view point. The Cedar Valley limestone presents numerous outcrops along the principal drainage lines, and quarries have been opened at many points. None are of large capacity and but few are ambitious to supply more than their own immediate localities. The principal quarry districts are in the vicinity of Cedar Falls, Waterloo and Laporte, while some quarries about three miles east of Eagle post office supply the country trade.

BLACK HAWK COUNTY.

For the Cedar Falls district the Nielson quarry may be taken as a type. It is located west of Main street about one-eighth mile west of the old Carpenter quarry. The principal beds exposed are as follows:

		FEET.
15.	Limestone, firm, yellowish, with intermingled "geest"	3
14.	Limestone, lithographic, somewhat nodular, more or less	5
	weathered and inconstant	2
13.	Shale, yellowish clay, with interbedded hard ledges in places,	,
	very variable in thickness, averaging	1 1
12.	Limestone in three layers, finely laminated, fine-grained and	L
	smooth, slightly iron-stained, 6, 2 and 10 inches respectively	,
	from top down	$1\frac{1}{2}$
11.	Limestone, variable, sometimes splitting easily into layers,	
	sometimes firm and even textured, finely sub-crystalline,	
	with earthy streaks, rusty in patches, crystals in pockets	i
	and calcitic sheets intersecting one another, making pitlike	
	areas along the joint planes, averaging	
10.	Limestone, fine-grained, bluish gray, with occasional patches	
	of crystals, quarried in sheets, and used for window and	
	door sills and caps, and ashlar	
9.	Bluish gray stone of good quality, grading into a shaly	
	parting below	1
8.	Limestone, gray, finely brecciated, with seams of crystals	
	below, upper part yellowish, earthy. If quarried in cold	
	weather, it is reduced to fragments readily, but, if dried	
-	out before freezing, it makes a durable stone	
7.	Limestone, firm, fine-grained, bluish gray, with occasional	
	pockets of crystals, in two layers. Makes an excellent	
0	range stone. The lower layers yield fine large flags	
6.	Limestone, uniformly fine-grained, yielding flags	
5.	Limestone, heavy-bedded, shelly on the under side, abound-	
4	ing in crystals, bluish gray	
4.	Limestone, fine-grained, more or less streaked or banded	
3.	Limestone, light colored, becoming still lighter in color	
	below, often weathers in a remarkable way, yet makes a	
2.	durable stone, when it has been dried out Limestone, yellowish, full of pockets	-
$\frac{2}{1}$	Soft, chalky stone, exposed.	1
1. N	Soft, charky stone, exposed.	

Numbers 1 and 2 are no longer worked.

North and northwest of Cedar Falls, there are no important rock exposures. Limestone outcrops at numerous points on both sides of the Cedar river and doubtless good structural materials might be developed at small expense should the demand warrant it.

North and northwest of Waterloo, quarries have been opened in the well marked stone-supported terrace which faces the Cedar river. The most important section may be seen in the quarry of the Waterloo Stone Company, which is located on the northwest quarter of section 14, township 89 north, range XIII west. The beds worked at this point are as follows:

WATERLOO STONE COMPANY'S QUARRY.

		FEET.
8.	Detritus and wash	6
7.	Limestone, hard, dolomitic, sub-crystalline	1
6.	Limestone, weathered, yellow	1
5.	Limestone, heavy bedded, gray-blue, cherty toward the top	12
4.	Limestone, blue, thinly bedded, slightly argillaccous	3
3.	Limestone, buff, concretionary, with numerous cherts	3
2.	Limestone, gray-blue, sub-crystalline, cherty, weathers buff	3
	Shale parting	ł
1.	Limestone, buff to yellow, exposed	2

All of the beds tend to weather into thin layers and weathered surfaces present a decidedly shattered appearance. Number 3 appears to break down especially easily when subjected to repeated freezings and thawings. The cherts are small and more or less irregularly distributed throughout the entire mass. The joints are stained a brownish yellow and all of the quarry rock tends to weather the same color on long exposure.

Two samples of the rock from the McWilliams-Mowry quarry were analyzed and found to be strongly magnesian. The analyses were as follows:

	1	2
Insoluble	1.92	
Iron and alumina	4.20	
Calcium carbonate	63.59	
Magnesium carbonate	30.92	12.18
Sulphur	Trace	
Number 1. Blue unweathered limestone.		
Number 2. Yellow limestone.		

In Laporte and vicinity a large number of quarries have been opened and operated intermittently for many years. The product is sold and was formerly reported in the mineral statistics as "La Porte Sandstone" on account of its sugary or subcrystalline character.

A quarry located along the wagon road about one-half mile northwest of town will serve as a type for the district. The beds exposed are given herewith:

		FEET.
4.	Drift and soil; some of the quarries in the near vicinity show a much thicker overburden	2+
3.	Limestone, considerably shattered; stained yellow to brownish	
	yellow; bedding planes disappear upward	10
2.	Limestone, brownish yellow to buff, irregularly bedded,	
	quartz geodes and chert nodules present	2
1.	Limestone, gray-blue, presents a granular appearance; in medium heavy beds ranging from 15 to 24 inches; joints weathered a yellowish brown, fossiliferous; calcite balls and	
	geodes common	10

The beds dip to the southwest at an angle of about five degrees and appear to thicken down the dip. They appear to be strongly magnesian, especially the lower beds, which are subcrystalline.

Quarries have been opened on either side of the Eagle-Big Creek township line near the middle. The quarry west of the line is the more extensive and is as follows according to Arey:

EAGLE TOWNSHIP QUARRY.

10	There are a set of the	7
13.12.	Limestone, thin-bedded, broken stone Limestone, in two layers, blue where unweathered	41
12.	Limestone, in two layers, blue where unweathered Limestone, in three layers, hard, compact, good quality, durable, brittle, having conchoidal fracture, with drab nodules of varying sizes, and in the upper part with strom- atoporoid masses thoroughly coalescent with the rest of the rock.	*** 5
10.	Limestone, bluish, earthy, much jointed and irregularly bedded	3
9.	Limestone, dark, drab, calcitic at top	1호
8.	Limestone, blue, buff where exposed, calcite plentiful, in seven or eight layers	$1\frac{5}{6}$
7.	Limestone, drab	8
6.	Limestone, buff, earthy, finely streaked with yellow lines	$2\frac{1}{3}$
5.	Shaly partings with very wavy lines of contact above and	
	below	$\frac{1}{4}$
4.	Limestone, hard, brittle, drab, middle portion developing layers	$3\frac{1}{6}$
3.	Limestone, blue, of good quality, firm, finely crystalline, with pockets of crystals, thickness not taken	
2.	Limestone, gray, finely sub-crystalline, yielding good flags	코
1.	Limestone, gray, somewhat crystalline, fracture coarsely	-
	conchoidal, of good quality	$2\frac{1}{2}$

121212-0215

This quarry and its double east of the township line supply the southwestern portion of the county with foundation stone. Quarries have also been opened in the vicinity of Raymond in section 36, township 88 north, range XII west. Their chief interest comes from the fact that this is one of the classic sections in the correlation of Devonian deposits in Iowa and not on account of its economic importance. The quarries have been but little worked for many years and the sections are much obscured.

LIME.

Black Hawk, like numerous other limestone counties, produced lime to supply its own needs in its early history when wood was cheap and transportation facilities poor. The industry was never of more than local importance and has long since been abandoned, although the sub-crystalline beds at Laporte and other points would undoubtedly produce a good grade of lime.

BREMER COUNTY.

The Wapsipinicon and Cedar Valley stages are well represented in Bremer county. Beds of the latter age are supposed to occur immediately beneath the drift over more than fivesixths of the county, while known outcrops of the former are limited to points along the Cedar river from Janesville to Waverly, and along Quarter Section run and Baskin creek southeast of Waverly. The best section available appears in the southeast quarter of the southwest quarter of section 20, township 91 north, range XIII west. The beds exposed are as follows:

0		FEET.
6.	Limestone, massive, in one undivided layer weathering to	
	scoriaceous surface in places and in other places to smooth	
	surface. Color mottled, prevailingly a light brownish drab,	
	weathering to lighter gray, slightly vesicular, fracture un-	
	even	4
5.		
	inches	2
4.	Concealed	15
	이 같은 것은	-
3.	Limestone similiar to Nos. 5 and 6, but in separable laminæ	1
2.	Cherty sandstone; in layers from four to six inches thick,	
	chert fragments angular, small, those of an inch and one-	
	half being rare, sand fine, of moderately well rounded	
	grains of clear quartz and of minute, angular grains of	
	0	
	cryptocrystalline silica, cement calcareous. Not seen in	
	place but scattered in slabs over a slope of	5
1.	Niagara limestone, exposed a few rods down stream	8

The limestones are essentially pure as evidenced by the analysis given herewith:

Silica (SiO ₂)	.71
Ferric oxide (Fe_2O_3) Alumina (Al_2O_3)	.46
Calcium carbonate (CaCO ₃)	96.57
Magnesium carbonate (MgCO ₃)	1.80
Combined water (H_2O)	.51
	100.05

The Wapsipinicon beds are not worked to any noteworthy extent at the present time. The Cedar Valley on the other hand is being or has recently been quarried at four leading localities, Janesville, Waverly, Frederika and along the Cedar river north of Plainfield. With a single exception the individual quarry output is small. The sections given below will afford a fair idea of the potential wealth of the county in structural materials. The beds developed in Mores' quarry located on the left bank of the Cedar in the town of Waverly are as follows:

MORES' QUARRY SECTION, WAVERLY.

		SET.
3.	Limestone, yellow, fine-grained, non-fossiliferous so far as	
	observed, heavily bedded, crossed with close diagonal joints	
	containing numerous geodic cavities up to six inches in	
	diameter lined with dog-tooth spar, and concretionary balls	
	marked with reddish concentric ferruginous stains	10
9	Timostone vellow availlageous weathering shows to cales	

2.	Limestone, yellow, argillaceous, weathering above to calca-	
	reous plates one-half inch and upwards in thickness; below	
	more massive, weathering to irregular chipstone, geodifer-	
	ous, sparingly fossiliferous	8
1.	Limestone, yellow, hard, tough layers up to four feet thick,	

Extensive cuts along the Chicago Great Western railway onehalf mile east of the station, show a yellow, profoundly decayed limestone. Underneath is a soft, buff, massive limestone containing numerous geodes. It is strongly dolomitic as indicated by the following analysis:

Silica (SiO ₂)	9.07
Alumina (Al ₂ O ₃)	2.16
Ferric oxide (Fe ₂ O ₃)	
Calcium carbonate (CaCO ₃) 5	
Magnesium carbonate (MgCO ₃) 3	
Combined water	
Moisture	.29
—	
10	0.00

309

DDDT

The most important producer of quarry products is the Cedar River Stone Company, whose plant is located on the Cedar river one and one-half miles southeast of Waverly and is connected with the Chicago Great Western railway by a short spur. The quarry pit and hillside show the following beds:

FFFT

		PEEC.
5.	Stripping, limestone, light gray, soft, broken by the weather into layers from 2 to 4 inches thick, fossils rare	9
4.	Limestone, dense, hard, tough, yellow-gray, lowest layers about 3 inches thick, divided by diagonal joints and bedding planes into rhombic blocks 1 to 4 feet in diameter. Occasional geodic cavities an inch or so in diameter lined	
	with drusy calcite are present; fossiliferous	25
3.	Concealed	12
2.	Breccia of Wapsipinicon stage, hard and dense	5
Ι.	Concealed to water's edge	3

The quarry has been developed to a depth of about thirty feet. The stone presents a clean, sub-conchoidal fracture, is almost impervious and carries but little clay. It is considerably fissured, the openings are often large and filled with a clay of putty-like consistency of gray to gray-blue color when freshly exposed but iron-stained where weathered. The quarry drains directly into the river. At present there is but little stripping, the removal of which is done by hand. The quarry is ideally located for the installation of a hydraulic plant for removing the overburden.

Practically the entire product of the quarry is crushed stone of excellent quality. An elaborate system of tracks connects the different parts of the quarry to the foot of the incline leading to the crusher. The stone is loaded into side dump cars of about one and one-half yards capacity, and these are trammed by hand to the foot of the incline where they are raised to the floor of the crushers by an Austin friction hoist. The rough quarry stone is dropped directly into the hopper of a number 7½ Austin gyratory crusher. The crushed stone is hoisted and delivered to a cylindrical screen where it is separated into dust, middlings and large, the oversize returning to a number 5 Austin crusher for further reduction, after which it is discharged directly into the crushed product from the large crusher. The plant is supplied with ample storage bins and side tracks. Rail-




PLATE XLV-Quarry and crusher plant of Cedar River Stone Company, near Waverly, Bremer county, Iowa. The quarry stone is brought to a platform at foot of an inclined plane leading to crusher. The irregularly bedded stage of the Devenian is well shown in the quarry.

BREMER COUNTY.

way track scales are installed below the chutes leading from storage bins. Power is supplied by a dismounted railway locomotive boiler and a 125 horse power, slide valve engine. The power is transmitted by a single line shaft and comparatively short belts. The entire equipment is well housed and the plant is one of the largest and most up-to-date plants in the state.

North of Waverly the limestone outcrops at numerous points on both sides of the river to the north county line. On the southwest quarter of section 16 in Lafayette township the following beds may be made out:

FBET.

3.	Limestone, light brown, weathering to drab, hard, ringing,	
	unfossiliferous, laminated to plates one-half inch thick	8
2.	Limestone, magnesian, soft, buff	10
1.	Unexposed to flood plain of river	5

North of Plainfield, several small quarries have been opened. Seven feet of buff, compact, magnesian limestone, in layers from six to ten inches thick, and containing irregular concretions, have been quarried. The beds are thin and argillaceous for a few inches at the top. An analysis has been made[°] of the rock quarried in section 8, with the following results:

Silica (SiO ₂)	3.28
Ferric oxide (Fe ₂ O ₃)	
Alumina (Al ₂ O ₃)	.51
Calcium carbonate (CaCO ₃)	55.23
Magnesium carbonate (MgCO ₃)	39.03
Combined water	.23
Hygroscopic water	.16
	100.05

East of the Cedar river and immediate vicinity the country rock is deeply covered with drift, and the only exposures of the indurated beds are in the immediate neighborhood of Frederika along the Wapsipinicon river, and a limited outcrop of Niagara limestone west of Tripoli.

At Frederika the drift covering is comparatively thin and the limestone bears evidence of considerable superficial weathering in the enlarged joints and limestone residuum. The Brodie quarry facing the Wapsipinicon is a fair average for the district. The following beds may be observed:

		FEET.
3.	Limestone, yellow, shattered by the weather to coarse rhom- bic chipstone	9
2.	Limestone, hard, yellow, magnesian, in heavy courses up to three feet thick, not laminated; bedding planes quite even and regular, geodes up to six and eight inches in diameter	
	not uncommon	6
1.	Limestone, bluish weathering to buff; hard, ringing, sub-con- choidal fracture, in two layers, the lower being one foot	
	and the upper two feet thick. Sparingly fossiliferous	3

LIME.

Lime is produced in a small way at Frederika. The buff magnesian limestone of the Cedar Valley stage as developed in the Brodie quarry is used. A small, wood burning pot kiln is employed, and a good grade of lime is produced. Lime has also been produced northeast of Waverly and north of Plainfield. At the former place the Niagara limestone was used and an excellent grade of lime produced. The kilns are no longer in operation at these places.

BUCHANAN COUNTY.


Beds belonging to the Devonian are found immediately beneath the mantle of drift over about two-thirds of the superficial area of the county. The remaining one-third is occupied by the Niagara in the form of a triangle in the northeast corner. The lowest Devonian beds which afford any quarry products, are represented by a rather soft, imperfectly bedded limestone, which, as a rule, yields readily to weathering influences. It is very much shattered and jointed, and has been referred to the Wapsipinicon stage of Norton. A number of small quarries have been opened in the beds in the vicinity of Independence. Along Pine creek in Liberty township, and on sections 33 and 34 in Newton township, the equivalent beds are harder and generally better in quality. An average section for Independence is taken from a quarry located in the eastern edge of town and is as follows:

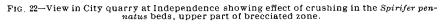
3. Limestone, yellowish, rather hard, rings when struck with the hammer, in rather thin layers, and containing numerous corals, among which *Cystiphyllum americanum* and *Acervularia profunda* are the most characteristic species.....

FEET.

BUCHANAN COUNTY.

		FEET
2.	Limestone, the Spirifer pennatus beds, showing the usual	
	assemblage of fossil species, not definitely bedded, but inter-	
	sected by a great number of joints. The phenomenon of	
	"slickensides" is developed on the joint faces on an ex-	
	tensive scale	8
1.	Limestone, the barren beds, lithologically like the S. pennatus	
	beds above	10





No. 3 of this section is the lowest member of the Cedar Valley stage of the Iowa Devonian.

Similar sections may be observed along Pine creek and the Wapsipinicon in Liberty township. Also along Dry creek in Newton township.

The most important quarries have been opened in the Cedar Valley limestone. The stone is harder, resists weathering influences better and occurs in more regular beds than the Wapsipinicon. These beds have been developed at Fairbank, near Littleton, Jesup, and Brandon, and near Quasqueton, where a small outlier of the Cedar Valley occurs some miles from the main body. The beds quarried are about the same at all of these places. At Fairbank a quarry in the west side of the river shows the following beds:

		FEET.
5.	Very dark brown residual clay or geest; a few inches to	1
4.	Limestone, in thin layers	4
	Limestone, fossiliferous	
	Limestone, yellowish, soft, evenly bedded, in layers ranging	
	up to six or eight inches in thickness	5
1.	Limestone, heavy beds, not fossiliferous, exposed at base of	
	quarry	

Farther south more extensive sections are shown. At Littleton extensive natural sections aggregating seventy feet, may be seen both above and below the dam. Here is one of the classic sections in the county, but it is of little economic importance. Only the uppermost beds have been quarried, two small quarries having been opened north and northwest of town on top of the bluffs. The beds worked consist of a yellow, earthy limestone, occurring in even layers varying from two to eight inches in thickness. Nearly twenty feet is exposed in the quarry face.

At Jesup there are two quarries, one on each side of the correction line road, one-half mile southeast of town. The north quarry shows the following section:

JESUP SECTION.

6.	Black loam	геет, 1-2
	Limestone, yellow, broken and decayed, more or less dis-	
	turbed	2-3
4.	Limestone, yellowish, not very fossiliferous, affords some	
	good quarry stone	5
3.	Limestone, soft, easily affected by the weather	2
2 .	Limestone containing numerous stromatoporoids and true	
	corals. Some fair building stone	6
1.	Limestone, fissile, with few fossils	3

The strata dip slightly toward the east and are somewhat contorted. At the quarry south of the road the upper beds are worked and dip slightly to the south. The beds quarried at Quasqueton are very similar to those exposed at this point.

Several small quarries have been opened along Lime creek in the vicinity of Brandon and for several miles to the northeast. Just south of Brandon near the north line of section 34 the following section is exposed:

BUTLER COUNTY.

BRANDON SECTION.

		FEET.
4.	Limestone, soft, grading up into yellow shale, which carries	
	silicified brachiopod individuals	8
3.	Coral reef consisting of Acervularia, Favosites, Ptycho-	
	phyllum and other corals	1
2.	Linuestone, evenly bedded, with few fossils or none	4
1.	Limestone, regularly bedded, and capable of being quarried,	
	in layers from two to 6 inches in thickness, the thinner beds	
	serving well as flagging	4

While the Devonian is capable of supplying an indefinite amount of fairly good structural material, but little quarrying has been done, and that for local use only.

LIME.

Formerly lime was produced at several points; notably at Independence and Quasqueton from the Devonian limestone and in section 19 of Madison township, where the Niagara limestone was used. No lime was produced during 1906.

BUTLER COUNTY.

The Devonian is believed to immediately underlie the drift over nearly, if not all of the county. Stone crops appear along the principal streams at numerous points, especially along Shell Rock river and its immediate tributaries. Outcrops may be noticed along the Illinois Central between Ackley and Austinville; along the Northwestern between Kesley and Dumont; along the Great Western between Dumont and Bristow, and from near Clarksville to Shell Rock and beyond.

Between Dumont and Bristow some quarrying has been done. The stone may be seen in street crossings and foundations in both Dumont and Bristow. The beds range from six to ten inches in thickness and can be taken out in almost any length and width. All of the stone is hard and compact and splendidly adapted to crushed stone purposes. The quarries are not in operation at present.

Along the Shell Rock river small openings appear in the bluff on the east side of the river and a small quarry is being operated about three and one-half miles northwest of Clarksville. The section exposed in the pit is as follows:

- 1. Limestone, white to gray, hard, brittle, evenly bedded, compact to lithographic; certain of the layers show fossils in weathered surfaces but these are firmly bedded and do not show in fresh fractures, exposed.....

7




FIG. 23-Schrader quarry, Clarksville, Butler county, Iowa, showing the flaggy, lithographic facies of the Cedar Valley.

The beds exposed here are very similar to those which are exposed at Marble Rock in Floyd county and correspond to the two lower members in the section at that place. Equivalent beds are, however, somewhat thinner and the shaly partings are rather more pronounced, perhaps due to more advanced weathering. The brecciated layer near the top of the white limestone is equally as prominent as in the Marble Rock section. A similar sequence may be made out in the openings near Greene. Small quarries have been opened near Shell Rock. Both white limestone and the dolomitic layers have been used quite generally throughout the eastern portion of the county for foundation purposes and formerly for the walls of some of the less im-

portant buildings. Both, when properly selected, give good service and appear to be fairly durable.

The limestone has also been used for flagging; blocks six to ten inches in thickness and of almost any dimensions in length and breadth can be obtained quite readily. The white limestone throughout is very hard and compact and admirably adapted for crushed stone purposes. The stone can be obtained at several places without much stripping but as yet the industry can scarcely be said to have been started.

Lime in small amount was produced formerly at several places but no lime has been burned for many years.

CEDAR COUNTY.

Beds of Devonian age cover a large triangular area over the southwest fourth of the county and numerous outcrops are to be seen along the Cedar river and its more important tributaries, Rock and Sugar creeks, often showing the Niagara beds below. Notwithstanding the availability and large areal distribution of these beds they are over-shadowed in importance by the Niagara and are of local importance only. The only producers are small quarries on the west bank of the Cedar in Iowa township near the Muscatine county line. The quarry section is given below.

		FEET.
4.	Limestone, hard, compact, gray and buff, mottled, in layers	
	from 2 to 4 inches thick, overlain with red geest	11
3.	Limestone, shaly, yellow	4
2.	Limestone, yellowish drab, splitting into irregular layers,	
	from 2 to 6 inches thick	3
1.	Limestone, tough, hard, gray, evenly bedded, resistant to	
	weathering, in two or three layers	31

About thirty-five feet above the base of the hill layers of a comparatively barren limestone have been opened up. In the five feet here exposed no fragments large enough to identify were found. The stone is yellow, breaking up into chipstone.

No lime of any consequence is now made from Devonian rocks in Cedar county.

CERRO GORDO COUNTY.

Beds of Devonian age are believed to occur immediately beneath the drift over the entire county, with the exception of a triangular area in the southwest corner. Two distinct substages may be readily recognized, the lower beds, which are prevailingly calcareous or dolomitic and highly indurated, often sub-crystalline, and an upper series which is made up of shales and marls with occasional indurated ledges. The first belongs to the Cedar Valley stage of the Devonian, of which the upper portion only is represented in the county, while the latter belongs to the Lime Creek shales of the Upper Devonian series. The principal outcrops of the Cedar Valley limestones occur along Lime creek and the Shell Rock river and their immediate tributaries. All of the quarries in the county which are of more than local significance are developed in this stage. From an economic standpoint the Cedar Valley beds may be separated into four groups more or less readily recognized. The sequence is as follows, from top downwards:

FEE	T .

4.	Limestone, exceedingly variable in texture, structure, and	
	composition, ranging from a granular, sub-crystalline dolo-	
	mite, through magnesian limestone and argillaceous lime-	
	stone, to pure limestone. The beds thicken and thin out in	
	short distances. In places lamellar stromatoporoids are	
	present in lower beds	25 +
3.	Limestone, a well-marked reef of nodular or spheroidal	
	Stromotoporas, characteristically developed in sections in	
	and about Mason City 8 to	10
2.	Limestone, white to light gray, hard and compact, brittle,	
	breaks with a conchoidal fracture, evenly bedded, non-	
	fossiliferous; in layers up to two feet in thickness, about	15
1.	Dolomite, brown, sub-crystalline, granular; generally in regular	
	beds and but slightly porous or vesicular; thickness of	
	individual layers and aggregate thickness variable. Earthy	
	to calcarcous and variable in composition below	20 +

Numbers 1 and 2 afford all the stone used for dimension purposes. Number 3 is used for lime and is suitable for crushed stone. The principal quarries are located in the vicinity of Mason City.



CERRO GORDO COUNTY.

PLATE XLVI-Kuppinger quarry, Mason City, Cerro Gordo county, Jowa, showing the dolomite below, compact white limestone in the middle and the Stromatopora near the top of the section; an average section for the district.

THE KUPPINGER QUARRY.

The Kuppinger quarry, located on the east bank of Lime creek, between the bridge and the mill dam, in the northeastern part of Mason City, gives the following section:

		FEET.
7.	Residual clay and drift	4
6.	Somewhat regularly bedded stromatoporoid limestone	3
5.	Reef of stromatoporoids consisting largely of spheroidal	
	coralla with concentric, laminated structure; some of the	
	coralla are more than a foot in diameter. Weathers into	
	spheroidal masses. Bedding obscure	5
4.	White or gravish, fine-grained limestone, breaking with	
	conchoidal fracture, very compact; ledges ranging from a	
	few inches to more than two feet in thickness. No traces	
	of fossils, or traces few and very obscure	14
3.	Bluish limestone, flexuous and unevenly bedded	2
2.	Hard, crystalline, gravish dolomite, with occasional streaks	
	of brown and red. In weathered portions of this member,	
	the crystals of dolomite are in places very loosely cemented	
	and the rock has the appearance of a friable sandstone.	
	Some beds are vesicular, owing to the solution and removal	
	of fossils. The cavities, however, are lined with crystals to	
	such an extent as to obliterate all evidence of generic or	
	specific characters. Ledges varying from 6 to 36 inches in	
	thickness	8
1.	From floor of quarry to level of stream, covered with talus	2

The bluff slopes some fifteen feet higher than the quarry face, and is apparently supported by indurated rock. The lamellar stromatoporoids appear in detached blocks. Numbers 2 and 4 are the beds most prized for structural purposes. At the present time, the quarry is worked only intermittently, and, then in a small way. But little labor saving machinery has been installed.

Openings have been made in the bluff up stream from the Kuppinger quarry, but no new beds are exposed. The beds exposed in the quarry of the Mason City Lime and Cement Company are essentially a repetition of the above.

At Parker's Mill on Willow creek, the following natural section is exposed:

PARKER'S MILL SECTION.

6.	Stromatopora reef, equivalent of No. 5 of the Kuppinger	FEET.
	quarry	4
5.	White limestone, somewhat split up by weathering	14

		FEET.
4.	Evenly bedded dolomite, in ledges varying from 3 to 30 inches	
	in thickness	
3.	Impure dolomite, breaking irregularly by exposure to weather,	
	and containing many cavities lined with crystals of calcite.	$2\frac{1}{2}$
2 .	Crumbling, calcareous, granular bed, light gray in color,	
	with many nodular and branching stromatopores, some	
	favosites and beautiful coralla of Pachyphyllum woodmani	1
1.	Argillaceous limestone, dark drab in color, homogeneous, but	
	breaking up on exposure to frost	2

Numbers 1, 2 and 3 appear to be lower in the series than 1 in the Kuppinger quarry.

Several companies have opened quarries north of the city. Among others are the Belden Stone Company, the Mason City Quarry Company, and the Mason City Stone Company. The last named company has recently sold out to the Northwestern States Portland Cement Company.

The sequence of beds exposed in the quarries of the Belden Stone Company is given in the following section. These quarries are located in the southeast quarter of the northwest quarter of section 27, Lime Creek township.

BELDEN STONE COMPANY SECTION.

		FEET.
7.	Soil and residual clay from a few inches to	$2\frac{1}{2}$
6.	White or grayish limestone, shattered into small pieces; re-	
	moved as part of the stripping	3
5.	White limestone in thin layers	3
4.	White limestone in layers from 24 to 10 inches in thickness,	
	good building stone	4
3.	Evenly bedded dolomite, suitable for heavy walls or for	
	cutting into caps and sills; in three ledges 21, 10 and 11	
	inches respectively in thickness	$3\frac{1}{2}$
2.	"Blue cap," a bed that quarries out in shapeless, worthless	
	blocks, in two ledges; an impure dolomite	3
1.	Brown, bluish and gray dolomite in eight ledges, varying	
	from 4 to 13 inches in thickness	5불

The white limestone here having less overburden is more weathered, which finds expression in its being more thinly bedded and fractured.

The beds developed by the Mason City Stone Company consist of an aggregate of nearly twenty feet of dolomite and rather more than ten feet of the white limestone. In all of these quarries the dolomite occurs in layers of good thickness and is of excellent quality. It usually presents a more or less rough surface owing to the sub-crystalline, granular texture, and is known commercially as "Mason City sandstone." East of Mason City, the white limestone becomes much less important. A short distance below the wagon bridge at Portland, the following beds may be observed:

PORTLAND SECTION.

		FEET.
6.	Soil and wash up to	3
5.	Dolomite, coarsely granular, in thin layers	3
4.	Limestone, white with laminar Stromatoporas	2
3.	Limestone, the spheroidal Stromatopora reef, but more	
	evidently stratified than at Mason City	
2.	Limestone, white, evenly bedded	3
1.	Dolomite, in heavy heds	13

Up the river toward the mill, dolomitized beds higher in the series may be viewed. Numbers 1 to 4 may be correlated readily with the Mason City sections. The beds dip at a low angle down stream, and almost wholly disappear some two miles below the bridge. The "Clay Banks," beginning on the northwest quarter of section 35, present an abrupt escarpment facing the creek, and rest on the variable beds of the Cedar Valley stage which appear in the channel of the creek. While the Lime Creek shales which constitute the "clay banks" contain occasional hard ledges, they are not of sufficient importance in that connection to merit description. They will be discussed later as a possible source of Portland cement materials.

Above Mason City, the Cedar Valley limestone presents an almost continuous section along Lime creek to Fertile in Worth county. The beds display many local undulations and the usual variations in composition and texture. As a rule the beds are lower, and the main dolomite quarried in Mason City and vicinity is not well exposed. The white limestone thins materially and is oftentimes below the water line. No important quarries have been opened, although much stone has been taken out for local use.

Along the Shell Rock river the white limestone and heavy dolomite are the chief terranes exposed. Occasional very limited exposures of the beds above and below may be seen. Outcrops of the various beds appear at short intervals from Foster's mill above Plymouth to the Floyd county line. The beds as a rule are more profoundly folded than their equivalents along Lime creek. In the vicinity of Plymouth dolomitic beds prevail and are quarried to some extent. They are supposed to be the equivalents of the dolomite in the Portland section above the stromatoporoid zones. The beds rise down stream. At Rock Falls beds much lower in the series appear. Below the wagon bridge, the following section is exposed:

FEET.

1-3
16
ar
3
3
l

The lower beds in the above section are almost identical with those exposed in the Parker's Mill section in Mason City. Numbers 1 to 3 are better seen in Vermilya's bluff on the northeast quarter of section 35 in Falls township, where they show a maximum exposure of forty feet. The lower twenty feet show no definite bedding planes and the rock breaks up into angular pieces by weathering. While the beds are more or less continuously exposed for some distance, no new phases are shown within the confines of the county. While quarries might be opened at almost any point, none worthy of individual mention are in operation.

LIME CREEK SHALES.

While the Lime Creek shales as developed in Cerro Gordo county comprise essentially clay shales and marls, occasional indurated ledges are present, especially in the upper member or Owen beds. These hard layers are quarried at several points in Portland, Owen, Geneseo and Dougherty townships. The stone developed is usually a rather soft, yellow, earthy dolomite of fair to poor quality, and is of local importance only.

The shales and marls promise to be of far greater importance in the manufacture of Portland cement. The most important section exposed in the county may be viewed on section 35 in Portland township, facing a convex bend in Lime creek and con-

tinuing a distance of about a mile. The beds exposed are as follows:

CLAY BANK SECTION.

FEET,

6.	Soil and drift, almost a neglectable quantity	
5.	Shale, calcareous or marl; in some places indurated layers	
	appear	3
4.	Cap rock, variable in thickness	1
3.	Marl, highly fossiliferous; containing occasional hard bands	20
2.	Shale, non-fossiliferous, weathered yellow	10
1.	Shale, bluish gray to blue and becoming highly plastic on	
	weathering; non-fossiliferous	40

A hard compact limestone outcrops in the creek and forms the floor upon which the above section rests.

Samples selected from this section were analyzed; the results are given in the table below, the numbers corresponding to the numbers in the section. Three samples were selected from the marl comprising number 3 in the section, of which 3a was taken from the indurated layers.

Analysis of clay shales and marls from the "Clay Banks" near Portland, Cerro Gordo county.

	No. 1	No. 2	No. 3	No. 3a	No. 3b	No. 4	No. 5
Moisture	1.21	1.00	0.73	0.35	0.75	0.68	0.93
Combined water	3.29	0.76	2.72	0.17	3.67	2.44	2.04
Silica	49.93	50.15	20.26	5.36	20.82	7.59	27.26
Alumina	20.23	19.68	11.28	3.79	11.55	5.62	19.15
Ferric oxide	4.32	4.08	2.76	1.20	2.76	1.56	4.32
Lime	6.70	9.78	31.42	48.18	30.01	44.34	16.47
Magnesia	2.79	2.26	3.44	2.70	4.01	3.22	2.23
Sulphur trioxide Soda	1.14	1.18	2.09	1.02	1.19	0.51	1.11
Soda	2.17	1.03	0.50	0.27	. 0.72	0.29	1.55
Potash		1.62	1.09	0.46	1.41	0.48	2.20
Carbon dioxide	6.05	8.54	23.56	35.73	23.05	33.39	12.59

J. B. WEEMS, Analyst.

The stripping is of variable thickness but usually unimportant. The marly beds 3 to 3 b have almost the proper composition for a Portland cement and merit more attention than has been given them. The above section is about equally distant from the Iowa-Dakota division of the Chicago, Milwaukee & Saint Paul and the Fox Lake division of the Chicago and Northwestern railways.

At Mason City, the shales and marls appear some distance to the south and west of Lime creek while there is an almost continuous section of limestone along Willow, Calamus and Lime creeks.

The shales and marls are exposed south and west of the city. Immediately west of the fair grounds, along a small creek, the following section is exposed:

		FEET.
2.	Marl, weathered yellow	12
	Shale clay, blue-gray, becoming very plastic when weathered,	
	exposed	20

The shales are known to attain a thickness of some forty feet southwest of the city in the pits of the brick companies. Analyses were made of all of the members in the above sections and the results are given below.

	1	2	3	4	5	6
Silica	35.23	54.56	51,95	0.72	0.63	54.64
Alumina) Ferric oxide (21.09	30.62	$\begin{cases} 18.34 \\ 7.56 \end{cases}$	0.91	0.71	$\{ 14.62 \\ 6.45 \}$
Calcium carbonate	32.84	4.10	4.14*	94.22	97.48	9.21
Magnesium carbonate	3.94	2.13	3.261	1.32	0.99	6.09
Alkalies as K ₂ O		2.32	4.12			5.89
Sulphur trioxide	3.11	2.30	2.76	0.98		
Combined water	4.26	4.19	7.49*	2.46		3.74
Moisture	0.12	0.30	0.42	0.05	0.51	0.83

* Combined water and carbon dioxide. † These percentages are of oxides instead of carbonates.

1. Marl from exposure west of fair grounds.

- L. G. MICHAEL, Analyst. 2. Shale from exposure west of fair grounds.
- L. G. MICHAEL, Analyst. Shale from pit of American Brick and Tile Company. 3.
 - J. B. WEEMS, Analyst.
- Stromatopora limestone, quarry of Mason City Lime & Cement 4. Company.

L. G. MICHAEL, Analyst.

5. Mason City White Limestone, quarry of Mason City Lime & Cement Company.

A. O. ANDERSON, Analyst.

6. Shale from pit of Mason City Brick and Tile Company. G. E. PATRICK, Analyst.

CHICKASAW COUNTY.

The marls and shales are known to extend over a large area and are easily reached, as there is but little cover over them.

They can be traced with little interruption from the exposures west of the fair grounds in Cerro Gordo county to several miles south of Rockford in Floyd county.

All of the shales are calcareous and grade insensibly into marls.

CHICKASAW COUNTY.

The Devonian limestones are believed to comprise the surface country rock over the entire county, with the chief sections exposed along the most important streams, especially in the western tier of townships. According to Professor Calvin, the beds are more or less magnesian throughout the entire series exposed, some of the beds being so completely dolomitized as to resemble certain phases of the Niagara limestone in Delaware and Dubuque counties. The predominating facies is a soft,



FIG. 24-Quarry in cherty dolomitic beds at the *Gypidula comis* horizon a short distance above the bridge at Chickasaw

earthy to granular, non-crystalline limestone, oftentimes cavernous. Crystalline calcite geodes are not uncommon. Rough stone for local use only has been taken out from time to time at numerous points in the county, and lime has been burned on a small scale until recently, in the vicinity of Chickasaw.

The section located near the wagon bridge in Chickasaw shows twenty-five feet of heavy bedded dolomite, which is much broken toward the surface on acount of weathering. Lower down the beds are intersected by numerous joints. A large amount of chert in streaks and bands is a striking feature of this section, and one very unusual in the Devonian.

A section which occurs about one mile north of Chickasaw, illustrates a flaggy facies of the Devonian. The stone as usual is highly magnesian and occurs in thin, even layers, varying from two to six inches in thickness. There are numerous calcite lined caverns and some very perfect calcareous geodes present.

A fairly representative section showing the variable character of the Devonian beds as developed in the county, is exposed in the southeast quarter of section 3, Deerfield township. The sequence is as follows:

		FEET.
7.	Loam and drift	2
6.	Limestone, thin-bedded, earthy and badly weathered	3
5.	Limestone, hard ledge; drab colored, purer and more crystal- line than 4 and 6	7
4.	Limestone, thin-bedded; becomes marly and concretionary	
	on weathering	2
3.	Shale, arenaceous, yellow and plainly laminated	1
2.	Limestone, hard, dark gray, layers six to ten inches in thick-	
	ness and now forms floor of the quarry	2
1.	Limestone, hard, not now exposed, but was quarried	
	formerly	3

It is evident from a casual inspection of the above section that the overburden of drift and worthless material is practically prohibitive. While certain ledges at numerous other points yield excellent structural material and stone of suitable composition for a good quality of lime, the high proportion of waste which must be handled makes a large production improbable.

FAYETTE COUNTY.

Inducated rocks of the Devonian immediately underlie the drift over the middle and western portions of the county, con-

stituting one-half of its superficial area. Outcrops are limited to the immediate vicinity of the streams on account of the great thickness of the drift, especially over the west portion of the county.

Quarries have been opened at a number of points, notably in the town of Fayette, in the northwestern corner of Windsor township, near the towns of Alpha and Waucoma in Eden township and near Fairbank and Maynard in Oran and Harlan townships respectively. The quarries are of small capacity and supply only the local demand.

The Westfield bridge section, which is located on the northeast quarter of section 29 in Westfield township, is one of the most extensive Devonian sections in the county and shows the Devonian contact with the Niagara. The sequence of beds is as follows:

		FEET.
9.	Limestone, much weathered, in thin fragments, fossiliferous.	1
8.	Limestone, yellow, impure, fine-grained; in layers two to six	
	or eight inches in thickness	$5\frac{1}{2}$
7.	Limestone, yellow, impure, in three heavy beds	7
6.	Limestone, yellowish gray, rather massive, less magnesian	
	than number 7 above and somewhat broken	8
5.	Limestone, argillaceous, light colored, consisting of brecciated	
	material in which small limestone iragments are imbedded	
	in a clayey shale matrix	7
4.		
	colored cementing material	10
3.	Limestone, yellowish gray, very fine-grained; weathers into	10
э.	thin fragments	11
2.	Limestone, yellow, magnesian, in two ledges, the upper dense,	11
2.	rather fine-grained, one foot thick, and the lower softer,	
	vesicular, two feet in thickness	3
1.	Limestone, yellowish, magnesian, heavily bedded, cavernous,	0
χ.	cherty and fossiliferous	22

In the above section numbers 1 and 2 belong to the Niagara. The balance of the section belongs to the Devonian. The upper beds only are quarried in and about Fayette and their equivalents are quarried near Fairbank and Maynard, but at the latter localities the beds have become much less magnesian and as a consequence do not afford as durable structural material as the same layers at Fayette. In the northwest quarter of section 6, Windsor township, the following beds are available:

c	Timetan milan	FEET.
б.	Limestone, residual	1
5.	Limestone, magnesian, yellow, in layers two to six inches in thickness. The layers are much shattered	6
4.	Limestone, yellow, fine-grained, earthy, in layers six inches to two feet in thickness; somewhat nodular	3+
3.	Limestone, yellow, impure, resembling number 4; in layers eight to thirty inches in thickness, somewhat fossiliferous	6
2.	Limestone, yellowish gray, in rather indistinct layers which are checked by numerous joints, fossiliferous	0
1.	Shale, light colored, containing occasional fragments of lime- stone. Shale fragments become more abundant in lower	0
	parts; talus covered to bed of stream	7

Similar sections appear at other points in the neighborhood. Beds higher in the series than those in Windsor township are quarried in the town of Fairbank in the southwest corner of the county. The quarry section is as follows:

THE ROP

		L L L L .
5.	Soil, drift and residual materials	5
4.	Limestone, yellow, much decayed, in thin layers, fossiliferous	$2\frac{1}{2}$
3.	Limestone, hard, gray, in thin layers, fossiliferons	2
2.	Limestone, yellowish gray in rather even layers with oc- casional bands of shaly material; showing numerous spots of concentrically arranged lines of iron stains; fossiliferous.	6
L.	Limestone, gray, massive, containing numerous geodes of calcite and bearing but few fossils	3

Other quarries have been opened in the neighborhood but developed nothing new. The quarries in the vicinity of Maynard are less extensive than those at Fairbank and show no new phases.

FLOYD COUNTY.

The Devonian limestone and shales form the country rock over the entire county so far as known at this time. Numerous outcrops appear along the Shell Rock river, Floyd creek, the Cedar river and the Little Cedar river. Outcrops of the Lime Creek shales are confined to Rockford and vicinity, while all of the limestones belong to the Cedar Valley stage. The limestones are prevailingly hard, white, compact, often lithographic, evenly bedded and almost pure calcium carbonate. They are often associated with or interbedded with magnesian or dolomitic layers.

FLOYD COUNTY.




PLATE XLVII.-a. City quarry, Charles City, Floyd county, Iowa.
b. Shell Rock river, Nora Springs, Floyd county, Iowa.
c. Floyd quarry section.

Along the Shell Rock river, sections at Nora Springs, Rockford and Marble Rock give the range of beds which may be observed. At Nora Springs the following beds appear in the bluff at the foundry about one hundred and fifty yards up stream from the Milwaukee railway bridge.

7.	Soil and drift of variable thickness	FEET. 1-4
6.	Limestone, coralline zone, colonies very much flattened, bed- ding planes not very distinct	6
5.	Limestone, buff to gray-buff, otherwise similar to number 4; bedding planes rather more apparent	4
4.		3+
3.	Limestone, spheroidal Stromatopora zone; appears to be decidedly concretionary where weathered, spheroids up to 10 inches, horizontal diameter somewhat the larger	8
2.	Limestone, gray-buff, evenly bedded, compact to somewhat earthy fracture, less brittle than 1, grades upward into white limestone	2
1.	Limestone, white, apparently brecciated; bedding planes not well defined, compact and brittle, exposed at this point	4
	above low water	6

Just below the mill, some three-eighths of a mile farther up stream, several small quarries have been opened. The same beds are exposed but show considerable variations, especially in bedding. All of the beds up to number 4 are massive. Number 2 appears as a single ledge, in places. Although the spheroidal masses can be seen, number 4 takes on a somewhat shaly character and is thicker than at the foundry. In places, however, this member appears as a single massive ledge. The beds all dip up stream. The stone derived from these beds is used quite generally throughout the town and adjoining country.

At Rockford, beds higher in the series appear and only the uppermost member of the Cedar Valley limestone appears in the low escarpment along the river. Back from the river the Lime Creek shales appear. While the actual contact between the Cedar Valley and the Lime Creek was not seen, the section which can be viewed along the river and in the pit of the Cream City Brick and Tile Company is as follows:

ROCKFORD SECTION.

		FEET.
10.	Soil and drift, variable in thickness	0-2
9.	Marl, blue-gray, oxidizes to a yellowish color, highly fossili- ferous	12+
8.	Clay-shale, gray-blue, slightly gritty and more pervious than beds below	15
7.	Iron-stained zone, containing concretions; of variable thick-	
	ness6 inches to	2
6.	Clay-shale, similar to number 5	6
5.	Shale, gray-blue, slightly gritty	12
4.	Limestone, shaly, exposed but thickness not determined	
3.	Limestone, white, similar to uppermost beds along the river	
	at Nora Springs; coralline, thinly bedded	12
2.	Dolomite, or dolomitic linestone, brown and porous	3
1.	Limestone, gray-blue, in medium heavy ledges, exposed	4

The marls and shales continue more or less uninterruptedly to the "Clay Banks" south of Portland in Cerro Gordo county and can be traced southward from Rockford two or three miles. They are not known to occur in any considerable quantity north and east of Lime creek or the Shell Rock river. The marl is used to some extent for road work and appears to cement well. The lower limestone beds have been quarried in a small way but are too near the water level in the river to permit their extensive development.

At Marble Rock a number of quarries have been opened and are operated at the present time. About three-fourths of a mile above the wagon bridge a quarry has been opened on the east side of Shell Rock river and presents the following beds:

	MARBLE ROCK SECTION.	FEET.
5.	Soil and drift	1-4
4.	Limestone, white, with spheroidal Stromatopora, hard and brittle, beds heavy where unweathered; becomes cavernous in part and the middle portion is brecciated, exposed1	0-12
3.	Limestone, magnesian or dolomitic, much weathered and stained in places, yellowish brown, evenly bedded, ledges shaly in part	8
2.	Limestone, dolomitic, shaly, iron-stained	2
1.	Limestone, white, the details are as follows	
	10 inch ledge, lithographic.	
	10 inch ledge, brecciated.	
	Two 10 inch ledges, separated by shaly parting.	
	10 and 12 inch ledges, lithographic in character.	
	20 to 24 inch ledge almost lithographic.	
	14 inch and 18 inch ledges, separated by shaly parting,	
	hard, compact.	
	Total	. 9

337




PLATE XLVIII.-a. Old lime quarry above Marble Rock, Floyd county, Iowa, showing Stromatopora zone and brecciated zone.
b. Marble Rock quarry showing evenly bedded, lithographic beds below, and Stromatopora and brecciated zone above.

FLOYD COUNTY.

The ledges in number 1 constitute a compact, hard, brittle limestone almost lithographic throughout, with the exception of the ledge next to the top of the series, which is distinctly brecciated. All of the layers are evenly bedded and all but the third and fourth layers are separated by shaly or marly partings, thus facilitating quarrying by very simple methods. All of the lower limestone beds show good ability to resist weathering influences. The lower limestone beds are most highly prized for quarry purposes although the dolomitic beds, when not too much weathered, are also used. Both the upper and lower limestones are well adapted for crushed stone products. Old quarries were opened in the upper limestone, which was also burned for lime. The remains of an old pot kiln may still be seen in the immediate neighborhood.

Along the Cedar river and its immediate tributaries an abundance of indurated rock is available, often with very little overburden. The principal quarries are located at Lithographic City, Floyd and Charles City. The Interstate Development Company has made extensive openings at Lithographic City and is planning to operate its property on a large scale in the near future. Two quarries have been opened. The beds exposed are as follows:

LITHOGRAPHIC CITY SECTION.*

		FEET.
11.	Soil and drift	1
10.	Limestone, lithographic	5
9.	Limestone, yellow-gray, friable, coarsely granular and thin- bedded	1 2
8.	Limestone, dense, compact, buff to grayish white, thin- bedded	31
7.	Limestone, lithographic, shattered and unevenly bedded, brown, variegated	1
6.	Clay parting	$\frac{1}{d}$
5.	Limestone, compact	1분
4.	Clay parting	$\frac{1}{6}$
3.	Limestone, buff to pink, lithographic	$1\frac{1}{2}$
2.	Limestone, gray, sub-crystalline	ł
1.	Limestone, lithographic, dense, exposed	3

-339

An average sample was selected from the above section and analyzed. The analysis is given herewith:

Calcium carbonate	92.85
Magnesium carbonate	5.31
Iron and alumina	0.80
Insoluble	1.60
A. O. ANDERSON, Analyst.	

The magnesia percentage can undoubtedly be lowered by the elimination of number 9 in the above section which appears to be strongly dolomitic.

A large number of specimens have been selected from the various beds in the quarry and polished. Enough has been done to demonstrate thoroughly the superior quality of certain of the layers for lithographic purposes. It has also been demonstrated that the lithographic stone can be obtained in large slabs practically free from fractures, calcite balls, clay seams and other imperfections. Other beds take a good polish and are of a pleasing color. They can be quarried in blocks of almost any lateral dimensions and will undoubtedly find a ready market. The waste from the quarries would make an excellent grade of crushed stone. A large area is available with almost no overburden. A short line of railway has been surveyed and the company contemplates building in at an early date.

At Floyd, extensive quarrying has been done through a period of many years. A quarry just north of town along the main roadway shows the following beds:

FEET.

8.	Drift and soil up to	4
	Limestone, brown, dolomitic	8
6.	Limestone, white to gray, compact, brittle	3
5.	Limestone, sub-crystalline, sugary, gray to brownish, appar- ently dolomitic	4
4.	Limestone, gray-white, blue above, compact, weathers con- cretionary	3
3.	Limestone, blue-gray, shaly above	4
2.	Limestone, brown, vesicular, dolomitic	1
1.	Limestone, compact, exposed	3

Many of the older buildings and nearly all foundations in the town attest the popularity of the stone for structural purposes.

Charles City is the chief quarry center in the county. Of the numerous quarries which have been opened and operated from time to time, a large quarry located in the southwestern part of town may be taken as a fair average. The beds developed are as follows:

CHARLES CITY SECTION.

4.	Soil, drift, and terrace materials, the latter constituting the larger portion of the overburden	4-8
3.	Limestone, ledge persistent	1 - 2
2.	Limestone, magnesian, light brown, vesicular and sub- crystalline, less evenly bedded than number 1, concre-	
	tionary in part	5–6
1.	Limestone, gray, weathers white, compact and brittle; evenly bedded, but beds undulating; comparatively free from	
	flaws and remarkably uniform, exposed	8

The layers in number 1 are separated by thin clay partings which greatly facilitate quarrying operations. According to Mr. C. L. Webster, the stromatoporoid zones lie from fifteen to twenty feet below the base of the quarry. Number 1 in the above section is the chief quarry rock and has been used extensively in Charles City and the adjacent country. The M. E. Church and First National Bank buildings are among the more important structures constructed from local materials; the former bearing the date of 1854. Both are in good repair and the stone appears to possess excellent weathering qualities. The Charles City Marble Company owned and operated the quarry. This company also attempted to cut and polish the stromatoporoids for ornamental work but with indifferent success as a commercial venture, although some very handsome pieces were turned out.

South of Charles City, quarries have been opened at several points. On the south half of section 20, township 95 north, range XV west, east of the wagon road and north of a small creek, the following layers may be seen:

		FEET.
11.	Soil and drift, thin, up to	1
10.	Limestone, light colored, magnesian, shattered and fossilif-	
	erous	1
9.	Limestone, nodular, containing many stromatoporoids,	
	badly broken, fossiliferous	4]

341

FEET

		FEET
8.	Dolomite, brown	16
7.	Limestone, lithographic, thinly bedded, where weathered, separating into thin plates	11
6.	Limestone, compact, brown, becomes thinly bedded below	
	in weathering	2
5.	Limestone, impure, earthy, forming a re-entrant in cliff face and breaking down, on weathering, to a yellow, clayey	
	mixture	*
4.	Limestone, thinly bedded and light brown to bluish in color;	
	laminæ separated by bands of weathered clayey residue	$2\frac{1}{2}$
3.	Talus slope	7
2.	Limestone, ledges similar to number 4, but heavier and firmer, with fewer clay partings and deeper brown in	
	color	10
1.	Talus slope to creek bed	4

Some quarrying was done formerly at this point. An abundance of material is easily available and under very light overburden.

In the southeastern portion of the county some quarrying has been done. The most important opening, the Allen quarry, two and three-fourths miles northwest of Nashua, is given herewith:

		FEET.
3.	Drift and soil of indefinite thickness.	
2.	Limestone, in thin beds, varying from one to five inches in	
	thickness, some layers soft and granular, others hard and	
•	fine-grained	8
1.	Limestone, consisting of the following ledges from the	
	hottom upward : eighteen inch, twelve inch, fourteen inch,	
	eight inch and five six inch ledges respectively	7
uho.	hattam ladra afforda stona suitable for bridge we	wlz whi

The bottom ledge affords stone suitable for bridge work while several of the other ledges yield satisfactory building stone.

Some lime burning was done in Floyd county, as in the case of nearly every other limestone producing county in the state, but no lime has been produced during recent years.

FRANKLIN COUNTY.

The Owen beds of the Lime Creek stage outcrop at various points along the east side of the West Fork of the Cedar river in the northeast corner of Ross and throughout its course in West Fork township. In section 7, West Fork township, a small quarry has been opened, from which some rock has been removed. These beds furnish a supply of building material which has been utilized locally at many points. It is seldom, however, that the stone is sufficiently coherent to permit of any extended use for structural work.

The quarry opening just north of the road along the south side of section 7, West Fork township, affords the following section:

2.	Shale, yellow, magnesian, with chert nodules and, near the	
	base, interbedded, sub-crystalline limestone, apparently	
	dolomite. In places, definite bands of chert permeated	
:	with brachiopod impressions, Spirifer whitneyi most abun-	
	dant	31
1.	Dolomite, brown, thinly bedded, fossiliferous, partially cry-	
	stalline; much shattered at top and badly rifted throughout,	
	exposed	7

Only the lower bed can be used, and this on account of its coarsely granular and partially weathered condition, is not a durable material. It has been used to a limited extent for sidewalk flagging, and in walls, where it is fairly satisfactory.

HOWARD COUNTY.

Outside of two small areas marking the extensions of Ordovician beds which have been uncovered by the streams into Vernon Springs and across Albion township into Forest City township, the Devonian covers the entire county. The Devonian beds are accessible at numerous points and have been quarried principally at Vernon Springs and vicinity, Cresco, Lime Springs and vicinity, Chester, Elma and in section 33 in Saratoga township. The lowest beds developed may be viewed in the quarry located on the northeast corner of section 14 in Forest City township. The principal quarry rock consists of a massive, rough, rather soft, non-crystalline, vesicular dolomite. The quarry section is as follows:

5.	Limestone, dolomitic, ledges decayed and badly broken up;	FEET.
	comparatively thinly bedded	8
4.	Dolomite, coarse, vesicular, full of fossil casts	5
3.	Dolomite, coarse, pitted like number 4	4호
2.	Limestone, dolomitic, light yellow	3
1.	Limestone, similar to 2 but softer and more granular; in four	
	beds which in places appear to be completely blended into	
	a single bed	4

343

FEET.

Similar sections may be seen at other points in Forest City and Albion townships.

Beds somewhat higher in the series have been quarried at Vernon Springs and vicinity. The Salisbury quarry, located in the southwest quarter of the southwest quarter of section 34 in Vernon Springs township may be selected as a fair sample. The section is as follows:

SALISBURY SECTION, VERNON SPRINGS.

		FEET.
5.	Black soil mixed with broken rock	1
4.	Limestone, broken, angular fragments affording an illus-	
	tration of how the stone yields to frost and weather	4
3.	Limestone in heavy courses of good building stone, soft, magnesian, yellow or brown in color, containing numerous spheroidal cavities lined with crystals of calcite, fossils rare	
	and represented only by casts	8
2.	Limestone, softer, more argillaceous, in three or four layers, calcite lined cavities numerous	3
1.	Limestone, more solid and purer, in courses from one to three feet in thickness, fossil shells preserved	7

The most important quarry in the county is operated by John Hallman and is located in the northwestern part of the city of Cresco. The quarry pit shows the following beds:

			FEET.
4	1.	Drift and wash	1 - 4
;	3.	Limestone, in thin layers but evenly bedded and hard, mag-	
		nesian	6-8
1	2.	Limestone, blue-gray, hard and tough, in beds ranging from	
		6 to 18 inches thick; works fairly well	7-8
	1.	Limestone, dolomitic, base ledge in northwest corner of	
		quarry; weathers brownish yellow, exposed	2

Numbers 1 and 2 contain considerable crystalline calcite in stringers and balls and the entire assemblage of beds is strongly magnesian. The quarry beds appear to be much disturbed in places, such disturbance being manifested by crushed layers and slickensided surfaces. The products of the quarry include some dimension stone, rubble and ordinary range stone. The principal beds are comparatively soft and work easily.

The quarries at Forest City and Chester work beds similar to those which have been developed at Vernon Springs.

HOWARD COUNTY.




PLATE XLIX-a. City quarry about one and one-half miles north of Cresco. The product is a natural macadum.
 b. Quarry northeast of Elma showing flaggy character of beds.
 c. Haliman quarry showing principal quarry beds. Cresco, Howard county, lowa

At Elma several quarries have been opened and dolomitic limestones have been quarried, which, according to Professor Calvin, are below the beds occurring at Cresco. A quarry along the Chicago Great Western railway, north of Elma, displays the following beds:

		FEFT.
4.	Soil and drift	0 3
3.	Limestone, much weathered, bedding planes almost oblit- erated, somewhat concretionary in appearance	3-5
2.	Limestone, magnesian, stained yellowish brown where long exposed; breaks up into thin layers although apparently in	
	heavy beds	3-5
1.	Dolomite, brown, sub-crystalline and cavernous, calcitic, in heavy beds	4

Small quarries have been opened and operated from time to time at other points but none are worthy of special mention.

LIME

The Devonian limestones are prevailingly magnesian to dolomitic as developed in Howard county and are fairly free from impurities. They would undoubtedly yield an acceptable grade of lime should they be used for that purpose. In fact a good grade of lime was manufactured from the dolomitic limestone at Vernon Springs before the railways brought in limes from other counties where it could be produced more cheaply.

JOHNSON COUNTY.

Rocks of Devonian age immediately underlie the drift over more than half of the county. Numerous exposures occur along the Iowa river and its more important tributaries. The beds represented are referred to three well known sub-stages of the Devonian. The lowest belong to the brecciated stage of the Wapsipinicon and are exposed at only a few points in the northeastern portion of the county. These beds have been quarried in a small way at Solon and near Elmira. The layers are much shattered as a rule, and the blocks obtainable are rough and poorly shaped for structural purposes. The stone supplied from these beds is of local interest only.

The Cedar Valley stage is well developed and affords the largest number of outcrops. Quarries have been opened and operated at numerous points. A few, only, are given for refer-

ence. The majority of the openings are without transportation facilities but show the latent wealth of the county in structural materials. A quarry opened south of the old Terrill mill in Iowa City shows the following succession of beds:

TERRILL MILL SECTION.

		FEET.
8.	Hard, ferruginous, reddish brown sandstone of Des Moines	
	stage, Upper Carboniferous	6
7.	Limestone, whitish gray, fine-grained	8
6.	Idiostroma beds, containing as usual many massive stromato-	
	poroids and some coralla of Acervularia	15
5.	Limestone, heavy, tough ledge	4
4.	Limestone, bluish gray, weathering yellow, containing large coarse-ribbed Atrypas and the small branched, small	
	celled Cladopora found at same horizon in Eicher's quarry	8
3.	Limestone, bluish gray, in two ledges, first ledge containing	
	many crinoid stems	4
2.	Coral reef	2
1.	Limestone, bluish, with great numbers of broken, crushed, detached valves of <i>Spirifer parryanus</i> and the robust, large celled Cladopora (<i>C. iowensis</i> Owen sp.) described as	
	Striatopora rugosa by Hall	2

The coral reef bed is very persistent and constant. The beds above the reef vary considerably. In places they are hard bluish gray limestone, in other places, partly on account of weathering, they are yellow limestone and in still other localities they present the appearance of yellow calcareous shales. At the old railway quarry on the west bank of the river north of Coralville, the following beds may be seen beneath the overlying loess and drift:

CORALVILLE SECTION.

.....

5	Limestone, white	ғеет. 12
	,	10
4.	Limestone, stratum crowded with casts of <i>Straparollus</i> cyclostomus Hall	11
3.	Limestone weathering into thin fragments, containing some specimens of Idiostroma and colonies of a cylindrical Favo-	
	sites	4
2.	Limestone, gray, crowded with Idiostroma and other stro- matoporoids. This with No. 3 represents the Idiostroma	
	beds of preceding sections	8
1:	Limestone, hard, blue, containing some large coralla of Acer-	
	vularia	4

HOWARD COUNTY.

These beds were formerly worked by the Railroad Company for crushed stone. A switch was extended to the quarry and a large amount of railway ballast produced. One of the most extensive quarry sections may be observed on the east bank of the Iowa river in the northwest quarter of section 27, Newport township. The following beds below the loess and drift are exposed:

		FEET.
9.	Limestone, brown, with crinoid stems, a Cladopora related	
	to the form described by Hall as Striatopora rugosa, but	
	having the branches and polyp tubes very much smaller,	
	and a large coarsely ribbed variety of A trypa reticularis	4
8.		8
•••	Limestone, drab, granular, no fossils	0
7.	Coral reef composed chiefly of coralla of Acervularia davidsoni	1
	E. & H., but containing many coralla of Favosites and	
	Ptychophyllum	2
6.	Limestone, moderately hard bed with crinoid stems, Spirifer	
•.	parryanus, Atrypa reticularis, Favosites, Cyathophyllum,	
		11
۲	Cystiphyllum, etc	$1\frac{1}{2}$
5.	Limestone, shaly, with many small crinoid stems, Chonetes	
	scitula Hall, Spirifer parryanus Hall, Tentaculites hoyti	
	White, and Monticulipora monticola White	1호
4.	Limestone, hard ledge with many small crinoid stems, Clad-	
	opora, Ptychophyllum and some large coralla of Acervularia	2
3.	Limestone, yellow shaly bed with Atrypa, Orthis, etc	2
$\frac{0}{2}$.		13
	Limestone, yellow and gray, shaly, without fossils	10
1.	Limestone, moderately hard, intersected by a number of	
	oblique joints, light colored, laminated, with many stem	
	segments and some perfect calyces of Megistocrinus and	
	other species characteristic of the Megistocrinus fauna.	
	Megistocrinus beds.	15
	bicgiotorinus beus	10

The quarry north of the iron bridge in section 25, Jefferson township, shows some modifications of the succession of strata occurring farther down the river. The section is as follows:

	-	FEET
10.	Loess	2-10
9.	Pebbly drift, Kansan	3
8.	Limestone, decayed, with bowlders of disintegration embed-	
	ded in highly oxidized dark reddish brown residual clay	3
7.	Limestone, light colored, evenly bedded, fine-grained	10
6.	Coral breccia, composed of coralla of Acervularia, small cylin-	
	drical Favosites, a peculiar Diphyphyllum, a very elongated	
	Cyathophyllum, Idiostroma and massive stromatoporoids	5 - 8
5.	Reef of closely crowded masses of Acervularia	2
4.	Limestone, regular heavy layers of fairly good quarry stone,	
	containing coralla of Acervularia and Favosites sparsely	
	distributed	5

		FEET.
3.	Limestone, blue, in layers from 6 inches to 2 feet thick, com-	
	posed of fragments of crinoids and broken shells of brachi-	
	opods	7
2.	Shale and shaly limestone	1 b
1.	Limestone, heavy, blue, with concretions of pyrites	2

Nearly all of the beds given in the above sections supply materials suitable for foundations and rough masonry and have been so used to some extent at one time or another.

The uppermost member of the Devonian as developed in the county has been named the State Quarry Limestone by Professor Calvin, and is not known to occur in any other county in the state. The formation is assigned to the Upper Devonian and attains a thickness of forty feet, and while it has been recognized at a number of points in the county, it is typically developed at the State Quarries, or North Bend quarries, in sections 5 and 8 of Penn township. On fresh fracture the State Quarry rock is light gray in color. In texture it varies somewhat in different beds but near the middle of the formation it is composed of coarse, imperfectly comminuted fragments of brachiopod shells cemented together, the spaces being filled with interstitial calcite. The shells, or fragments of shells, making up the limestone are not embedded in a matrix but are simply piled on each other and cemented.

Near the middle of the formation the rock consists of thick ledges which, some years ago, were worked extensively. From these beds came the large limestone blocks used in the foundation of the new state capitol. Although the ledges show no definite lamination, and split as readily in one direction as another, the weathered surfaces on opposite sides of the numerous joints often show obscure signs of oblique bedding. The chief quarry ledge is five feet thick and rests on a four foot ledge which is not used. The next usable ledge in ascending order is also five feet in thickness and is separated from the first by two or three feet of talus. The fourth ledge is four feet thick and is very fine-grained. Above this the beds range from six inches to two feet in thickness; these beds are made up wholly of crinoidal remains. Below the first heavy ledge mentioned the rock is thinly bedded. HOWARD COUNTY.




PLATE L.-State quarry beds, State Quarry, Johnson county, Iowa

While there is still a large amount of excellent material for bridge work and massive masonry available the lack of proper transportation facilities has caused the temporary abandonment of the quarry.

LIME.

The LeClaire beds afford excellent material for strong, slow slaking and slow setting lime, but they have not been used for that purpose in the county. Lime has been burnt from the more highly calcareous beds of the Devonian but not being able to compete with the better limes from other counties, the industry has been abandoned.

LINN COUNTY.

The Devonian limestones cover about two-thirds of the superficial area of the county and are quite generally exposed along the principal streamways, but notwithstanding these facts, comparatively little dimension stone is derived from any of the beds. The Anamosa beds of the Niagara practically have a monopoly of the commercial building stone trade in this part of the state. All of the members of the Devonian represented in the county furnish some stone suitable for structural purposes, especially crushed stone.

The Coggan beds of Norton, formerly referred to the Niagara but at present included in the Devonian, are dolomitic, heavybedded, destitute of lamination and often porous and highly vesicular. When sufficiently compact, the stone is well adapted for bridge work and other heavy masonry. A quarry near the railway station at Coggan gives a fair idea of the beds and is as follows:

COGGAN SECTION.

FEET.

 $\mathbf{2}$

- Soil, loess and drift of variable thickness.
 Limestone, gray, hard, compact, sub-crystalline, magnesian; layers from one to four inches thick, weathering into blockchipstone.....
- Limestone, massive, pale buff, magnesian, moderately hard, granular, sub-crystalline; porous or vesicular, with a few irregular cavities about an inch in diameter; in layers eighteen to twenty-four inches thick. In places the rock

	FEEL.
weathers into chipstone, and is a brownish buff, semi-	
earthy, semi-crystalline limestone. (Exposed to quarry	
floor)	8
Slope to water in river, elsewhere seen to be occupied by	
massive limestone as above	6

The beds exposed here are quite variable texturally and in color. They vary from a compact, subcrystalline limestone to a highly vesicular to earthy material almost pumaceous in character. The full thickness of the Coggan beds is displayed a short distance above the dam at Central City. The sequence is as follows:

CENTRAL CITY SECTION.

FRET.

		LTT'
6.	Soil, loess and drift, variable thickness.	
5.	Limestone, even-bedded, non-magnesian above, becoming	
	more and more magnesian below, and so graduating by	
	thin layers into the beds below that the line between them	
	is somewhat arbitrarily drawn (Otis Beds)	$12\frac{1}{2}$
4.	Limestone, magnesian, light buff, compact, granular	<u>6</u>
3.	Limestone as above, darker, also non-fossiliferous excepting	
	some minute vermicular cavities; in three layers	1
2.	Limestone, massive, buff, magnesian; with moulds and casts	
	of fossils, as at Coggan; porous and vesicular; upper layer	
	cherty, with dark nodules forming in places a continuous	
	band. The layers from above downward are respectively	
	one foot, five feet and ten inches, eleven inches, and four	
	feet ten inches in thickness	$12\frac{7}{18}$
1.	Unexposed to river	10
1.		10

Numbers 2, 3 and 4 of the above belong to the Coggan beds. These beds maintain their level to a fine exposure on the left bank of the river, two miles northwest of Central City, at Granger's old quarry.

The Otis beds of Norton have been exploited more extensively for crushed stone than any other. Several large crusher plants are located in Cedar Rapids and vicinity and furnish stone for street and road work, concrete and railway ballast. The principal plants are located east and south of town on either side of the Cedar river. One of the largest plants running at the present time is operated by J. J. Snouffer, Jr., and is located along the Chicago, Rock Island and Pacific railway in the south part of town. The beds exposed are approximately as follows:

1.

LINN COUNTY.




FIG. 25-Snouffer quarry, Cedar Rapids, Linn county, Iowa.

		FEBI.
12.	Loess stripping	12 - 20
11.	Thin bedded, shelly, weathered limestone, for the most part	
~ ~ •	worthless; portions of lower ledges usable in crusher	11-12
10		11-12
10.		
	ing cavities and masses of crystalline calcite, in places,	
	contains numerous fragments of soft yellow limestone,	
	prominent in face of quarry	4
~		7
9.		
	rates readily along bedding planes	2
8.	Laminated, soft magnesian limestone, sandy to the feel,	
	porous; thin bedded and breaks well both horizontally and	
	vertically, contains occasional small calcite cavities	4
_		
7.	Limestone, dense brown, non-crystalline ledge	$2\frac{1}{2}$
6.	Ledge, dark brown in color, including in places thin layers	
	of black, carbonaceous clay	11
5.	Limestone ledge, light drab in color, has suffered shattering,	
	cut by thin, irregular veins of crystalline calcite; close	
	texture and conchoidal fracture	13
		1.5

		FEET.
4.	Dark brown limestone, in large part coarsely crystalline; hard and breaks very irregularly	1붋
3.		
	displays fine wavy laminations	$2\frac{1}{4}$
2.	Shale, black, carbonaceous and contains fragments of lime-	
	stone, in places soft and plastic	$\frac{1}{6} - \frac{1}{2}$
1.	Sugary brown dolomite in layers from two to six inches, alternating laminæ of varying shades; the darker weather- ing to a residue of dusty sand; breaks irregularly except	
	along planes of stratification	5

This quarry is located in close proximity to the Chicago, Rock Island and Pacific tracks. At present the total output is crushed stone. The crusher is located on the railroad and the stone hauled by horse and cart up a low incline. Four grades of crushed product are put on the market, viz.: No. 1 ranging in size from 1 to $2\frac{1}{2}$ inches; No. 2 from $\frac{1}{2}$ to 1 inch, No. 3, $\frac{1}{4}$ to $\frac{3}{4}$, and No. 4, below $\frac{1}{4}$ inch in diameter and termed "rock dust."

The upper beds of the Wapsipinicon are quite generally brecciated and as a consequence have been but little quarried. These beds have been developed in a small way at Marion, and in the vicinity of Cedar Rapids and Flemingville.

The Cedar Valley beds are often too shaly to be of much use for building or crushed stone purposes. As developed in Linn county, they break up readily under the action of frost and are not evenly bedded. The best quarries are in the vicinity of Center Point, Toddville and Troy Mills. At best the stone produced is not to be recommended for important structures.

MITCHELL COUNTY.

The Cedar Valley limestone of the Devonian forms the country rock over the entire county. Excellent sections may be seen along the principal streams, especially along the Cedar river west of Osage. Practically the entire series of beds known to occur in the county appear in a single section aggregating about eighty-five to ninety feet. According to Professor Calvin in his admirable discussion of the Geology of Mitchell county the details of one of these standard sections are as follows:

The Chandler Cliff Section, located on the east side of the river on the southeast quarter of the southeast quarter of section 21, directly west of Osage:

MITCHELL COUNTY.




Fig. 26—Cliff below the wagon bridge in the northeast quarter of section 28, Osage township. There are folded and brecciated beds at the base of the cliff; the lithographic limestone appears at the top.

		FEET.
26.	Residual clay in which thin, weathered slabs and flakes of	
	limestone are embedded, part of mantle of waste	4
25.	Limestone, coarse-grained, rough, weathered, magnesian	1/2
24.	Limestone, firm, fine-grained, lithographic ledge, somewhat	
	concretionary and containing imperfectly preserved stromat-	
	oporoids	1
23.	Limestone, partly decayed and partly shaly layer	1
22.	Limestone, fine, light colored, lithographic bed. The bed as	
	usual shows two divisions which are separated by a peculiar	
	suture-like joint due to the interlocking of small promi-	
	nences from the apposed surfaces. This interlocking joint	
	is seen in all the exposures of this vicinity. The interlocking	
	denticles show stylolitic structure	2
21.	Shaly parting	$\frac{1}{12}$
20.	Limestone, lithographic, in three parts; upper part as usual	
	very fine-grained and homogeneous	$2\frac{1}{2}$
19.	Shaly parting	$\frac{1}{6}$
18.	Limestone, lithographic, fine-grained	1
17.	Limestone, coarse, dolomitic	1
16.	Limestone, fine-grained, laminated	1

		FEET,
15.	Dolomite, coarse, granular, in beds ranging from six inches to a foot in thickness	4
14.		4
	Shaly parting.	.6
13.	Limestone with lithographic nodules embedded in granular matrix	11
12.	Limestone, heavy layer which is dolomitic below and partly	
	lithographic above. The lithographic portion is joined to	
	the coarser dolomite by a wavy and irregular line	1븝
11.	Shaly band, variable in thickness, averaging about	$\frac{1}{2}$
10.	Dolomite, heavy layer, sub-crystalline	1 1
9.	Shaly parting	1 (5
8.	Limestone, thick layer, coarse and granular at the base, up-	
	per six inches partly lithographic	11
7.	Limestone, hard, light gray, lithographic stone	$1\frac{1}{12}$
6.	Limestone, shaly, decayed	1
5.	Limestone, light gray, crystalline, good building stone	11
4.	Dolonite, evenly bedded, yellowish, good quality, quarried	0
	for building stone at many points in the county, layers	
	ranging up to a foot or more in thickness, no fossils	9
3.	Dolomite, irregularly and indefinitely bedded, much checked	Ŭ
0.	and cut by joints, carries numerous casts of Athyris vittata	
	and other species characteristic of the same horizon. This	
	member will be referred to hereafter as the Athyris zone	12
•>	Limestone, two heavy, irregular, non-laminated, dolomitic	12
<i>.</i>	beds, containing many shapeless cavities lined with calcite	5
1.		15
1.	Limestone, magnesian, partly dolomitic, in regular layers	19

For convenience a generalized section may be composed from the above section and one or two others in the immediate neighborhood. The following is believed to closely approximate the truth:

GENERALIZED DEVONIAN SECTION.

FFFT

		LPP1'
8.	Magnesian limestone above the lithographic zone, represented	
	usually by weathered chips	6
7.	Lithographic zone	9
6.	Assemblage of variable beds between the lithographic zone	
	and the evenly bedded quarry stone	15
5.	Quarry stone, No. 4 of the Chandler cliff section	10
4.	Athyris hed	12
3.	Coarse, vesicular bed with calcite-lined cavities	5
2.	Regular bedded dolonite at base of Chandler section	15
1.	Folded and brecciated zone	15

Number 1 in the general section may be seen one-fourth mile below the electric power plant just below the wagon bridge directly west of Osage. The upper portion of the section closely resembles Chandler's Cliff.

MITCHELL COUNTY.

The principal streams in the county are strike streams and the general slope is parallel with the dip south and west. The beds which are quarried at St. Ansgar are essentially the same as those quarried at Orchard, and those being developed in the vicinity of McIntire find their counterparts in the quarries along Rock creek.

In the vicinity of Osage quarrying operations are limited almost wholly to the lithographic beds. Near Mitchell and St. Ansgar, and along the Little Cedar from Stacyville to Brownville, the regularly bedded dolomites, corresponding to number 4 in the Chandler section, are worked. At McIntire and along Rock creek the lithographic zone is the one mainly utilized. At Otranto the Athyris bed is worked and it would appear that number 1 of the Chandler section ought to be within working distance of the surface. In order that the details may be better understood and the latent resources of the county more fully appreciated, a detailed quarry section from each of the more



Fig. 27-The Lewis lime quarry, in the southeast quarter of section 27, Osage township, one and one-half miles southwest of Osage.

important districts is given below. A considerable number of quarries have been opened along Sugar creek southwest of Osage. One of the most important of these is known as the Lewis lime quarry. The section is as follows:

LEWIS LIME QUARRY.

		FEET.
10.	Dark brown residual clays with some granular, calcareous, residual material resembling fine sand, and many weathered chips of limestone	4
9.	Limestone, firm, whitish, fine-grained ledge of concretionary lithographic stone containing a number of obscure stromat-	
	oporoids	5
8.	Limestone, shaly, fossiliferous, fossils mostly in the form of comminuted brachiopod shells	ł
7.	Limestone, hard, fine-grained, lithographic, with lamination planes well defined in some places, less perfectly defined in others, and with a tendency to split up into individual	11.
	layers of varying degrees of thickness	
6.	Shale, marly	4
δ.	Limestone, heavy ledge of fine-grained lithographic stone dividing into two parts, the upper ten, the lower seventeen inches in thickness. The lower five inches is very fine and homogeneous in texture and tends in places to separate as a	
	distinct layer	$2\frac{1}{4}$
4.	Thin shaly parting	$\frac{1}{12}$
3.	Limestone, ledge of fine-textured lithographic stone in three parts, eight, seventeen and one-half, and three and one-half	<i>, , , ,</i>
	inches respectively	$2\frac{1}{3}$
2.	Shaly parting	$\frac{1}{12}$
1.	Limestone, coarser and less perfect lithographic stone, in two	
	parts eleven and nine inches thick	18

Beds 3, 5, 7 and 9 are fine-grained and light colored, break with conchoidal fracture, and would all be classed as lithographic limestone. It is the upper eight inches of No. 3 and the lower five or six inches of No. 5 that are fine enough and homogeneous enough to give promise of possessing commercial value as serviceable lithographic stone. All the beds are checked and jointed on an extensive scale, and this renders it difficult to obtain blocks of usable size for lithographic purposes.

The lithographic beds are quarried at an opening on the land of Dr. W. H. Gable in the northwest quarter of the southeast quarter of section 27 about half a mile northwest of the Lewis quarry. The lithographic beds here, as elsewhere, are remarkably durable as evidenced along natural fissures. Detached blocks which bear evidence of long exposure, ring when struck with the hammer and show slight indication of surface softening and disintegration. An average sample was taken from the Gable quarry and analyzed. The results were as follows:

Insoluble	2.21
Iron and alumina	3.82
Calcium carbonate	90.17
Magnesium carbonate	1.03
Moisture and organic matter	2.63
	99.86

A. O. ANDERSON, Analyst.

The sections exposed at St. Ansgar and Mitchell show no new facies. The dolomitic beds are worked the most though the lithographic beds are available at the latter place. At Otranto only the lower beds exposed in the Chandler section are known, while along the Little Cedar the middle to lower beds are available.

Near McIntire the following section exposed near the mill southeast of the town may be taken as a fair average. The beds exposed are as follows:

		FEET.
5.	Loess and soil	6
4.	Limestone, decayed, magnesian, granular	2
3.	Limestone, laminated, lithographic stone	3
2.	Limestone, solid, granular and fossiliferous	11

1. Limestone, thin-bedded, partly lithographic stone, variable... 2

In the bed of the small creek between the quarry and the mill, there are firm dolomitic beds below the level of the above section. The entire assemblage of beds in this part of the county are supposed to be the equivalents of those exposed near the top at Osage and Orchard.

Notwithstanding the abundance of excellent structural materials available none of the quarries are of more than local importance.

LIME.

Two small kilns still exist southwest of Osage along Sugar creek. Lime is not regularly produced, however, as the kilns have been idle for several years. The lithographic beds were utilized and a good grade of white lime was produced.

MUSCATINE COUNTY.

While stratified rocks of Devonian age are believed to form the country rock immediately under the glacial debris over the larger portion of the county, exposures are practically limited to Moscow, Sweetland, and Montpelier townships. Unimportant outcrops are also known to occur in the city of Muscatine. The lowest limestone beds exposed are prevailingly brecciated in character, and carry a high percentage of calcium carbonate, being almost pure limestones, and are non-fossiliferous. The upper limestone beds are rich in organic remains and oftentimes are magnesian to dolomitic in character. Quarrying operations have been carried on on only a small scale, save near the Mississippi river where considerable material has been used for Mississippi river improvement work by the Federal Government. A composite section compiled from the outcrops in the vicinity of Moscow is about as follows:

		FEET.
6.	Drift and surface detritus of variable thickness.	
5.	Limestone, hard, gray, in rather irregular ledges, fossiliferous and somewhat brecciated; mixed with the rock below	
4.	Limestone, softer than above, mostly concealed, with frequent crinoid stems above; blue and fine-grained ledges farther down, slightly crushed or brecciated in the lowest part fossiliferous	r ;
3,	Limestone, strong, gray, in moderately heavy and regular ledges, slightly broken or brecciated in a few places, fossilif erous	-
2.	Limestone, coarsely breeciated, emitting a faint, bituminous odor under the hammer	s
ł.	Limestone, white, evenly bedded, in thin layers	. 4

Numbers 1 and 2 are exposed only along Sugar creek northeast of Moscow, while the upper members appear west of the town. Quarries have been operated from time to time at several points.

Numerous outcrops of Devonian limestone somewhat higher in the series than those about Moscow may be viewed along the Mississippi river and its immediate tributaries from the eastern border of the county to the city of Muscatine. The best developed and least obscured sections occur in the vicinity of Montpelier and along Pine creek.

MUSCATINE COUNTY.

Along Sulphur branch, a creek which enters the Mississippi about one mile east of Montpelier, the following beds appear:

FEET.

7.	Drift and soil, of variable thickness.	
6.	Limestone, weathered ledges, with scattered casts of cup corals	$2\frac{1}{8}$
5.	Limestone, black, carbonaceous, with Stromatopora	1
4.	Limestone, bluish, dolomitic, thick-bedded, with fossil casts	9
3.	Shale, soft, fossiliferous	1
2.	Limestone, in thin hard ledges, with small, kidney-shaped or	
	cake-like Stromatopora	2
1.	Limestone, dolomitic, bluish, finely granular; fossiliferous,	
	exposed	4

Nearer town number 1 in the above section is seen to rest on a bluish clay of unknown thickness. The upper beds have been quarried, number 4 having been quarried most extensively. These ledges exhibit some of the characteristics of a "freestone," breaking almost as readily in one direction as in another. The bedding planes are even and well marked. The lowermost ledge of number 4 is two feet in thickness. When subjected to weathering influences, the beds tend to become clayey.

Near the center of section 21 in Montpelier township, large quantities of material have been obtained for the construction of wing-dams farther down the river. The section exposed at this point and near vicinity is as follows:

FEET.

8.	Drift and soil, variable thickness.	
7.	Limestone, hard, brown, weathered, apparently somewhat	
	brecciated and containing fragments of Stromatopora	4
6.	Concealed	5 +
5.	Limestone, weathered, apparently brecciated, with a large	
	Stromatopora above a dark carbonaceous layer near the	
	base, carrying casts of an Amplexus	4
4.	Linestone, dolomitic, almost white, bluish, finely granular and evenly bedded; in heavy ledges, the lowermost nearly four feet thick, rapidly turning darker blue and yellowish on exposure; oblique, curving fracture in some places, fossilif-	
	erous	8
3.	Limestone, hard, in thin layers and rough, but straight layers above; fossiliferous	$2\frac{1}{2}$
2.	Concealed	3
1.	Limestone, dolomitic, bluish or gray, with Cystodictya	2

Number 1 disappears under the creek and also under the water in the river.

Sections along the lower course of Pine creek are practically the same as the one just given. Higher up the stream beds lower in the series appear. Possibly the most extensive succession may be studied in an old quarry in the south bank of a small tributary of Pine creek in the northeast quarter of the southeast quarter of section 4 in Montpelier township.

CARPENTER QUARRY SECTION.

FEET.

		FEET.
8.	Drift and soil, of variable thickness.	
7.	Limestone, much decayed and appears to be a yellow clayey material; fossiliferous	7
6.	Limestone, hard, solid ledges, a foot in thickness, in places highly fossiliferous	3
5.	Limestone, fine-grained ledge, cut by a net-work of vertical plates made up of material like that in the ledge above	\$
4.	Marl, earthy	18
3.	Limestone, fine-grained, gray, thin-bedded above, thicker bedded and dolomitic below, Gomphoceras and a reniform	
	Stromatopora in upper part, Cystodictya below	2
2.	Concealed	5
1.	Limestone, gray, in somewhat irregular ledges, fossiliferous, exposed	3

Numbers 3 to 6 are the beds developed in the above quarry and in the immediate vicinity.

From the mouth of Pine creek, crops of Devonian limestone continue to the city of Muscatine, but none are of sufficient importance commercially to merit individual mention.

The upper Devonian beds exposed in the county constitute the Sweetland Creek beds of Udden. They are prevailingly argillaceous in character, although they contain certain hard magnesian to dolomitic layers below. The well inducated beds are neither sufficient in quantity nor sufficiently accessible to be worthy of consideration. Certain of the shale members are highly bituminous while others contain a considerable percentage of lime phosphate.

SCOTT COUNTY.

Devonian limestones have been quarried extensively from Pleasant Valley to Buffalo along the Mississippi river. The most extensive quarries are located at Bettendorf east of Davenport and at Linwood near Buffalo. Several companies are operating near Bettendorf, crushed stone being the chief product.

SCOTT COUNTY.




PLATE L1.-Clark quarry, near Buffalo, Scott county; upper view showing trackage arrangements leading to incline, lower view showing irregular beds and large amount of shaly talus.

SCOTT COUNTY.

The Grommoll quarry is located east of Bettendorf and south of the electric railway tracks. The pit section aggregates ten to twelve feet. The upper six to eight feet is composed of a thinly bedded, brittle, white limestone while the lower four feet developed comprises heavier beds of gray to buff limestone. The upper beds in their entirety along with the spalls from the lower beds, are put through the crusher, while the lower beds supply some rubble stone. The stone is hoisted by derricks and dropped directly into a Brennan crusher (Blake type, jaws in three parts working separately). The crushed product is elevated to a cylindrical screen and sized, the screened product falling directly into storage bins from which it is loaded into cars. The output is used to a large extent locally.

The LeClaire Stone Company has a plant just west of the Grommoll quarry. The pit has been opened to a depth of about twenty feet. The section is the same as the preceding, save that the lower beds are more important and furnish a good grade of rubble and some range stone. The beds are gray-blue in color and range from eight to sixteen inches in thickness. The bedding planes are not very apparent. The plant is equipped with steam . drills, steam hoists, and two Gates crushers. Both plants produce a superior grade of crushed stone, and practically no stripping is required at either plant.

At Linwood, east of Buffalo and north of the railroad tracks, the Linwood Quarry Company installed a crusher plant a few years ago and is producing crushed stone only. The pit shows much shattered beds of white to shaly limestone. In places the color of the stone is somewhat variegated. The plant is equipped with a Blake crusher and a number 5 Austin crusher, and the necessary trackage and derricks. A small amount of rubble is produced.

A new crusher plant has been opened recently just west of Buffalo on the Clark farm. The stone developed is similar to that at Linwood but appears to be less shaly. The plant is one of the largest in the state, having a capacity of 100 yards per hour, and is equipped with a number $7\frac{1}{2}$ and a number 5 Austin crusher. The plant is well housed and is supplied with a full complement of up-to-date machinery. The stone is loosened by drilling and heavy charges of dynamite. Compressed air is

used in drilling. The stone is loaded into cars having a capacity of two yards and drawn by a rope up an incline to the crusher. Most of the output is taken by the Chicago, Rock Island and Pacific Railway for ballast.

The Wapsipinicon stage of the Devonian has produced and is capable of producing some very good dimension stone and dressed stone, especially rock-faced ashlar. Trinity church, Davenport, is an example of the stone obtained from the upper Davenport beds, while the cathedral of the Protestant Episcopal Church was built from stone obtained from the Lower Davenport beds.

The Middle Devonian beds as represented by the Cedar Valley limestone, are for the most part too argillaceous to afford building stone of good quality. Several of the lower layers furnish stone of fair quality and several quarries have been opened to develop them, the most important of which are located near Buffalo. One of the most extensive quarries is located on the southwest quarter of section 13, Buffalo township. The beds worked are as follows:

		FERT.
2.	Limestone, hard, gray, sub-crystalline, fossiliferous, in hori-	
	zontal layers ranging from four to nine inches in thickness.	7
1.	Limestone, argillaceous, blue weathering buff, upper nine	
	feet highly encrinal, main joints run north, 35 degrees east	
	and do not continue upward into number 2	14

The other quarries of the township present very similar sections. Most of the stone quarried was used for river improvement work by the government. Some has been used for road work and rough masonry.

LIME.

The LeClaire beds of the Silurian afford an almost inexhaustible supply of material suitable for lime burning and are extensively developed across the river from LeClaire at Port Byron. At the present time this most excellent limestone is not being used in the county. Some lime burning has been done near Dixon and Gilbert, but white Devonian limestones have been used. The annual output is small.

WORTH COUNTY.

WORTH COUNTY.

Limestones of the Mason City sub-stage of the Cedar Valley stage outcrop in the banks of both the Shell Rock river and Lime creek and their chief tributaries. The strata are similar in every way to their equivalents in the Mason City sections in Cerro Gordo county.

On the Shell Rock a maximum thickness of twenty feet of the limestone beds may be observed at the railroad bridge in section 1 of Lincoln township.

The following section at Foster's mill in the northeast corner of section 30, Union township, is typical for the Cedar Valley beds:

	•	FBBT.
4.	Weathered limestone, crystalline, and containing numerous calcite cavities	10
3.	Compact, light colored, dolomitic limestone, heavy bedded	4
2.	Very close textured limestone, lithographic in appearance,	
	hard and breaking with conchoidal fracture. Has a very	
	characteristic ring when struck with the hammer	3
1.	Argillaceous, bluish dolomite layer, exposed to water below	
	dam	1

No. 4 is the Stromatopora zone which characterizes this stage at nearly every exposure. It is the equivalent of the beds that are to be employed for the manufacture of Portland cement at the Mason City plant, in the adjoining county to the south.

Near the south edge of section 12, Lincoln township, is a small quarry from which crushed stone has been taken for road material. The middle layer of the Foster mill section is the one used.

Beginning in the northwest quarter of section 1, Lincoln township, is a continuous outcrop for about one-third of a mile where Shell Rock river flows close to the west edge of its valley and at the foot of the exposure. From a short distance below the railroad bridge it extends northward across the line into Kensett township. The following is the somewhat generalized section:

		FEET.
ō.	Bowldery drift	2
4.	Badly weathered limestone, rusty red in color, no fossils, nod-	
	ular in appearance, bedding obscure on account of disin-	
	tegration	6
24		

GEOLOGY OF IOWA QUARRY PRODUCTS.

		FEET
3.	Fine textured limestone of light color, non-fossiliferous and	
	containing much interstitial crystalline calcite, heavy	
	bedded	3
2.	Slightly argillaceous magnesian limestone, grading downward	
	into the darker variety, breaks with earthy fracture, but is	
	very hard, bedding 8 to 12 inches	2 – 3
1.	Argillaceous dolomite, that portion not adjacent to joint or	
	bedding planes a dark blue, good building stone, to water.	6

No. 4 of this section is the equivalent of the upper member in the Foster mill section. Below the railroad bridge a layer of calcareous sandstone eight inches thick appears between Nos. 3 and 2. This is very susceptible to the weathering agencies, and its breaking down forms a re-entrant in the quarry face.

A small quarry has been opened in the northern part of section 14, Kensett township, and some stone removed to supply a local demand for the purpose of rough masonry. The argillaceous dolomite has here been quarried to a depth of six feet. A thin layer of sandy, shaly and weathered limestone occurs between strata of the dolomite. All the layers shown at this exposure have suffered more or less from weathering and are of little value as building material.

At Fertile an outcrop in the south bank of the stream, below the wagon bridge, gives the following section:

FRET.

3.	Hard limestone, badly shattered into small blocks by weath-	
	ering	4]
2.	Arenaceous shaly limestone, very slight effervescence with	
	dilute HCl	8
1.	Heavy bedded, sub-crystalline, dolomitic limestone, to water	
	level	5

Bed No. 2 gives way much more readily to weathering than the other members and is conspicuous as a re-entrant along the face of the exposure. A small amount of stone has been quarried at the east edge of the town in a low terrace to the north of Lime creek.

The quarry industry of Worth county has been developed only to the extent of supplying a local demand in the immediate vicinities of the exposures of the limestone beds. Practically all that has been used for building purposes has been from the compact, light colored stratum and the underlying dark magnesian layer given in the sections along the Shell Rock. The former is

THE KINDERHOOK.

well suited for road material and concrete work, while the latter, which is the equivalent of the Mason City dolomite, is considered one of the best and most durable building stones taken from the several quarries in Cerro Gordo county. This stone is well exposed to a thickness of ten to twelve feet in the northern part of Lincoln township, where the Chicago Great Western crosses Shell Rock river, and in a location where conditions are favorable for development.

These limestones also both produce an excellent quality of lime as demonstrated by their long continued use for this purpose at Mason City. The dolomitic stone gives a stronger lime than the white and one which deteriorates less rapidly by air slaking. The white lime, however, is eminently suited for use in the manufacture of sand-lime brick besides various mortar purposes. In this phase of the quarry business, Worth county has resources equal to any of its neighboring counties.

The Kinderhook.

The Kinderhook is typically developed in the vicinity of Burlington in Des Moines county and comprises a series of shales below and limestones above, separated by finely arenaceous deposits. The shales constitute the most extensive member at Burlington, exceeding one hundred feet in thickness but thinning northwestward along the line of strike, while the limestone member becomes relatively more important. The medial sandstone is fairly persistent but becomes less important northward. The calcareous member shows a decided tendency to become oblitic and ranges in texture from a compact brittle limestone to sub-crystalline and oolitic characters. It is equally variable in composition, showing all gradations from a pure limestone, as the oölite in Marshall county and the white limestones in Hardin and Humboldt counties, to the sugary brown dolomite of Hardin county. The quarry stone comes from the upper member, which has been extensively exploited in Marshall and Hardin counties. The shales are of interest as a possible source of Portland cement materials. They are extensively developed at Hannibal, Missouri, by the Atlas Portland Cement Company. The sandstone is not being developed at the present time although it has been quarried in a small way in Marshall and Tama counties.

DES MOINES COUNTY.

The Kinderhook beds are believed to form the country rock under the Mississippi bottom lands along the entire east front of the county. They appear near the base of the bluffs, overlain by the heavy Osage, or Augusta limestones, for practically the same distance and for about six miles up the Skunk river. They present their maximum exposure in the city of Burlington at Prospect Hill, and at Cascade in the bluffs and in the pit of the Granite Brick Company. According to Keyes, and Weller, the Kinderhook section at Prospect Hill is as follows:

SECTION AT PROSPECT HILL, BURLINGTON.

		FEET.
12.	Loess	15
11.	Till; yellowish brown clay, with pebbles and small bowlders.	8
10.	Limestone, white, thinly bedded	10
9.	Chert and siliceous shales with thin, irregular limestone	
	beds, white and red in color	20
8.	Limestone, brown and white, rather heavily bedded, coarse-	
	grained, sub-crystalline; becoming more thinly bedded and	
	cherty above	25
7.	Soft, buff, gritty limestone	3-5
6.	White oölitic limestone	2-4
5.	Fine-grained, yellow sandstone	6-7
4.	Fine-grained, compact, fragmental gray limestone	2-18
3.	Thin hand of hard, impure, limestone filled with Chonetes;	
	sometimes associated with a thin oölite band	1-1
2.	Soft, friable, argillaceous sandstone, sometimes harder and	
	bluish in color, filled with fossils in the upper portion, the	
	most abundant of which is Chonopectus fischeri	25
1.	Soft blue argillaceous shale (exposed)	60

Number 7 is somewhat earthy and magnesian and ordinarily is not sufficiently indurated to be used as a quarry rock. In the Government quarries below Cascade it has been taken out for use in the river improvement work. The oölite is not constant in thickness but ranges from one and one-half to four feet. It is usually fairly massive and compact and when properly selected has proven satisfactory as a dimension stone. It appears to be persistent as it has been seen along Flint river and south as far as Patterson. Numbers 2 to 4 inclusive are usually not sufficiently indurated to be used as quarry stone. Number 4 especially is oftentimes very friable and is to some extent a source of building and molders' sand. The shale is by far the most im-




PLATE LII.-a. Section at Union Depot in Keokuk showing chert beds.
b. North end of Government quarries below Burlington showing the Kinderhook limestone.

portant member from a geological and also from an economic standpoint. It is a massive deposit ranging from blue to bluegray in color, almost gritless. The beds are almost non-fissile, high in silica and comparatively low in alumina. They show an increase in silica upward and grade almost insensibly into a soft argillaceous sandstone above. The shale shows a maximum exposure of sixty feet and is known to extend at least one hundred feet below the water level in the river. Average samples were selected from the upper and lower portions as exposed in the pit of the Granite Brick Company at Cascade. The results are given below:

	•	Bottom of Pit.
Silica	77.39	71.78
Alumina	5.16	11.41
Ferric oxide	2.40	3.35
Lime	3.65	3.18
Magnesia	3.13	3.80
Potash	1.44	0.86
Soda	2.79	0.78
Sulphur trioxide	1.30	1.25
Loss on ignition	2.90	3.69
Moisture at 100° C	0.13	0.42

At Hannibal, Missouri, the Kinderhook shales are used extensively in the manufacture of Portland cement, and there is no good reason why the beds in the vicinity of Cascade are not suitable for the same purposes. Their area of outcrop above the river flood plain is very limited, but occasional areas, such as along the lower course of Flint river, are available.

The non-resistant character of the Kinderhook beds is in very large measure responsible for the steep bluffs which face the Mississippi river and larger tributaries.

FRANKLIN COUNTY.

The Carboniferous rocks present in the county belong to the Kinderhook stage. In the eastern portion of the county, beyond the border of the Wisconsin drift, Kinderhook rocks are exposed along the channels of all the principal streams. The rocks of this stage consist in this county of limestones and shales, the former varying from soft, marly, argillaceous beds containing large quantities of chert, to compact, partially crystalline, fossiliferous or semi-oolitic dolomite. The shales range from magnesian and calcareous beds which in many instances represent the firmer limestones in a state of decay, to typical yellow or bluish plastic clays.

Weathered Kinderhook limestone appears along Bailey creek in Richland township. Along Otter creek these beds are also exposed almost continuously from section 30 of Ross to its union with Hartgrave creek in Ingham township. One mile west of Chapin at the southwest corner of section 29, limestone is quarried. The following section may be viewed:

		FEET.
3.	Thin drift soil	1
2.	Badly weathered and iron stained argillaceous limestone	7
1.	Regularly bedded blue-gray to sugary-brown dolomitic lime-	
	stone, containing Orthothetes, related to O. inequalis Hall,	
	and Orthis (?), exposed	8

This quarry is worked by Mr. Wm. Low. A quarry face eight to ten rods in length is open. The usable portion of the section is covered by six to eight feet of argillaceous weathered rock which must be removed by stripping. The lower beds are regular and the individual layers vary from six to eighteen inches in thickness. The stone is granular and fossiliferous and ranges from brown to blue-gray in color. It yields readily to shaping for dimension work and affords the most durable building stone now produced in the county. A moderate local demand is supplied, none as yet being shipped.

Ledges of this rock form the east boundary of Otter creek valley and appear for some distance both north and south on both sides of the stream. Outcrops are to be found in the vicinity of Buffalo creek in section 36 of Richland township, and section 31 of Ross; it is also found along the west side of section 6, and across sections 5 and 4 of Mott township, where the bordering hills are all supported by the limestone, which stands twentyfive feet above the stream. Throughout the remainder of its course in Mott and Ingham townships, Otter creek valley is bounded by limestone walls, and evidences of the presence of limestone are to be seen, aside from natural outcrops and hillside talus, on nearly every section line where the public highway crosses this creek.

FRANKLIN COUNTY.

Limestone is also found along Spring creek in sections 21 and 22, and along Squaw creek in the city of Hampton. Stone has long been quarried in the north part of the town. A poor grade of limestone is now being used from a new opening a few hundred yards west of the cemetery. This opening shows the following section:

		FEET.
3.	Earthy, shattered and iron stained limestone with numerous	
	bands of chert	5
2.	Thin-bedded, earthy limestone permeated with chert in bands	
	and irregular concretions; somewhat cavernous, brachiopod	
	impressions preserved in chert	$6\frac{1}{2}$
1.	Heavier beds (6-8 inches) and less chert, caverns lined with	
	botryoidal calcite	7

The rock is weathered and contains intermittent bands of chert, which cause it to break very irregularly. It is used for only the rougher masonry work and would not give satisfaction in exposed positions.

There are innumerable exposures of the lower limestones, and occasionally of the shaly beds, not in the immediate vicinity of the streams, in the north-central part of Ingham and in the corners of Mott and Ross townships, where the main features of the topography are expressed in these older rocks. In the northeast quarter of section 28, Ingham township, south of the railroad track, a small quarry is opened on the land of D. W. Mott. The sequence is:

		FEET.
3.	Soil and decayed limestone	4
2.	Plastic, light blue shale with very thin bands of limestone	2
1.	Fossiliferous, crystalline brown dolomitic limestone, exposed	8

The beds are much rifted horizontally and fractured by vertical joint planes.

On Mayne creek, the greatest thickness of beds is to be seen near the north side of section 21, Reeve township. The section is partially obscured by talus materials, but it is approximately as follows:

GEOLOGY OF IOWA QUARRY PRODUCTS.

		FEET.
8.	Drift	8
7.	Thinly bedded shattered limestone with much chert in oval	
	nodules and more or less persistent bands	14
6.	Heavier bedded, arenaceous limestone, carrying chert as	
	above, and occasional caverns and calcite geodes	6
5.	Shaly limestone with bands of firmer rock	12
4.	Compact, resistant ledge of limestone	1
3.	Argillaceous limestone containing some chalky appearing	
	chert nodules grading into No. 2	2
2.	Firmer but weathered and iron stained limestone	1분
1.	Compact, evenly bedded dolomitic limestone	$3\frac{1}{2}$

Judging from its lithologic character, No. 1 appears to be equivalent to the rock quarried one mile west of Chapin. In the southwest quarter of the southeast quarter of section 10, Geneva township, just east of the wagon bridge over Mayne creek, is a quarry belonging to Mr. Oren Benson of Geneva, which exposes beds as follows:

		FEET.
4.	Soil	$1\frac{1}{2}$
3.	Weathered magnesian limestone with abundant small flint	
	nodules	5 1
2.	Heavy bed showing no lines of separation; brown where weathered and fossiliferous (Productus bearing long spines being very abundant); interior of large blocks, light in color or mottled by pink interstitial calcite, distinctly oölitic in	
	texture	10
-		
1.	Calcareous shale resting on limestone	1

A few feet below the base of this quarry and eight feet above the water in the creek the top of the impervious shales is marked for some distance eastward along the south side of the valley by a line of springs. The drift covering is very thin and the limestone forms a ridge extending eastward into sections 11 and 14. In a quarry near the north boundary of section 14, on the land of Mr. H. H. Andrews, the same succession of strata may be observed as noted above in section 10. The beds are here broken by vertical jointing which in places has produced open fissures six to eight inches in width. Unweathered samples of the lower stratum show an abundance of crystals of iron pyrite. The limestone rests on yellow shale which is exposed in the trench cut by a small stream a few hundred yards from the quarry.

GRUNDY COUNTY.

The Kinderhook limestone is removed for local use at a large number of other points in Ingham, Geneva and Osceola townships, but at the above mentioned two localities only have quarry openings been made of sufficient extent to show the nature of the unweathered rock. Away from the weathered parts the rock is light in color and compact, and resembles in general appearance the Bedford stone. In natural outcrops this bed separates into numerous laminæ, each a few inches thick, but where newly exposed, slabs of almost any desired size can be obtained.

A small amount of stone is removed each year from these quarries. It is believed that continued development might open up unweathered portions of the bed which would furnish very good building stone. It seems likely also on account of the extreme thinness of the drift that prospecting along Mayne creek in this vicinity would discover places where it would be possible to obtain desirable stone that is not buried beneath so great a thickness of weathered residuum which must be removed.

GRUNDY COUNTY.

Grundy county is covered by a thick mantle of glacial debris and the only exposures of indurated rock known appear along Wolf creek near the southern border. The only quarry worthy of the name is located just south of the Chicago and Northwestern Railway depot in Conrad, on the south bank of Wolf creek. The following section is exposed:

CONRAD SECTION.

5.	Drift (modified Kansan probably)	FEET. 5
4.	Limestone, residual, consists chiefly of cherty concretions embedded in a matrix of greenish clay streaked and mottled	
	with ferruginous and marly material	3
3.	Limestone, slightly oölitic, composed essentially of a shell breccia almost identical with No. 1, in the Eagle City section	
	in Hardin county	4
2.	Limestone, hard, sub-crystalline, containing numerous brach-	
	iopod casts	2
1.	Limestone, typical oölite in heavy beds; a Straparollus and a turreted form of gastropod were noted, also numerous	
	brachiopod casts	5

The base of the section is about four feet below the Chicago and Northwestern railway track and 1,010 feet above tide.

The beds exposed here may be correlated with the upper oölite in the Marshall county sections exposed in the quarries at Rockton, Quarry, LeGrand and Timber creek, and also in the Eagle City section in Hardin county. The Conrad quarry has been operated more or less continuously for a number of years. The limited outcrop and rapid thickening of the drift compels one to conclude that the quarry industry will never attain much development in the county.

HARDIN COUNTY.

While the Kinderhook beds are supposed to comprise the country rock over a considerable portion of the surface in Hardin county, good exposures are confined to the immediate vicinity of the Iowa river from Gifford south to the county line, and from Eagle City to Alden. Quarries have been opened at several points, notably at Gifford, Eagle City, Iowa Falls and Alden. Only those at the two latter places are, or promise to be, of more than local importance. The beds exposed exhibit two well marked facies; an upper brown, earthy to sugary dolomite, and a lower white to gray limestone. The latter often contains layers semi-oölitic in character above and argillaceous to arenaceous below. At Iowa Falls there appears to be a decided arching up of the strata and a maximum section of eighty feet is exposed in the river gorge. The limestone beds are known to rest on shales or arenaceous shales believed to be continuous with those which outcrop along the Mississippi river at Burlington and which underlie the limestone series in Marshall county. The section exposed along the river and along Rocky run, its leading tributary, at Iowa Falls, is given below and comprises one of the most important Kinderhook sections in central Iowa.

IOWA FALLS SECTION.

HARDIN COUNTY.

	FI	EET.
4.	Limestone, light gray, composed largely of shell breccia and	
	containing a brachiopod fauna; has a mealy appearance,	
	but on close inspection is found to be but slightly oölitic	5
3.	Limestone, gray-brown, is finer textured, more compact and	
	evenly bedded than the above	3
2.	Limestone, light gray; weathers white and so appears in the	
	gorge walls, exhibits a conchoidal fracture and is heavy-	
	bedded	5
1.	Limestone, shaly to slightly arenaceous in certain layers, in-	
	places forms a slight re-entrant in the cliff walls; exposed	
	above water level	5–10

The most important quarries are situated east of town on the river. The Ellsworth Stone Company is operating a quarry on the northeast side of the river, which was formerly known as the Biggs quarry. The sequence of beds is as follows:

THE ELLSWORTH STONE COMPANY'S QUARRY SECTION.

		FEET.
6.	Drift, very thin; consists chiefly of a bowldery gravel	0–3
5.	Dolomite, brownish buff, much weathered in places and pre-	
	sents an arenaceous or earthy facies	4
4.	Limestone, white, oölitic, fossiliferous	6
3.	Limestone, blue, compact, of firm texture and very brittle	3
2.	Limestone, white, lower three feet very compact and brittle;	
	fracture conchoidal to uneven, contains numerous blebs of	
	crystalline calcite; almost lithographic in texture	5
1.	Limestone, gray, dolomitic, very slightly arenaceous to argil-	
	laceous, exposed	5

The usual method of quarrying is to drill deep holes vertically nearly parallel to the face of the cliff, and then to use heavy charges of explosives to shoot loose the ledges. An ordinary churn drill is used with a traction engine for power. This leads to great shattering, and scarcely more than thirty per cent of the entire section can be used for dimension stone. A large proportion of the remainder was formerly considered to be waste material and was thrown into the river. This was true not only of the quarries here, but of those near Alden. At the present time a large crusher of the Gates type has been installed and the entire assemblage of beds is utilized. In fact, dimension stone and rubble stone are only incidental products in the production of the various grades of crushed stone. Southwest of the Ellsworth plant, on the opposite side of the river where the river turns toward the east, the Barber Asphalt Company has opened a quarry and installed a modern crusher plant. The beds developed are similar to those in the preceding section, but higher in the series. The principal part of the section being developed at the present time consists of earthy dolomite which affords an inferior grade of crushed stone.

West of Iowa Falls the Lower Carboniferous rocks are much more rifted and shattered than to the eastward, and the limestone layers become sub-crystalline in texture. The stone takes a good polish, possesses a pleasing color, and if large blocks could be obtained, the rock would possess great value for ornamental and structural purposes. Unfortunate it is that the same agency which produced the partially crystalline structure, so essential in marbles, was also responsible for the shattering and rifting of the beds. In fact the marbleization was rather a result of the rough usage to which the beds were subjected. The beds continue shattered and sub-crystalline in texture to the point of their disappearance beneath the drift at Alden. Formerly the Ivanhoe Quarry Company put in a steam crusher and operated quite extensively near the C. and N. W. railway tracks on section 16, in Hardin township. The building containing the machinery burned down, and the plant has long since been dismantled and abandoned. The beds exposed at this point are as follows:

IVANHOE SECTION.

FEET

	~~ .
Drift (of great depth in the bluff)	0-3
Limestone, grayish white, sub-crystalline, very hard and	
much shattered; thinly bedded	20
Apparently a local unconformity.	
Limestone, much disintegrated and cavernous. In places a	
residual clay appears between 1 and 2. Surface very	
uneven, exposed	6
	Limestone, grayish white, sub-crystalline, very hard and much shattered; thinly bedded

Westward from the Ivanhoe quarries to Alden, the river flows between low limestone walls varying from ten to thirty feet in height. These limestone barriers are almost cut out in one or two places by Coal Measure outliers. In Alden the beds greatly resemble a portion of the Ivanhoe section. The beds are as follows:

ALDEN SECTION.

	r	EE.
3.	Drift, as in previous sections, is thin at the face of the scarp; a number of large granitic bowlders were noted	3
2.	Linestone more or less evenly bedded, appears to be litholog- ically the same as No. 1; a marly or shaly band separates 1	
	and 2 generally	12
1.	Limestone, light gray, hard, sub-crystalline and oölitic in texture. The lower four feet show marked cross-bedding; false beds dip to the southwest; the upper surface is some-	
	what undulating and dips gently to the south	ō

Here, as in the preceding exposures, the beds are much rifted and shattered. Individual layers rarely exceed four or five inches in thickness, and two well developed series of fissures are visible. The fissures of the major series trend north and south, and are apparently parallel to the corrugations, while those of the minor series stand approximately at right angles to the folds. Genetically the two series probably form but one great system and were formed at the time of rock crushing.

North of Alden, the indurated rocks dip rapidly and were not observed beyond the corporate limits of the town.

Eastward of the Falls limestone ledges are more or less continually present to Eagle City where the following section is exposed:

	Ĩ	EET.
5.	Drift, exposed	5 - 10
4.	Dolomite, yellowish brown, much shattered where viewed;	
	contains a few siliceous nodules	.025
3.	Limestone, gray, sub-crystalline and semi-oölitic	11
2.	Dolomite, yellow to gray, sugary	3
1.	Limestone, gray, oölitic; very similar to the Bedford oölite in	
	texture, and also to the oölite exposed at Conrad, in Grundy	
	county	4

The base of the section is about five feet above low water in the river. These inducated beds support a bench which rises forty or fifty feet above water level and continues some distance on either side of the wagon bridge. Beyond Eagle City, the beds disappear rapidly and the surface outcrops of the Kinderhook beds are almost entirely obscured by glacial debris and Coal Measure talus. At Hardin City, Steamboat Rock and one or two points between, No. 4 of the Eagle City section is visible and rises some six or eight feet above the water level. In all cases

383

FFFT

it is greatly weathered and shattered, making its identity difficult to establish. Between Steamboat Rock and Eldora, the Lower Carboniferous passes entirely below the stream channel, but rises again immediately south of the wagon road bridge at Eldora. Going down stream from the Eldora bridge a weathered dolomite appears in the stream-bed and also in the right bank about sixty rods below the road crossing. The ledges rise eight feet above the water and appear to be identical, both lithologically and faunally, with the upper member at Iowa Falls. These beds appear more or less interruptedly from this point to Union, forming low benches on one or both sides of the river. At Xenia, and again between Gifford and Union, the white limestone member is visible. The maximum exposure is south of Gifford, near a small stream which enters the Iowa from the west. The beds exposed to view are:

		FEET.
4.	Drift and wash	0-3
3.	Limestone, light gray; white when weathered	0-3
2.	Dolomite, yellowish brown, much shattered and unevenly	
	bedded	6 - 8
1.	Dolomite, red-brown, heavy but unevenly bedded, exposed	4-6

Numbers 1 and 2 are, in a sense, complementary. Where one thins the other thickens and the two aggregate twelve feet exposed. Not the slightest trace of organic remains could be found. Southward and southeastward the beds are cut out within 100 yards by the Coal Measure shales only to come into view again a quarter of a mile down the branch on the terrace of the Iowa. Beyond Union the Kinderhook beds are carried below the river, but reappear west of Liscomb in Marshall county.

HUMBOLDT COUNTY.

The Kinderhook limestone beds outcrop near the Minneapolis and Saint Louis railway in the southern part of the city of Humboldt and present an almost continuous exposure on the river for more than a mile. The same beds outcrop near the Chicago and Northwestern railway north of the city, and near Rutland about five miles to the northwest. The section exposed below the dam in Humboldt is given below:


4.	Alluvial	wash,	variable	in	thickness;	on	top	of	terrace	about	- 3
----	----------	-------	----------	----	------------	----	-----	----	---------	-------	-----

- 3. Limestone, oölitic, rather coarse grained, gray to white ... 10
- Limestone, compact, gray-white, a gradation from No. 1, but fewer fossils present and apparently less brecciated....
- 1. Limestone, brecciated and filled with casts of fossils, chiefly brachiopods, very compact and brittle in outcrop; bedding planes not apparent; exposed above low water.....

The section rises toward the town and the oblite probably shows a greater thickness than is indicated in the above section. All of the beds dip perceptibly up stream. An average sample was taken from the above section and analyzed. The result is given below:

Insoluble	50
Iron oxide and alumina 1.	12
Calcium carbonate	20
Magnesium carbonate 2.	00
Total	.82
Analyzed by A. O. Anderson, from sample collected by C. M. Morga	n.

At Rutland, along the south bank of the river, is one of the most conspicuous rock exposures in the county. The section exposed here is correlated by Macbride with the lower beds in the Humboldt section. The ledges are nearly in horizontal posi-



F16. 28.—Shows 'chipstone' weathering characteristic of the compact layers in the Kinderhook limestone in Humboldt county. (Photo by Macbride). 25

385

FEET.

GEOLOGY OF IOWA QUARRY PRODUCTS.

tion, attain a maximum of twenty feet in thickness, and can be traced about one mile east where they disappear. Westward they give place to the Saint Louis in section 23 in Avery township. Outcrops apparently referable to the same horizon are known at other points in Rutland township. The bedding planes in the Rutland limestone are not very apparent. The rock breaks up into irregular sharp angled spalls and is very hard.

The Kinderhook limestone was used formerly in the manufacture of lime for local use, but no lime is produced at the present time.

MARSHALL COUNTY.

The Kinderhook immediately underlies the drift over the northeast one-third of Marshall county, and extensive outcrops may be viewed along the Iowa river in the vicinity of Quarry and LeGrand, along Nicholson creek at Rockton, and on Timber creek, about two and one-half miles southwest of Quarry. All of the leading exposures are near the trunk lines of railway which cross the county, and all are connected by switches extended from these lines.

In the southeastern portion of the state, there are extensive outcrops of the Kinderhook, notably at Burlington, which consist of shale, fine-grained sandstone, and sub-crystalline limestones, of which the first and last members are the most important. In Marshall county, the calcareous beds greatly predominate. Five fairly well defined divisions can be recognized readily, the lowest member of which is a shale which resembles the shale member in the pit of the Granite Brick Company, at Burlington. This is overlain by a fine-grained, blue to gray calcareous sandstone which is in turn followed by beds of oolite. Above the oolite, cherty magnesian limestones are present in considerable thickness, and completing the section are the brown to gray sub-crystalline limestones.

The Kinderhook shales are not exposed in Marshall county, but are present in well sections which penetrate the indurated rocks. The basal member exposed is the fine-grained sandstone which appears only in the eastern portion of the county. The leading quarries develop the oblite and the magnesian limestone,

although all of the members above the shale have been exploited to some extent. The most extensive section in the county is exposed north of LeGrand, near the Iowa river. The following sequence of beds may be observed at this point:

		FEET.
18.	Loess, interstratified sands and silts below	16
17.	Bowlder clay oxidized a deep brown and containing bowl-	
	ders much decayed	5 - 10
16.	Limestone, sub-crystalline, pebbly	3
15.	Oölite fine-grained, with many brecciated grains	4
14.	Limestone, gray, slightly oölitic	23
13.	Limestone, gray above and yellow below	2
12.	Limestone, buff, magnesian, rather heavily bedded, bisected	
	by chert band about four feet from the base	9
11.	Limestone, mixed gray, blue and buff, breaks very irregu-	
	larly ("Brindle" of the quarrymen) really an intra-forma-	
	tional conglomerate	$3\frac{1}{2}$
10.	Chert	ł
9.	Limestone, soft, yellow, arenaceous; in thin layers; earthy	1.5
	in places	$2\frac{1}{2}$
8.	Chert	<u></u>
7.	Limestone, blue, variegated to yellow-brown	6
6.	Chert	14
5.	Fossil-breccia with lenses of crystalline calcite	1
4.	Limestone, buff, magnesian, fine even texture and massive; cherty concretions scattered promiscuously throughout.	
	One quite persistent band of chert about four feet from the	
	base	12
3.	Limestone, blue, variegated to brown, hard, conchoidal frac-	1-
0.	ture, in heavy layers	34
2.	Oölite, in layers 14, 12, 8, 9, 6, 36, 26, 24 and 42 inches in	. 04
	thickness	15
1.	Sandstone, fine-grained, blue, calciferous, in part shaly, ex-	
	posed	10
	1,	

The beds dip gradually to the southwest, and as the ground rises in that direction, are soon carried below the surface of the river. Near Indian Town in Tama county, the base of the oolite lies more than twenty feet above the water level. At the northeast quarry above LeGrand, it is about ten feet above the water level, while in the west quarries, both the oolite and the sandstone lie below the bed of the river. At the west quarry, the upper members in the above section are better developed. Number 16 shows a thickness of about twelve feet. At Rockton only numbers 14, 15 and 16 are exposed, and the beds are more shattered and weathered than their equivalents in the LeGrand quarries. The section exposed near the Iowa Central railway is second only in importance to the Quarry and LeGrand sections. The beds exposed are as follows:

		FEET.
8.	Loess, sandy below	. 10
	Bowlder clay (Kansan)	
6.	Limestone, brown, sub-crystalline, thinly bedded, and rubbly above, heavier below	,
5.	Limestone, yellow, brittle, with occasional small caverns dec	-
	orated with concretionary calcite	. 11
4.	Limestone, blue, hard, brittle	. 2
3.	Oölite in three layers, 8, 22 and 6 inches respectively	. 3
2.	Limestone, gray brown, with layers of blue, sub-crystalling	е
	limestone interbedded	. 6
1.	Limestone, gray-blue, close textured, soft when first exposed weathered portion, yellow; layers vary from 6 to 18 inches	,
	very evenly bedded, magnesian	. 12

The colite in the Timber creek section is undoubtedly the equivalent of the colite exposed at Rockton, and the upper colite of the LeGrand section. Numbers 1 to 6 in the Timber creek section find their counterparts in 12 to 16 in the LeGrand section, with the possible exception of Number 5, which was not certainly recognized farther north and east.

The differences in physical properties and coloration are largely if not wholly due to differences in the weathering. The Timber creek beds are in large part below the water level, and the prevailing colors of the beds developed are shades of blue and gray, while the tones of yellow and buff which prevail in the east quaries at LeGrand are believed to have been brought about through the action of weathering agencies. The hardness of the Timber creek stone increases materially on exposure.

Kinderhook beds are also exposed northwest of Liscomb, near the center of section 2.

QUARRY INDUSTRY.

The Kinderhook beds have been exploited mainly in the vicinities of Quarry and LeGrand, and Timber creek. Quarries were operated formerly at Rockton, but have been abandoned for some years. Stone has also been taken out along the river, near Liscomb, for local use only.




PLATE LIII-Typical section in quarry of LeGrand Quarry Company, Quarry, Marshall county, Iowa.

MARSHALL COUNTY.

LE GRAND QUARRY COMPANY.

The pioneer in the quarry industry, as well as the largest company operating in the county at the present time, is the Le Grand Quarry Company, with its central office in Marshalltown. The company owns and operates quarries at Quarry and Timber creek.

Quarry. Three quarries are connected with the C. & N. W. railroad, by branch lines at this point. Active operations were begun as early as 1860, when a limited quantity of building stone and lime was produced. Two years later the railway tracks were extended into the quarries, and the company has operated continuously ever since. The manufacture of lime was discontinued some years ago.

The quarry plant is provided throughout with the most approved machinery. The equipment consists of a steam crusher, gang mills, steam drills, derricks, lathes and planers; and quarrying and stone working are carried on according to modern methods. The LeGrand beds in their entirety have been exploited to some extent, though the position of the blue sandstone renders it almost unavailable at present. (See LeGrand section.) The oolite and upper magnesian limestone layers afford the most valuable products, although the chert beds and shattered limestones along with the debris consequent to quarry operations, are worked up into riprap, concrete, railway ballast, etc., and constitute an important source of revenue to the company.

The chief building stones put upon the market are known commercially as oölitic limestone, Iowa marble, Iowa caen stone, and blue limestone.

The basal blue sandstone has not been sufficiently explored and tested to warrant definite statement as to its merits as a structural material. Small quantities of the stone have been removed from the east quarries and used as paving in the streets of Marshalltown with some promise of satisfactory results.

There are two grades of oolitic limestones. The lower layer measures three and one-half feet in thickness and is coarse grained. The upper twelve feet is of finer texture and consists of layers of the following thicknesses, respectively, from below

upwards: 24, 26, 36, 6, 9, 8, 12, and 14 inches. The oolite is ouarried only at the two east quarries, the dip of the beds and the slope of the river carrying the layers below the bed of the stream before the west quarry is reached. Formerly, the coarse, heavy basal layer was used for constructional purposes, but of recent years, experience has demonstrated that it suffers disintegration when exposed for a season to atmospheric conditions. The fine-grained layers are close, even-textured, and stand the test of time well. This is shown not only in artificial structures where the blocks have maintained their angularity against sunshine and storm for more than a quarter of a century, but better still in the natural exposures where these layers stand out in bold relief. The oblite is composed of small, rounded, concretionary calcareous grains embedded in a semi-crystalline matrix of cementing material of the same composition. Many of the concretions contain small angular siliceous grains. The unaltered rock is of a gray-blue color, while the weathered portion assumes a yellowish hue. Certain of the layers are highly fossiliferous, and take a high polish. This variety is known commercially as fossilite marble, and is much prized for interior decorative purposes. Such slabs need to be selected with some care, for small grains of iron pyrite are often present and produce brown stains when exposed to the weather.

The upper portion of the magnesian limestone furnishes both the Iowa "marble" and the Iowa carbonate "caen stone," the former containing a higher percentage of magnesia than the latter. The Iowa marble occurs in heavy beds from two to three and a half feet in thickness. The unweathered or slightly weathered portions are plain, light buff in color, while the weathered layers are of a deeper color and beautifully veined with iron oxide. The stone receives a high polish, but like other limestones, does not retain it when exposed to atmospheric agencies. It is used extensively for paneling and all sorts of inlaid work, and gives good satisfaction when kept dry. It also makes a first class dimension stone.

The caen stone is similar in color to the marble, but it is softer, more tenacious and of lower specific gravity. It is especially adapted for carvings and moldings.

MARSHALL COUNTY.

A ledge of blue limestone lies between the chert beds and the oolite and a similar ledge immediately overlies the chert beds. This limestone is very hard, compact and somewhat irregularly bedded, which renders quarrying and working rather difficult. The stone is used to some extent as a coursing stone and is very durable, but its intractable character renders its production expensive, and it is used mainly for ballast and concrete.

The brown sub-crystalline limestone with its interstratified oölitic layers affords some good dimension stone and would be considered desirable for foundations in regions where building stone is scarce, but by far the greater quantity is transported to the crusher.

The LeGrand Quarry Company has also de-Timber Creek. veloped an extensive quarry in Timber creek. A side track is laid in from the Iowa Central railway and the plant is well equipped with modern machinery. The beds worked are the same as those at Quarry, from the magnesian limestone upwards. As has been mentioned, the magnesian limestone here differs in color from its homologue at Quarry and LeGrand. At the latter places shades of buff prevail, while at the Timber creek quarries the chief beds are a gray-blue with occasional layers in part light yellow. The fact is emphasized that the predominating color in the unaltered LeGrand beds is a gray-blue, which is changed to tones of buff and yellow through weathering agencies. Here as in other places, the magnesian layers succumb less readily to disintegrating forces than the associated beds, and as a consequence stand out prominently in natural quarry faces.

The upper oölite and brown sub-crystalline limestone are of more importance here than at the exposures along the Iowa river.

TESTS OF THE LEGRAND STONE.*

The principal varieties of the LeGrand stone were subjected to three series of tests, viz.:

1. Strength and ratio of absorption to determine the compactness of the stone, and hence its ability to withstand the atmospheric agencies.

^{*}The mechanical tests were made in large part by Messrs. G. W. Zorn and J. W. Elliott under the personal supervision of Prof. A. Marston, in the department of Civil Engineering of the lowa State College. The chemical analyses were made for the Survey by Prof. G. E. Patrick.

2. Freezing and thawing alternately, and carefully noting the loss in weight and strength; and hence determining the tendency of the stone to disintegrate or weaken under the action of frost.

3. Chemical analyses to determine the relative amounts of desirable and deleterious constituents present.

The two-inch cube was used throughout because of its convenience in handling and as it is the unit generally adopted by investigators along this line. Great care was exercised in the preparation of the cubes in order to guard against the production of incipient fractures through the impact of tools and the consequent lessening of the strength. The blocks were sawed out with the diamond saw and then reduced to the proper dimensions by grinding. The results are tabulated in the subjoined tables.

TABLE I,

MECHANICAL TESTS.*

		0)	sions			tking n Lbs.		l Per e Inch	
Number	Kind of Stone	Height of cube	Surface dimensions	Area	Spalling be- gan	Failure	Spalling be- gan	Failure	Remarks
$ \begin{array}{r} 4\\5\\6\\22\\23\\43\\16\\27\\24\\11\\12\\15\\26\\28\end{array} $	do heavy bedded do "" do thinly bedded. Oölite, light, southeast quarry do heavy bedded. †Iowa marble, plain, west quarry do Blue limestone, northeast quarry do Fossiliferous limestone, N. E. quarry do do fossiliferous limestone, N. E. quarry do	$\begin{array}{c} 2.02\\ 1.97\\ 1.96\\ 2.05\\ 1.97\\ 2.00\\ 1.98\\ 2.00\\ 2.00\\ 2.00\\ 1.99\\ 2.00\\ 2.00\\ 1.99\\ 2.00\\ 1.99\\ 2.00\\ \end{array}$	$\begin{array}{c} 2.00 \pm 1.98 \\ 1.96 \pm 1.96 \\ 2.00 \pm 2.04 \\ 2.00 \pm 2.00 \\ 2.00 \pm 2.00 \\ 1.98 \pm 1.97 \\ 2.02 \pm 2.04 \\ 2.02 \pm 2.04 \\ 2.02 \pm 2.04 \\ 2.02 \pm 2.02 \\ 2.00 \pm 2.02 \\ 2.00 \pm 2.00 \\ 2.00 \pm 2.00 \\ 2.00 \pm 2.00 \\ 2.00 \pm 2.02 \\ 2.00 \pm 2.$	$\begin{array}{c} 4.00\\ 3.96\\ 3.84\\ 4.08\\ 4.00\\ 4.00\\ 4.00\\ 4.12\\ 4.06\\ 4.08\\ 4.04\\ 4.00\\ 4.00\\ \end{array}$	39,400 42,000 57,000 38,000 60,500 42,000 63,300 43,700 58,300	46,680 53,800 59,300 39,400 52,000 53,000 47,120 63,300 37,060 63,300 37,060 63,300 37,060 37,060 66,400 38,700	11,875 13,636 10,260 10,280 14,250 9,500 14,685 14,685 10,500 1,582 10,925 14,430 9,773	11,600 13,450 14,900 10,260 12,740 14,250 12,080 15,120 9,128 16,435 9,773	 Failure accompanied by much shattering. do do do do apples of the Iowa marble broke in such a way as to show much elasticity. 63,000 lbs. applied, no effect. 63,000 lbs. applied, no effect. Sustained 65,800 lbs. without further rupture. Beyond capacity of machine to crush. Sustained 65,800 lbs. without further rupture.
33 34	dowest quarry Blue limestone, Timber creek do	$1.98 \\ 2.00$	1.98x2.00 1.98x2.00	3.96	28,000	34,500 33,200	7,070 7,320	8,712 8,383	

*An Olsen testing machine was used in making these tests. The specimens were placed between two steel plates, the upper being fixed, while the lower was free to oscillate in a hemispherical protuberance, which fitted accurately in a well lubricated socket, thus distributing the pressure equally when the parallelism of the cube faces was imperfect. The load was applied at a uniform rate. †Tests made under the direction of Prof. G. W. Bissell, Dept. of Mechanical Engineering, I. A. C.

.

395.

TABLE II.

FREEZING TESTS.*

			sions			king n Lbs.		d Per e Inch	t in	
Number	And of stone	Height of cube	"Surface dimensions	Area	Spalling be- gan	Failure	Spalling be- gan	Failure	Loss in weight per cent	Remarks
20 21 38 44 46 19 17 18 14 3 29 30 32	Oölite, fine-grained, N. E. quarry 2dodoOölite, fine-grained, S. E. quarry 1dodododododoBlue limestone, northeast quarry 2Fossiliferous limestone, N. E. quarry 2dodofossiliferous limestone, west quarry 1doBlue limestone, mortheast quarry 2Blue limestone, N. E. quarry 2dodoImage: State of the state	.08 .99 .02 .96 .92 .00 .00 .00 .98 .98 .97	$\begin{array}{c} 2.00 \times 2.08 \\ 1.97 \times 2.00 \\ 2.00 \times 1.96 \\ 1.97 \times 1.97 \\ 2.02 \times 2.02 \\ 2.00 \times 2.00 \\ 2.04 \times 2.02 \\ 1.98 \times 1.97 \\ 2.00 \times 2.02 \\ 1.97 \times 2.00 \\ 2.04 \times 2.02 \\ 1.99 \times 1.96 \end{array}$	$\begin{array}{c} 4.16\\ 3.94\\ 3.92\\ 3.88\\ 4.08\\ 4.00\\ 4.12\\ 3.90\\ 4.08\\ 3.94\\ 4.12\\ 3.91 \end{array}$	26,000 50,000 34,000 50,000 42,600 38,000 55,600 35,900 30,500	60,000 55,700 56,500 52,700 51,700 1,700 40,000 35,000	6,250 12,690 8,673 12,890 12,255 10,650 9,225 14,035	$\begin{array}{c} 14,280\\ 15,230\\ 14,210\\ 14,560\\ 13,850\\ 13,175\\ 12,550\\ 15,360\\ 14,560\\ 14,900\\ 9,710\\ 8,950\\ \end{array}$	0.0013	Sustained 59,400 lbs. Very slight spall at 26,000 lbs. Loud report and cube much shat- tered. do Broke with a loud report. do do 59,400 lbs. applied without effect. 59,400 lbs. applied without effect. 59,400 lbs. sustained. Weak report. do

*The cubes were placed in distilled water until completely saturated, after which the specimens were encased in cotton batting saturated with distilled water and placed in wooden trays, eight by eight inches and two inches deep, provided with wire bottoms. The trays after being securely packed were placed in the refrigerator and kept at a temperature of irom 17 to 19° F. for 48 hours. Then they were removed from the refrigerator and subjected to a temperature of 70° F. for twenty-four hours. This process was repeated six times. The specimens were afterward subjected to refrigeration and thawing tron times; but the conditions were less constant than in the first six. In the later series the minimum temperatures ranged from 21 to 32 \cdot F. The above table shows that the blocks suffered no appreciable loss in weight or strength during the investigation. It is highly probable that lower temperatures would have given very different results.

	ΤA	BLE III		
ABSORPTION	AND	SPECIFIC	GRAVITY	TESTS.

		Loss of Quarry Water Through Drying— Weight in Gs.			Water Absorbed After Immersion, Expressed in Percentages, over Dry Weights				gravity	r cubic 08.	
Number	Name of Stone	0 hours	1 hour	5 hours	1 hour	3 hours	24 hours	144 hours	Specific gra	Weight per foot in lbs	Remarks
018469780320925	Oölite, fine-grained, northeast quarry do Oölite, south quarry do do Iowa marble, west quarry do Blue lime-stone, northeast quarry do Fossiliferous limestone, northeast quarry do Blue limestone, Timber creek do	$\begin{array}{r} 323.10\\ 309.40\\ 320.90\\ 348.70\\ 344.00\\ 353.86\\ 311.00\\ 340.91 \end{array}$	$\begin{array}{c} 350.70\\ 348.79\\ 334.99\\ 333.79\\ 326.30\\ 327.70\\ 309.00\\ 319.20\\ 348.21\\ 343.78\\ 353.40\\ 310.90\\ 340.46\\ 320.36\\ 285.36\\ \end{array}$	$\begin{array}{c} 350.58\\ 348.63\\ 334.97\\ 333.63\\ 325.63\\ 322.47\\ 308.01\\ 318.20\\ 348.19\\ 343.52\\ 353.20\\ 310.87\\ 340.38\\ 320.00\\ 285.15 \end{array}$	$\begin{array}{c} 0.85\\ 1.56\\ 1.20\\ 0.71\\ 1.50\\ 2.33\\ 1.81\\ 2.31\\ 0.48\\ 0.72\\ 0.22\\ 0.06\\ 0.22\\ 2.03\\ 4.00 \end{array}$	$\begin{array}{c} 1.59\\ 3.26\\ 1.50\\ 1.85\\ 1.96\\ 3.02\\ 2.43\\ 3.06\\ 0.86\\ 1.01\\ 0.50\\ 0.84\\ 3.01\\ 4.67 \end{array}$	$\begin{array}{c} 2.66\\ 3.95\\ 2.50\\ 2.11\\ 2.55\\ 3.60\\ 3.31\\ 3.97\\ 1.86\\ 1.72\\ 0.70\\ 1.65\\ 1.64\\ 3.17\\ 5.41\\ \end{array}$	$\begin{array}{c} 2.75\\ 4.05\\ 2.61\\ 2.20\\ 2.64\\ 3.87\\ 3.57\\ 4.37\\ 2.02\\ 1.79\\ 0.77\\ 1.79\\ 3.36\\ 5.65\\ \end{array}$	2.77 2.60	⁹ ⁹ ^{153.2} ^{173.0} ^{162.5} ^{144.0}	Average.

MARSHALL COUNTY.

TABLE IV.

CHEMICAL ANALYSES OF LEGRAND STONE.

Constituents.	Fine-grained oölite.	Blue lime- stone.	Iowa caen stone.	Iowa marble, plain.	Iowa marble, colored.	Stratified limestone.
Hygroscopic water (loss at 100° C.).	0.03	0.09	0.06	0.04	0.06	0.04
Combined water (expelled by igni-	15903421/				1.000	
tion)	0.13	0.21	0.15	0.19	0.12	0.12
Suica and insoluble	0.77	0.96	1.24	0.80	0.89	1.22
Carbonic acid (CO ₂)	43.62	43.30	43.79	44.85	44.76	43.85
Alumina (Al_2O_1)	0.05	0.07	0.18	0.14	0.15	0,14
Iron (Fe ₂ O ₃)	None	None	0.15	0.15	0.31	0.26
Iron (FeO)	0.09	0.27	0.09	0.19	0.10	0.09
Lime (CaO)	55.05	54.85	50.56	45.42	45.39	50.42
Magnesia (MgO)	0.28	0.28	3.70	8.21	8.28	3.96
Manganese oxide (Calc. as MnO)		0.08			ALTERNATION AND	Trace
Phosphoric acid			Trace	Trace		
Totals	100.02	100.11	99.92	99.99	100.06	100.10

PROBABLE COMBINATIONS.

Water Calcium carbonate (CaCO ₃)	98.30	97.95	90.28	0.23 81.11	81.05	$0.16 \\ 90.04$
Magnesium carbonate (MgCO ₃) Silica and silicates} Alumina, iron oxide, etc. }			7.77			8.08 1.72
Totals	100.00	100.00	100.00	100.00	100.00	100.00

TAMA COUNTY.

While the Kinderhook beds are believed to lie immediately beneath the drift over practically the entire county, outcrops are limited to a comparatively small area along the middle western border.

Essentially the same members which have been noted in the better sections at Quarry and LeGrand in Marshall county are exposed in Tama county, but in Tama they are more weathered. The Stevens quarry near the southwest corner of section 8 of Indian Village township, about one and one-fourth miles west of Butlerville, may be taken as fairly typical. The section is as follows: TAMA COUNTY.




FIG. 29.—View in the Stevens' quarry in section 8, Indian Village township. The thin layers at the very top are limestone. The sand and impure limestone layers between contain numerous nodules of chart.

STEVENS QUARRY SECTION, BUTLERVILLE.

	SIEVENS QUARKI SECTION, BUILERVILLE.	FEET.
15.	Gray crinoidal limestone which weathers into thin pieces	1
14.	Crinoidal limestone, gray in color, with numerous fossil fragments	2
13.	Fissile limestone in thin layers, few fossils	4
12.	Brown magnesian limestone with layer of chert nodules two inches in thickness at the top	분
11.	Bed of rather soft, friable sandstone, much water seamed	
	and containing numerous chert nodules, fossils few	7
10.	Arenaceo-magnesian limestone, fine-grained and quite hard, brown in color, layers 8 to 12 inches in thickness; contain- ing casts of a species of Chonetes, Productus, Rhynchonella	
	and Spirifer	4
9.	Bed of incoherent, brown, fine-grained sand	1 <u></u>
8.	Band made up of chert nodules	f
7.	Impure arenaceo-magnesian limestone, few fossils	$1\frac{1}{12}$
6.	Bed composed largely of nodules of chert carrying a layer of sand, 3 inches in thickness	1
5.	Magnesian limestone containing some fine-grained yellow sand	18
4.	Bed similar to number 5 above	11
3.	Layer of massive oölite weathering into small bits and bearing numerous fossils among which appear Orthothetes crenistra, Spirifer biplicatus, Spirifer cf. extenuatus and Straparollus latus.	7
	0.000000	,

2.	Layer similar to number 3 above in lithological characters	12211
	and fossil contents	41
1.	Layer of light gray oölite similar to numbers 2 and 3 above	3

FFFT

The oolite rests on the argillaceous sandstone exposed in other sections in the vicinity and at the base of the northeast quarry at LeGrand. The beds here exposed correspond to the coarse-and fine-grained oolite and the magnesian limestone beds of the Marshall county sections.

West of Montour in the southwest corner of section 21, Indian Village township, there are exposed in a small ravine:

		LULI.
3.	Reddish brown clay, pebbly	4
2.	Oölite, light gray, fossiliferous	6
1.	Oölite, similar in every respect to number 2 above	$3\frac{1}{2}$

This is the abandoned quarry of the Oxford Lime Company. The oolite was formerly used in the manufacture of lime and considerable quantities were made at this place.

Other sections appear along the Iowa river toward LeGrand, and along Sugar creek in Carlton township and Deer creek in Spring Creek township. No new facies are presented.

WASHINGTON COUNTY.

The upper magnesian layers of the Kinderhook outcrop along South English river and its immediate tributaries, but they have little to commend them for structural purposes. They have been developed, however, to a limited extent near Riverside and Wassonville, and have been used for rough foundation work, well curbing and even for bridge stone, ordinary dimension stone and caps and sills. The stone is rather soft and not pleasing in appearance.

The Osage Limestone.

The Osage limestone occupies a triangular area in the southeastern portion of Iowa, the base of the triangle resting on the Mississippi river from Louisa to Lee counties, and the apex extending to the northwestward, reaching Keokuk county. Beds referred to this stage of the Lower Carboniferous are most extensively and typically developed in Des Moines county and especially in the vicinity of the town of Augusta. Five fairly well defined sub-stages may be recognized and as all are well represented in Des Moines county, their detailed descriptions appear in the discussion for that county and a repetition is unnecessary here. It may be said, however, that the indurated beds are chiefly limestones and that these supply the most important quarry rock in the southeastern portion of the state.

DES MOINES COUNTY.

Limestones and shales which have been referred to the Osage stage of the Lower Carboniferous immediately underlie the drift over by far the larger portion of the county. The limestones greatly predominate, although the shales become prominent near the top of the series.

For convenience of discussion the Osage, as developed in Des Moines county, may be divided into five fairly well defined members: the Lower and Upper Burlington limestone; the Montrose cherts; the Keokuk limestone, and the Keokuk and Warsaw shales.

The limestones are prevailingly pure, crinoidal and cherty throughout. The first and fourth members are heavy-bedded and coarsc-textured, while the second and third are generally thinly, often irregularly bedded limestones.

The two divisions of the Burlington are the most conspicuous formations in the county, and form the steep bluffs which face the Mississippi, and its leading tributaries for a short distance above their debouchures, along the entire length of the county, and the Skunk river across the larger portion of the county's width.

The Lower Burlington occupies about fifty feet in vertical section, including about twenty feet of calcareous shales at the top. The limestone is coarse-grained, sub-crystalline, varying from pure white to brown or rusty in color, and occurs in rather heavy beds, especially near the base. Normally the rock is gray, the rusty brown being due to water staining. It is often quite cavernous. The upper shaly horizon carries much chert in concretions and bands and some calcareous ledges. The limestone is suitable for structural materials throughout, while the shale is practically worthless.

The Upper Burlington lies in thinner beds, and is more cherty and more shaly throughout than the lower member.

The most typical section of the Upper Burlington is shown in the Miller quarry, just above Cascade.

SECTION AT THE MILLER QUARRY.

		FEET.
8.	Loess	12
7.	Drift	3
6.	Limestone and chert	8
5.	Limestone, brown and white, banded with chert, thinly bedded	6
4.	Limestone, gray and white, heavily bedded	10
3.	Shale, blue, argillaceous, fossiliferous	2
2.	Limestone, heavily bedded, white	5
].	Shale, blue, exposed	4

The majority of the quarries in the county are developing the Upper Burlington limestone. Quarries may be opened at almost any place in the faces of the bluffs fronting the larger streams, and excellent transportation facilities both by rail and water are often available. Some of the more representative quarry sections are appended herewith.

CITY QUARRY, NEAR MAIDEN LANE AND SEVENTH STREETS.

		FEET.
6.	Loess	12
5.	Drift	2
4.	Limestone, white, rather brittle, thinly bedded	3
3.	Limestone, yellowish, heavily bedded	5
2.	Limestone, poorly bedded, with considerable sandy clay and	
	chert	2
1.	Limestone, white, solid bed	6

The quarry supplies stone suitable for curbing and other dressed stone from numbers 1 and 3. The waste from these layers and from numbers 2 and 4 can be used for macadam and other crushed stone purposes.

Extensive quarries were operated by the government at Picnic Point about two miles south of Cascade. These quarries are now idle. The quarry section exposed is as follows:

PICNIC POINT QUARRY SECTION.

7.	Loess and drift up to	15
6.	Linestone, very cherty, brown, sub-crystalline, chert weathers	
	yellowish	10

DES MOINES COUNTY.

		FEET.
5.	Limestone, brown, encrinital, sub-crystalline, chert mainly in	
	two zones; much weathered and cavernous in places	10
4.	Limestone, oölitic, somewhat shattered	15
3.	Sandstone, argillaceous and calcareous, heavy-bedded when	
	fresh; weathers decidedly shaly above; occasional large	
	cherts in upper portion	5
2.	Limestone, concretionary zone, white and blue limestone,	
	weathers yellow, and breaks up into thin, irregular layers	9
1.	Sandstone, argillaceous, white, washes on exposure, and ap-	
	parently is pyritic; has a decidedly sulphurous odor, ex-	
	posed	10

About one and one-half miles below the Government quarries, some quarrying is being done. Lime was burnt here and two kilns in a fair state of preservation still mark the site. The beds exposed are practically the same as these at the Picnic Point outcrop.

North of Burlington good outcrops are of somewhat less vertical extent, but equally numerous. In Flint River township a quarry on the northwest quarter of the southeast quarter of section 25 may be taken as a type and is given below:

LOFTUS QUARRY SECTION.

		FREL.
6.	Loess	4
5.	Drift	10
4.	Limestone, thinly bedded, with considerable chert	8
3.	Limestone, sub-crystalline, irregular, heavily bedded	10
2.	Limestone, white, solid bed	6
1.	Limestone, dark gray, somewhat irregularly bedded, exposed	4

All of the inducated rocks may be referred to the Upper Burlington. The beds may be viewed still farther to the northwest in Pleasant Grove township. In an old quarry on the northwest quarter of section 12, the following beds may be made out:

PLEASANT GROVE SECTION.

		FEET.
9.	Loess and drift	10
8.	Limestone, heavily bedded	6
7.	Limestone, rather brittle and poorly bedded	2
6.	Limestone, white, heavily bedded	6
5.	Shale, yellow, or calcareous sandstone	2
4.	Limestone, gray, irregularly bedded	4
3.	Chert	1
2.	Shale, or yellow sandstone, calcareous	2
1.	Limestone, thinly bedded	3

403

VEET

,

Stone is supplied to Pleasant Grove, Washington, and a large part of Yellow Springs and Franklin townships from these quarries. The stripping increases rapidly back from the face of the bluff, and quarrying has been and is carried on in a very desultory manner.

The Montrose cherts while present in numerous outcrops do not contribute materially to the natural wealth of the county. Commercially they are suitable only for crushed stone products. They are best exposed along the Skunk river. The chert beds rise to the north and only rather unimportant detached areas are known.

The Keokuk limestone occupies a broad belt across the southwest portion of Des Moines county, covering about one-fourth of its superficial area. This limestone is distinguished from the Burlington, lithologically, by its prevailingly blue color, less crystalline texture, and greater compactness.

The Keokuk limestone is a heavy-bedded, reasonably pure calcium carbonate well adapted for structural purposes. It is less quarried than the Burlington, on account of greater overburden and poor transportation facilities.

A representative section may be viewed in the vicinity of Augusta, where both the Montrose cherts and Keokuk beds are well shown. The sequence is as follows:

AUGUSTA SECTION.

		FFET.
4.	Drift	8
3.	Limestone, bluish, encrinital in places, clay partings, often	
	highly fossiliferous (Keokuk)	20
2.	Chert, white, thinly bedded, with thin irregular bands of	
	limestone (Montrose)	30
1.	Limestone, white, coarse-grained, encrinital (Upper Burling-	
	ton), exposed	12

Farther up the Skunk river the Saint Louis limestone and Coal Measures come in, and the Keokuk beds dip below the level of the stream. Small quarries have been worked from time to time in Danville and Union townships, but these were of local interest only. In many of the outcrops, cherty material is so abundant that the stone is practically worthless save for crushed stone purposes.

KEOKUK COUNTY.

The Osage limestone is believed to occupy a triangular area in the northeast corner of the county and several patches are known to occur in the interior of the county. The most important outcrops may be seen along Rock creek and Skunk river north to northwest of Ollie. The formation rises forty feet above the river. The stone varies from light brown or white to gray in color. It is medium to coarse-grained, sub-crystalline and lies in ledges usually three to ten inches in thickness, separated by clay and chert bands. It is highly fossiliferous, oftentimes consisting largely of a shell breccia and fragments of crinoid stems. The most extensive section occurs in the vicinity of Manhattan Mills. The following sequence was determined by Bain:

		FEET.
7.	Soil and drift of indefinite thickness	2 - 40
6.	Sandstone, quartzose, in part calcareous, soft, yellow	14
5.	Limestone, finely brecciated	1
4.	Limestone, compact, gray, cherty	20
3.	Limestone, earthy, brown, containing numerous chert nodules	15
2.	Limestone, coarse sub-crystalline, blue and gray in color,	
	fossiliferous, in ledges 9 to 20 inches thick, separated by	
	shales 6 to 8 inches in thickness; bands of chert nodules 3	
	to 10 inches thick near the top	26
1.	Limestone, as above	

Numbers 1 and 2 in the above section belong to the Osage, the first being exposed in the Weber quarry near the mill, while number 2 comprises the chief formation in the Cook quarry. Number 3 is referred to the Springvale beds, and outcrops above the quarry tracks, while numbers 4 to 6 inclusive belong to the Verdi beds of the St. Louis stage and are exposed along the old right of way leading to the Cook quarry.

The railway switch has long since been abandoned and the steel removed. Quarrying is carried on only to supply the local demand. In a local quarry still in operation, the following beds are displayed:

		FEET.
4.	Loess, waste and drift	1 - 5
3.	Linestone ledge, similar to number 1	11
2.	Limestone, thinly bedded, concretionary and cherty; shaly	3
1.	Limestone, blue-gray, evenly bedded, about five ledges ex-	
	posed, varying from 6 to 12 inches in thickness; sometimes	
	there is a shaly parting near the middle; fossiliferous	3

Numbers 1 and 3 afford a good quality of stone for coursing and rubble work. The several other exposures of Osage limestone present no new features.

LEE COUNTY.

The Osage limestone comprises a very considerable portion of the country rocks in Lee county and forms the greater part of the vertical extent of the bluffs on all of the streams bordering the county. In the interior it is largely overlain by the Saint Louis and the Coal Measures.

It includes quite a diversity of beds which for convenience in discussion are divided into three groups of limestones which are separated by shales and chert beds. The lowest member is generally known as the Burlington, which many investigators have divided into Upper and Lower Burlington. This is separated by chert beds from the middle member, the Keokuk limestone, which in turn is separated by shales and geode beds from the uppermost member, known as the Warsaw.

The Lower Burlington, while composed in part of heavy beds of sub-crystalline limestone, is unimportant in the present connection as it comprises only a narrow strip along the base of the Skunk river bluffs north of Wever and a few miles east of the town of Augusta in the northeastern part of the county.

The Upper Burlington is very similar in character to the Lower Burlington, but usually occurs in thinner beds and carries a greater abundance of chert in irregular nodules and thin bands. The Upper beds are best exposed in the bed of Skunk river at Augusta. The flinty beds of the Upper Burlington are sometimes called the Montrose cherts. They appear along the Mississippi river from Montrose to Keokuk. Between these points they constitute the bed of the river and cause the obstruction to navigation known as the Des Moines rapids. While both members of the Burlington afford good material for constructional purposes, neither is sufficiently accessible to merit extended notice.

A quarry has been opened in the Burlington limestone, west of Wever. The beds worked are as follows:

LEE COUNTY.

		FEET.
5.	Soil and drift	4
4.	Limestone, brownish, thinly bedded, with some chert, en-	
	crinital	14
3.	Limestone, white, rather soft, somewhat cherty in places	1 t
2.	Limestone, yellowish	2 1
1.	Limestone, hard, brown, encrinital, heavily bedded, exposed	2

Other openings have been made in the near vicinity but while the stone is durable and pleasing in appearance, the aggregate annual output has never been large and is practically *nil* at this time.

The Keokuk beds are typically developed in Lee county, but at the same time their surface area is relatively small. These beds occupy the larger portion of Denmark township and a part of Washington. In addition thin beds are exposed in the bluffs facing all of the larger streams. Along the Des Moines river, while the Keokuk is present above the water-line, it is largely obscured by heavy talus slopes. In general the formation consists of twenty-five to forty feet of coarse-grained, bluish, often crinoidal limestone, overlain by rather more than thirty feet of shales, generally known as the geode beds. Chert is quite prevalent through the limestone, while some beds are somewhat argillaceous and from these two causes, many of the layers are unfit for dimension stone, but are serviceable for crushed stone purposes. The best layers for dimension stone are known as the "White ledge" which is quarried in Keokuk and vicinity. The heaviest beds and thinnest partings are near the base, while the beds become thinner and more argillaceous in character near the top, grading into the geode beds above.

The geode beds are of small importance in the discussion of "quarry products" save as a possible source of shales suitable for use in the manufacture of Portland cement. The lower half is made up largely of more or less inducated calcareous shales with some chert and occasional bands of limestone, graduating downward into the limestone below. The upper half is more argillaceous, sometimes slightly arenaceous and less calcareous and slakes more readily under weathering influence than the lower portion. The siliceous and calcareous concretions give name to the formations and are quite generally, although not universally, present in southeastern Iowa. The Keokuk limestone has always been a large contributor to the stone output of the county. Numerous quarries have been opened, and it is this horizon which affords the greater portion of the quarry rock in the vicinity of the city of Keokuk. As a rule the formation is compact, rather hard, often sub-crystalline rock, of an ashen or bluish gray color. It presents an even to conchoidal fracture.

The Warsaw beds comprise a buff magnesian limestone at the base, in a massive layer often ten to twelve feet in thickness; blue arenaceous shales with intercalated limestones in thin bands, and at the top a buff, sandy limestone locally called "sandstone." These beds are typically developed at Warsaw, a town five miles below Keokuk on the Illinois side of the river.

The quarry rock of the Warsaw is chiefly a magnesian limestone containing some sand and small pebbles. It is generally called sandstone. The principal quarries are located at Sonora on the east side of the river. The rock occurs in a massive layer ranging from six to twelve feet in thickness, is bluish to yellowish in color when first taken out of the quarry, but, on exposure to the weather for some time, it changes to a buff or brown. The stone has been used in the building of the locks and many of the most important structures in the city of Keokuk. It has also been used in pier and bridge work. It is very durable and highly prized for all grades of dimension and cut stone work. The principal quarries in the county are located near the city of Keokuk, within half a mile of the railway bridge crossing the Des Moines river, and near Ballinger, above the city along the Mississippi river.

Of the numerous sections of Osage available, only sufficient are selected to illustrate the principal features of the beds. There is an almost continuous outcrop of these beds in and about the city of Keokuk and facing the principal streams on the three sides of the county.

The Tigue quarry, a short distance west of the Rand lumber yard, is one of the oldest openings in the vicinity. It has been in operation for more than forty years. The section is as follows:

LEE COUNTY.



PLATE LIV-Quarry at McGavic mill, Keokuk.

LEE COUNTY.

		FEET.
4.	Soil and drift	8
3.	Limestone, thinly bedded, with considerable calcareous shale	e 6
2.	Limestone, more massive than 3	. 9
	Limestone, rather sandy, with shaly partings, exposed to rail-	
	way track	. 1 4

In the west part of the city of Keokuk, along Soap creek for a distance of fully one mile, quarries have been opened at a number of points. The section exposed near the mouth of Soap creek is given below:

	F	ΈEΤ.
8.	Soil and drift of variable thickness.	
7.	Shale, cherty	6
6.	Shale, calcareous, with intercalated beds of limestone; some	
	geodes present	8
5.	Limestone, drab, impure, heavily bedded, shaly below	12
4.	Limestone, light colored, with nodular masses of chert; the	
	"white ledge"	3
3.	Limestone, argillaceous and massive, with spheroidal masses	
	of calcite, sometimes carrying millerite	5 - 6
2.	Limestone, coarse, gray, encrinital, cherty	3
1.	Limestone, with chert in irregular beds, exposed	5

North of the city about one-fourth mile north of Ballinger station on the C. B. and Q. Railway, the Tucker and McManus quarry displays the following beds:

7.	Soil, loess and drift	0-10
6.	Limestone, weathered, soft, yellowish above, blue-gray be-	`
	low; yields some rubble where protected; somewhat	
	cherty	10 - 15
5.	Limestone, shaly	1
4.	Limestone in two heavy beds, the upper about three and	
	the lower three and one-half feet in thickness, separated	
	by a one foot shaly parting; fossiliferous and sub-crystal-	
	line	71
3.	Limestone, cherty, sub-crystalline, similar to 1, somewhat	
	irregularly bedded; where sufficiently free from chert yields	
	good rubble stone	8
2.	Limestone, evenly bedded, gray-blue, sub-crystalline	1븅
1.	Limestone, chert present as bands and nodules, irregularly	
	distributed throughout, exposed	6

In this quarry the beds dip to the northwest. Numbers 2 and 4 furnish the best dimension stone. Only hand methods are used in quarrying, although a steam drill is employed. Power for drilling is supplied by an ordinary traction engine. The waste stone is loaded in cars with removable beds. The car

411

FFFT

beds are swung up to a Gates crusher by means of the only derrick used in the plant. All of the stone below the weathered zones is utilized. The crushed stone is graded by being passed through a cylindrical screen. Storage bins are provided for the larger sizes. The dust is removed by a belt conveyer and dumped on the ground. In addition to crushed stone, rubble and dimension stone are produced. This is the most important quarry in the county at this time.

LOUISA COUNTY.

The underlying, indurated rocks that are exposed in Louisa county belong almost exclusively to the Kinderhook and Osage stages of the Mississippian. The Kinderhook beds consist chiefly of soft clays and impure limestones, with occasional strata of sandstone. The Osage is represented by the heavier, more durable beds of the Burlington limestone. Exposures are found in the southern and southwestern portions of the county. They appear to best advantage in the bluffs west of the Mississippi and south of the Iowa river in Elliott, Wapello and Morning Sun townships. Outcrops are also common along the streams in Columbus and Elm Grove townships.

The best stone comes from the Upper Burlington beds and all of the present working quarries make use of these strata. The lower beds were formerly worked on the property of J. D. Anderson, just south of Elrick Junction, but this rock is usually too much weathered to furnish durable building material. The principal quarries are located near Morning Sun on Honey creek and on Long creek and its tributaries.

The Chas. B. Wilson quarry, one and one-half miles east of Morning Sun in the southwest quarter of section 28, affords a characteristic section of the Upper Burlington. The following details are based in part on data found in the *Geology of Louisa County*.*

		FEET.
6.	Disintegrated crinoidal limestone, brown to yellow	$3\frac{1}{2}$
5.	Partially weathered crinoidal limestone containing some chert;	
	ledges 4 to 6 inches thick, fair stone	2
4.	White chert, nearly fails in places	Ŧ

* J. A. Udden, Iowa Geol. Survey, Vol. XI, p. 76.

LOUISA COUNTY.

		FEET.
3.	Yellowish fine-grained limestone, containing open pockets	
	often lined with botryoidal calcite or quartz crystals, soft	
	and can usually be crumbled to a powder in the fingers	1 - 3
1.	Coarsely crystalline pure limestone, light brown to bluish	
	white; in ledges from one foot above to massive three-foot	
	ledges below; stylolitic jointing very common; free from	
	chert	6

The quarry base is about twenty-five feet above low water in Honey creek. This depth consists largely of cherty limestone in part obscured. A face approximately one-fourth mile in length has been opened on both sides of the stream and a large amount of stone removed. With the exception of the upper few feet, there is little worthless material in the section, and numbers 1 and 3 especially afford a most excellent stone for any of the finer grades of work. A considerable acreage is available at this point, both to the east and west of Honey creek, over which there is no drift and little else to require much dead work in stripping.

A similar succession is found at the W. C. Bryant quarry just south of the Iowa Central track in the southeast corner of section 29. Seven and one-half feet of number 1 are quarried, and the opening has reached such a depth that number 2 is quite firm and unweathered. It is seen to be a coarsely granular and fossiliferous brown limestone similar to number 3, save for the presence of numerous geode cavities. The heavy beds furnish suitable stone for heavy foundations, bridge piers, and other masonry work, besides walls and finishings. The white stone does not, however, split with uniformity in any direction except along well defined lines of stratification.

The stone is handled in this quarry by derrick to wagons and some is shipped from Morning Sun.

Number 1 in these quarries is an unusually pure limestone as shown by the chemical analysis, given herewith, of a sample from the Wilson property.

Insoluble	1.60
Iron oxide and alumina $(Fe_2O_3 + Al_2O_3)$	1.20
Lime carbonate (CaCO ₃)	97.02
Magnesium carbonate (MgCO ₃)	.32
Hygroscopic moisture	.34
- Total	00.48

The very low magnesia content commends the stone for the manufacture of Portland cement. It would also make, without doubt, an excellent grade of white lime.

Both the Wilson and the Bryant quarries are conveniently located for transportation of the output by rail. The stone is of high quality and limitless quantities are available. The territory to be supplied is principally the counties to the westward of Louisa which are heavily drift laden and possess no building stones of their own.

The Ackenbaum quarry is located in the northwest quarter of section 27, Morning Sun township. The beds here consist of about three feet of overlying disintegrated crinoidal limestone, associated with the lighter colored heavier beds as exposed on Honey creek. The latter are beds coarsely crystalline to saccharoidal in texture. A stylolitic structure is common but the rock splits irregularly and with no greater facility along such lines of jointing. The stone outcrops for some distance along Gospel run and at the quarry face is covered with but one to three feet of loess-like soil. Immediately back from the streams, however, there is a heavy drift covering.

There are a number of small quarries situated along Long and Buffington creeks in Columbus and Elm Grove townships respectively. The old Wasson, now C. J. Gipple, quarry, in the low terrace along the south bank of the south branch of Long creek in the northwest corner of section 23, Elm Grove, affords the following section:

		FEET.
9.	Soil in small amount which does not thicken materially for several rods from quarry face.	
8.	Limestone, badly shattered, containing much chert below	7
7.	Disintegrated limestone carrying much chert. Worked back in the hill, becomes a fairly firm rock of bluish color and crystalline texture; separates into ledges of 6 inches to 1	
	foot	3
6.	Yellow, disintegrated limestone, in part solid and coarsely	
	crystalline	3
5.	Blue shale, calcareous	1
4.	Band of chert, fossiliferous, persistent, used for building rock.	
	A maximum of	1
3.	Yellow, badly disintegrated crinoidal limestone with geode	
	cavities, in part a crumbling brown sand	4
2.	Yellowish, partially disintegrated but usable limestone	11
1.	Crinoidal white limestone, in ledges from 6 to 10 inches.	

VAN BUREN COUNTY.

No. 1 is not now in sight but has been taken out to a depth of twelve feet as the principal quarry rock. The base of the full quarry face would therefore, be somewhat below water level in the creek.

These same beds crop at an indefinite number of points in this vicinity on.Long creek and in section 14 of Elm Grove township on Buffington creek.

J. L. Thurston takes out a small amount of stone near the northwest corner of section 14, and J. E. Gray and J. M. Marshall quarry the same "white" beds in the north part of section 3, Columbus township. At the Marshall quarry, considerable stone has been quarried in the past and there is less stripping needed than at other observed points where quarrying is done.

Western Louisa county in general, is heavily drift laden and the rocks are exposed only at infrequent intervals along the streams.

VAN BUREN COUNTY.

Both the Upper and Lower Carboniferous series are represented in the rocks of Van Buren county; the former by the Lower Coal Measures or the Des Moines stage and the latter by the linestones of the Saint Louis, the shales and linestones of the Keokuk and the Montrose cherts of the Burlington sub-stage. Exposures occur chiefly along the Des Moines river and its tributaries, although a few outcrops of the Saint Louis are to be seen along Cedar creek and branches, near the northeast corner of the county.

The beds belonging to the several stages and formations bear the customary relations to each other. Between the Des Moines and the Saint Louis is a major unconformity and evidences are to be observed of a break in sedimentation between the Saint Louis and the Keokuk beds. A marked anticlinal with its crest at Bentonsport brings the Burlington cherts into view in the channel of the Des Moines river between Bentonsport and Bonaparte. A maximum of forty feet of these beds is exposed, but they disappear both to the north and south within narrow limits. The Burlington consists of beds of chert with occasional bands of limestone or calcareous shale but affords in this county no quarry products.

GEOLOGY OF IOWA QUARRY PRODUCTS.

Keokuk beds:—This member is exposed along the Des Moines from the mouth of Rock creek in Washington township to the southeast corner of the county. It is found exposed in only a narrow belt along the river, where it is usually overlain by the limestones of the Saint Louis. The formations belonging to the Keokuk sub-stage in Van Buren county consist of the Keokuk limestone below, the Geode shales and, at the top, the Warsaw shales. C. H. Gordon writes as follows regarding the Keokuk limestone, its distribution and character:

"The Keokuk limestone makes its first appearance in the extreme southeastern part of the county on a small branch on the south side of the river. About six or eight feet are exposed, and quarried to a limited extent. The next appearance is at the mouth of Reed creek, where about ten feet of bluish gray limestone, coarse, sub-crystalline and mostly thin-bedded, are exposed. As the strata rise toward the west, lower beds come into view, and are seen well up in the bluff below Bonaparte, with nearly thirty feet of the Burlington chert beds below. The lime-




FIG. 30-Davis quarry, west of Bentonsport, Van Buren county. Heavy beds of magnesian sandstone (Warsaw Sandstone).

VAN BUREN COUNTY.



PLATE LV-Old quarry opening in Bentonsport, Van Buren county, Iowa.

stone has been quarried at several places here, but it contains large quantities of chert. Much of the rock is also shaly and the bedding of the better quality of rock is quite variable. At Bentonsport at one time, quarrying was carried on quite extensively. The principal quarry bed is from five to eight feet above the base of the division and perhaps represents the same ledge as that quarried at Keokuk and there termed the "white ledge''. The upper layers at the quarry are thinner. The horizon between the thicker and thinner beds is marked by a series of undulations of one of the beds remarkable for their regularity. The vertical interval of the unduations does not exceed ten inches, while the horizontal interval does not vary much from fifteen feet throughout the whole extent of the quarry. On the opposite side of the river the rocks are well exposed for some distance up Bear creek, and show essentially the same characters as elsewhere in southeastern Iowa."*

The limestone has been quarried at a number of points in the vicinity of both Bonaparte and Bentonsport but most extensively at the latter place, where the following is the approximate section:

		FEET.
7.	Geode shales, at quarry face	10 +
6.	Argillaceous limestone, carrying much chert and some geodes	2
5.	Blue-gray limestone in thin ledges with interbanded black	
	shale and numerous chert bands	8
4.	Persistent bed, blue, crystalline, fossiliferous limestone with	1
	usually a band of cbert	1^{1}_{6}
3.	Calcareous, dark gray shale	. 1
2.	Heavy bed, clean, blue-gray, coarsely crystalline	$1\frac{1}{2}$
1.	Calcareous shale.	

The quarry face is intermittently open in the bluff above the town for one-fourth of a mile. The base of the quarry is about forty feet above water in the river and twenty feet higher than the railway track which runs at the foot of the bluffs. Numbers 2 and 4 only have been used, and these have furnished stone for bridge piers and riprap. The stone has not proved very durable in exposed positions. It is believed, however, that all the beds might be used for crushed stone and the situation is suitable for such an industry. The exposures are in general covered with the geode shales and heavy drift.

^{*} Geology of Van Buren County, Iowa Geological Survey, Vol. IV, p. 211.

Equivalent beds have been worked by the Chicago, Rock Island and Pacific Railway Company, three-fourths of a mile east of the town, but they are no louger used.

In the vicinity of Bonaparte the Keokuk limestone is occasionally quarried for local use. The following layers are to be seen in the southeast quarter of the southwest quarter of section 9, Bonaparte township:

		FEET.
3.	Drift	3-10
2.	Limestone, blue, irregular, thin-bedded; intermixed with	
	layers of shale; fossiliferous, cherty	71
1.	Linestone, blue, hard, cherty, thick-bedded, main quarry	
	rock; exposed	6

.....

FEET.

FEET.

Farther up Mack creek the fine-grained yellow limestone appears and has been quarried at a few points.

WASHINGTON COUNTY.

Limestone beds referable to the Osage outcrop at numerous points in a belt which crosses the middle portion of the county in an east and west direction. Quarries have been opened northwest of Washington and north of Wellman. The Eckels quarry, located on the southwest quarter of section 2, township 75 north, range VIII west, presents one of the best sections between Washington and West Chester and is given below.

ECKELS QUARRY.

3.	Loess			12
----	-------	--	--	----

color, running in ledges from 3 to 20 inches in thickness... 20

Other quarries in the neighborhood display less extensive sections and present no new features of importance. Chert bands are quite common in all of the quarries and in one of the quarries an earthy to arenaceous bed carrying calcareous geodes may be viewed. North of Wellman, near Dayton, an old quarry shows the following indurated beds:

- 2. Limestone, brown, coarse, sub-crystalline, fossiliferous.... 1
- 1. Limestone, blue to gray, finely sub-crystalline, fossiliferous.. 4

The stone very closely resembles that quarried in the Washington district. Openings have been made at other points, but are of local interest only.

DES MOINES COUNTY.

The Saint Louis.

The Saint Louis stage of the Lower Carboniferous has been separated by Bain into three sub-stages. The lowest of these, the Springvale beds, comprises a limestone formation varying from earthy or argillaceous limestones as developed in Keokuk county at the type locality to massive limestone beds in Henry county. As a rule the beds are not important as a source of quarry products. The middle member, or Verdi beds, is exceedingly variable in composition and texture, ranging from sandstones to shales or limestones. The different kinds of sediments give place one to another, horizontally, so that a stratum that is shale in one part of the exposure may be represented by sandstone or limestone at no great distance to the right or left. No important quarries belong to this horizon. The uppermost member, or Pella beds, is the most uniform in character and is fairly persistent over considerable areas. The beds are usually quite pure limestones, are of good thickness and evenly bedded. The Pella beds comprise the most important member of the Saint Louis stage from an economic standpoint.

DES MOINES COUNTY.

The Saint Louis limestone covers a small area in the southwest corner of the county. The principal outcrops occur in the valleys of Long and Cedar creeks and the Skunk river. The beds comprise, in descending order, a white clay marl; gray flag-like limestone; brown, arenaceous limestone; and a concretionary and brecciated limestone.

The gray, coarse-grained limestone is regularly bedded, and occurs in thin, flag-like layers from two to five inches in thickness. It is quite compact and outcrops on Long and Cedar creeks north of Augusta, where some quarrying has been done.

The brecciated limestone is a very fine-grained, compact limestone, light blue or ash-gray in color, and breaks with a well marked conchoidal fracture. The fragments are all more or less angular and vary in size from microscopic particles to blocks several feet in length. They are firmly embedded in a matrix of a hard, greenish, calcareous clayey material which weathers more readily than the limestone fragments. As far as known the flagstone member of the Saint Louis is the only one which has been quarried and the beds as a whole are much less important from an economic standpoint than their equivalents in Lee county.

LIME.

All of the major divisions of the Lower Carboniferous rocks developed in the county contain beds suitable for the manufacture of lime. This is especially true of the Osage stage. Lime has been manufactured at a number of points, notably in the vicinity of Burlington, Augusta and along Flint river. Two kilns, in a fair state of preservation, still stand near Patterson. No lime was produced during the past year.

HAMILTON COUNTY.

The Saint Louis limestone comprises the only available beds in the county which are sufficiently inducated to be used for structural purposes. On account of the distribution of the Coal Measures over almost the entire county and the great thickness of the drift, exposures are limited to the immediate vicinity of Beone river from a short distance above Webster City to section 31 in Independence township. Along a small creek which flows into the Boone river just below the mill in Webster City, a quarry has been opened and operated more or less continuously for a number of years. The section which can be made out is as follows:

SWANSON QUARRY.

FFFT

		PEEI.
5.	Loam and drift	2
4.	Sandstone, clayey, fissile, ash-gray in color	2
3.	Limestone, impure, thinly bedded, much weathered, in places	
	altered to a calcareous, arenaceous clay	4
2.	Limestone in fairly heavy beds, with occasional quartz geodes	4-5+
1.	Sandstone, light colored, somewhat friable but in places hard	
	enough to be used for structural purposes, exposed	4

Number 2 constitutes the principal quarry rock, and was formerly much used locally, and is practically the only native stone available for structural purposes. It is a fairly pure limestone, of fine, even texture, varying from a gray to a yellowish buff. It shatters when subjected to changes of temperature when wet, but gives good service when put in the wall dry. The upper

members exposed are rather inconstant and in places are absent, the drift here resting directly on number 2.

While similar sections are exposed both up and down the river from the Swanson quarry, the excessive overburden, the small thickness and the indifferent quality of the beds make quarrying on a commercial scale impossible.

The phase of the Saint Louis exposed in Hamilton county closely resembles its development in Story county and probably represents the Verdi sub-stage, which is typically exposed from Marion to Washington counties.

HENRY COUNTY.

The various sub-stages of the Saint Louis limestone immediately underlie the glacial debris over practically the entire county. The Coal Measures fringe the south and west borders more or less interruptedly, with small patches in the interior, and two narrow bands of the Osage limestone are exposed along the Skunk river in the south central and southeast portions of the county.

The lowest member, or Springvale sub-stage, is dolomitic in character, occurs in heavy beds, and affords material suitable for heavy masonry. The best sections occur in Baltimore township, and to a less extent in Jackson and Center townships. As a rule, the beds suitable for structural purposes are under a heavy overburden and can be quarried only at great expense. The following sections will serve as fair examples.

Section about one mile east of Lowell, in Baltimore township, north of wagon road:

		FEET.
7.	Clay, reddish colored and gravelly	6
	Limestone, impure, rusty brown	2
5.	Limestone, brown, magnesian, similar to 4	4
4.	Limestone, magnesian, obscurely laminated	$3\frac{1}{2}$
3.	Limestone, brown, magnesian, in layers three to seven inches thick	8
2.	Limestone, fine-grained, magnesian, brown, in layers one to three feet thick	10
1.	Limestone, variable, partially concealed down to geode beds of Keokuk sub-stage	9

The heavy dolomitic beds would undoubtedly give good service for heavy masonry, but have been but little developed and are not readily accessible.

The middle member of the Saint Louis, the Verdi, as developed in the county, is characteristically variable in composition, texture and structure, and has little to commend it commercially save for crushed stone purposes. It has not up to this time been exploited on its own account. It has been worked only to a limited extent in connection with the beds above and below.

The uppermost member, or Pella beds, is the most widely distributed and most generally accessible of any of the divisions of the Saint Louis and has been more extensively developed than any other formation in the county. While the quarrying industry amounts to but little at the present time, large quantities of stone have been produced by the quarries near Mt. Pleasant, along the Keokuk and Western division of the Chicago, Burlington and Quincy Railway. The old Winter quarry, located in the south bank of a small stream emptying into Big creek from the north, near the railroad bridge in the southeast quarter of section 17, Center township, shows the following section:

12.	Drift, reddish brown
n.	Limestone, gray, weathered, shaly
10.	Linustone, light gray, compact, layers ten to twenty inches in thickness
9.	Limestone, gray, evenly bedded, in layers two to eight inches in thickness
8.	Limestone, gray, flaggy, two to four inches in thickness
7.	Limestone, fine-grained, in undulating layers one to three
	feet thick
6.	Limestone, fine-grained, gray, brecciated, in places much
	shattered
5.	Sandstone and shales in lentils and irregular beds
4.	Limestone, light colored, arenaceous, in places flexed and
	often brecciated
3.	Chert in a band rather than in nodules
2.	Limestone, impure, yellowish; the upper portion in thin
	layers, the lower a single bed three feet in thickness
1.	Laminated beds, one to three inches in thickness, consisting
	of brown, magnesian layers above, thin layers of oölitic
	limestone in central portion and arenaceous magnesian
	limestone below

HUMBOLDT COUNTY.

The upper surface of number 1 presents numerous domeshaped elevations ranging from two to four feet in height and ten to twenty feet in diameter. Both 1 and 2 show well defined ripple marks in places.

The Pella beds are exposed at numerous other points, but on a less extensive scale than in the above section, and do not present any new features worthy of mention. While quarries have been opened and operated from time to time in practically every township in the county, those in the vicinity of Lowell, Salem, Oakland Mills, and Mt. Pleasant are the most important.

LIME.

All of the limestone when burned yields a usable grade of lime. In the early history of the country, sufficient lime was produced to supply local consumption. In recent years, however, the increased cost of wood fuel, the modern plants at other places, combined with cheap freight rates, have conspired effectively to put an end to the local industry.

HUMBOLDT COUNTY.

The Saint Louis limestone appears at several points along both branches of the Des Moines river and in Weaver township. It forms a solid foundation for a large portion of the city of Humboldt, as the cellars of many of the principal buildings were excavated in it, and, it is said, produced enough stone to build their own walls. The stripping or overburden of soil and drift is so thin in places that these limestone beds afford a natural pavement. The Saint Louis overlies the Kinderhook unconformably, although good natural exposures showing the contact are scarce. The most extensive section in the county appears along the east bank of the river, near the south line of the county. The beds are as follows:

9.	Drift of variable thickness.
8.	Sandstone, probably Coal Measures
	Limestone, in thin layers, arenaceous
6.	Limestone, heavy-bedded, containing angular fragments of
	lithographic stone
5.	Shale, with pockets of clay; variable in thickness; a thin part-
	ing 1
4.	Limestone, hard and dense 4

FFFT

FEET.

2 4

- 3. Limestone, regularly bedded, more or less arenaceous, about
- 2. Talus to water level.....
- Limestone, soft, whitish or bluish in the bed of the river. On exposure turns brown or yellow and washes readily under rain. Occurs in layers six to eight inches thick, and is said to overlie blue shales.

Number 1 has been quarried in the bed of the river for local use. Number 7 is the most characteristic and clearly defined member of the series. It occurs in layers three to four feet thick, is unevenly bedded, more or less brecciated and breaks off in large blocks as undermined by erosion of the thinner beds below. This particular horizon also outcrops in sections 31 and 32 in Grove township.

The Bull quarry near the center of Humboldt exposed the following section:

		FEET.
3.	Drift and soil	1 - 2
2.	Limestone, thin-bedded, with flinty layers, passing into beds	6
	of clay	. 2
1.	Limestone, blue, evenly bedded, of variable texture	6

Number 1 rests unconformably upon the subjacent limestone, which is supposed to belong to the Kinderhook. Other exposures of the Saint Louis limestone occur at the "Sandstone Quarry" in Rutland, and at several points in Avery and Weaver townships. The best beds usually available at all of these places, occur in medium to heavy ledges, are comparatively pure calcium carbonate, and yield a fair to superior grade of building stone, which has been used extensively in bridge piers and abutments, foundations and walls of some of the best buildings in the county.

JEFFERSON COUNTY.

Jefferson county belongs to the region of thick drift, which, according to Udden, averages one hundred and fifteen feet in thickness over the entire county. Both the drift and the Coal Measures have been completely removed by the principal streams in Penn, Walnut and Lockridge townships in the northeast, and to a less extent in Round Prairie, Cedar and Liberty townships bordering on the south line of the county. Numerous outcrops of Saint Louis limestone appear in all of these townships. As a rule, such exposures are of small extent and often much obscured by the heavy talus almost everywhere present. While the county has produced a large quantity of stone for local use, and is capable of producing much more, there is not a single worker in the county who depends upon the quarry industry for a livelihood.

The following sections will give a fair idea of the natural resources of the county along this line.

Walgren's Quarry, southwest quarter of the southeast quarter of section 3, Lockridge township.

		FEET.
4.	Soil and drift of variable thickness.	
3.	Clay and marl, yellow	$-3\frac{1}{2}$
2.	Limestone, dark gray, porous, somewhat cherty in places	. 7
1.	Limestone, grayish yellow, exposed	. 5

Monson's Quarry, northeast quarter of the northwest quarter of section 8, Lockridge township.

FEET.

FEET.

6.	Soil and drift of variable thickness.	
5.	Limestone, compact, fine-grained, almost lithographic in	
	texture, pyritic	1\$
4.	Limestone, soft, gray, in thin beds	2
3.	Limestone, gray, in a single ledge	$2_{\frac{1}{2}}$
2.	Limestone, dark gray, compact and slightly bituminous	늘
l.	Marl, blue, shaly, exposed	ł

Numerous sections are exposed along Walnut and Burr Oak creeks and their tributaries in the three northeastern townships. The hard beds are quite generally brecciated and are associated with marly and shalp layers.

In the southern portion of the county outcrops are fewer. Near the south line of Round Prairie township, a quarry has been opened in the southwest quarter of the southeast quarter of section 34. The section is given herewith.

4.	Soil and drift of variable thickness.	
3.	Marl, gray, fossiliferous	2
2.	Limestone, white, with a ledge of very fine, almost litho-	
	graphic texture	2
1.	Limestone, gray, in ledges varying from six inches to one foot	
	in thickness, with shaly parting near the middle	5

Other exposures occur in Round Prairie, Cedar and Liberty townships. Quarrying has also been done to the northeast of the center of section 10, in Liberty township. The beds worked are as follows:

FFFT

		FEEL.
7.	Soil and drift of variable thickness.	
6.	Shale, green, pockety, belonging to Coal Measures.	
5.	Limestone, gray, weathering into rounded bowlders, in places	
	with small crevices filled with calcite, fossiliferous	4
4.	Marl, light colored, with occasional stone concretions, fossilif- erous	2
3.	Limestone, gray	
	Marl, similar to number 4	3
1.	Limestone, gray, pyritic	3

Practically all good quarry stone belongs to the Pella beds, and comprises heavy ledges of compact limestone, alternating, especially above, with seams of greenish, marly shales. Occasionally the limestone is slightly broken up and brecciated, but to a much less extent than the Verdi beds below. Some of the beds are almost lithographic in character. The beds are usually more or less pyritic throughout.

KEOKUK COUNTY.

The Saint Louis limestone immediately underlies the drift over three-fourths of the county. While its three divisions are represented, only the Verdi beds are of sufficient importance to merit consideration commercially. The Springvale beds have been recognized at Springvale Mills, in the upper portion of the Cook quarries north of Ollie, and at one or two other points along the Skunk river. These beds comprise a blue, earthy limestone of marked shaly character, which weathers readily into a soft, brown to buff limestone. It is magnesian and often presents an arenaceous facies. Clean cut exposures are rare on account of its weathering properties. The beds occasionally present a pseudo-conglomeratic character as seen in the Cook quarries. They rest unconformably on the Osage limestone, and aggregate twenty to twenty-five feet in thickness.

The middle member of the Saint Louis, the Verdi beds, covers the larger portion of the county, and affords the principal limestone outcrops, and the only limestone quarries in the county with the exception of those northwest of Ollie. Typical exposures may be viewed along both branches of Skunk river, English river, and along the creeks north and west of Sigourney.

KEOKUK COUNTY.

The beds present comprise fine-grained, light colored, calcareous sandstones in bands two to six feet in thickness, inter-bedded with the limestone. In places, however, clean sandstones of much greater thickness, up to thirty or even forty feet, with limestone above and below, are seen. The most usual type of linestone is of a light ash to buff color, fine-grained, exceedingly compact and hard, almost cherty in character. This is the limestone found inter-bedded with the sandstone. A second equally well known type comprises the brecciated beds. In these beds, the limestone is broken up into irregular fragments and cemented together. the whole forming a distinct calcareous conglomerate or breecia. The usual cementing material is calcareous, though ferruginous material is sometimes present. The rock fragments appear to possess the characteristics of the Saint Louis limestone itself. They vary greatly in size, ranging from grains a fraction of an incli in diameter to slabs and blocks four feet long and six to eight inches in thickness. The brecciated blocks are usually one or two inches in diameter. Local unconformities, false bedding, and other irregularities are not uncommon structural features.

A few of the numerous sections exposed are given below and are believed to be fairly representative.

The following beds are exposed in a railway cut about one and a half miles west of Ollie:

		FEET.
7.	Soil and bowlder clay	10
6.	Sandstone, cross-bedded, yellow, fine-grained; becoming	
	harder for six inches and apparently calcareous below	6
ā.	Limestone, compact	ž
	Marl and limestone	ŕ
3.	Limestone, fine-grained, grading into number 2	$\frac{1}{3}$
2.	Limestone, finely brecciated, in places almost oölitic	2
1.	Limestone, compact, exhibiting conchoidal fracture, exposed	
	to track	6

Several small quarries have been opened from time to time along Sugar creek near Showman station. Here the beds are very irregular and false bedding on a large scale is well shown. A typical section is about as follows:

		FEET.
6.	Soil and drift of variable thickness	0 - 30
5.	Lintestone in fairly even ledges	4
	Talus, shale or marl	

GEOLOGY OF IOWA QUARRY PRODUCTS.

		FEET.
3.	Limestone in heavy ledges, shaly below, shows a decidedly	
	concretionary facies when weathered	4
2.	Limestone, hard ledge, separated from number 1 by a shaly	
	parting, brittle and compact	1상
1.	Sandstone, cross-bedded and unevenly indurated, dip of bed-	
	ding planes inconstant, but ranging up to 35 degrees	10

Number 5 furnishes the principal quarry rock of the neighborhood. Number 2 apparently rests unconformably upon number 1.

Numerous small quarries have been worked at one time or another north and west of Sigourney. The Miller quarry located about two miles north of town may be taken as an example:

		FEET.
4.	Soil and drift almost <i>nil</i> at the quarry face, but thickens	
	greatly in the bluff	2^{+}
3.	Limestone, similar to number 1, with arenaceous to argilla-	
	ceous partings; less evenly bedded than 1 and weathers	
	concretionary; calcite lenses and nests present	3-6
2.	Sandstone, with shaly partings, fine-grained, and but slightly	
	indurated	2
1.	Limestone, hard and compact, gray, evenly bedded, beds	
	ranging from 4 to 12 inches in thickness; numerous pyritic	
	balls present, mostly weathered to limonite	6

The beds dip strongly to the east, and do not appear to be persistent in character. The stone crops of the region appear to rise about forty feet above the creek. The sandstone as a rule is the most conspicuous member, is heavily bedded but imperfectly indurated.

Outcrops in English river are less common than along the Skunk, but are in a general way, repetitions of those already given.

The quarries of the county, while numerous, are small and without exception, are of local importance only.

LEE COUNTY.

The Saint Louis limestone comprises some of the most important rock formations in Lee county, occupying about one-third of its superficial area. Numerous outcrops appear along the streams in West Point and Franklin townships, and in the bluffs below Montrose on the Mississippi and along the Des Moines above Sand Prairie.

LEE COUNTY.




PLATE LVI-a. Abandoned Santa Fe quarry east of Belfast, Iowa.
b. Principal quarry section southwest of Mt. Pleasant, Iowa.
c. Geode bearing shale, west of Farmington, Van Buren county, Iowa.

LEE COUNTY.

According to Keyes and Gordon, the Saint Louis consists of a lower magnesian or somewhat sandy limestone, grading at times into a calcareous blue sandstone and an upper white compact or granular limestone. A brecciated zone often separates the two members. From a study of the field relations of the above beds and those already discussed under the head of the Osage, it would appear that the upper or so-called Warsaw beds of the Osage are the same as the arenaceous member of the Saint Louis of Keyes and Gordon. Whatever the taxonomic relations of these beds may be, both members of the Saint Louis as given above are quarried to some extent, the limestone being the more highly prized, in the numerous outcrops available.

. The sections given below give a fair picture of the leading characteristics of the beds.

A mile west of Sand Prairie the Saint Louis appears in several ravines opening into the Des Moines valley, and from these some stone has been produced for local use. One-half mile above Hillsdale, the Santa Fe Railway worked extensively years ago. The section is shown as follows:

	3	FET
6.	Soil and drift	6 +
5.	Limestone, brecciated, with pockets of green clay, sometimes	
	rudely and coarsely stratified	30
4.	Limestone, blue, encrinital	3
3.	Shale, blue, calcareous	З
2.	Sandstone, blue, calcareous, with discontinuous beds of blue	
	shale; the principal quarry rock	8
1.	Shale, blue	15

The stone was used largely for bridge work; the rubble and small sizes were put through the crusher.

Just below Belfast some quarrying has been done. The stone was used largely by the Chicago, Rock Island and Pacific Railway for bridge work. The section quite closely resembles the Santa Fe quarry, though the sandstone horizon was more extensively developed. The section which may be seen at the present time is as follows:

BELFAST SECTION.

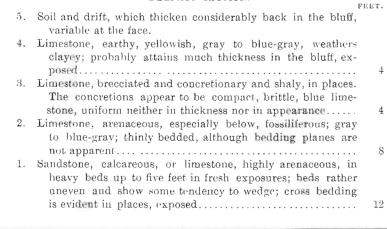




FIG. 31.-Section along the C., R. I. & P. Ry., below Beliast showing Warsaw sandstone below and St. Louis limestone above. Van Buren county, Iowa.

The base of the section is about four feet above the railway track. No quarrying is being done at the present time. About a fourth of a mile below the railway station in Belfast, twenty feet of plastic shales are exposed along a small creek entering the Des Moines from the east. The shale appears to be quite uniform in character throughout and lies clearly below the beds in the above sections. The section continues about one hundred yards up stream, where it is obscured by talus. Near the east end of the outcrop, a weathered cap-rock appears at just about the level of the Chicago, Rock Island and Pacific railroad track. The depth of the shales below the stream channel is unknown. An average sample of the shales was collected and analyzed. The analysis is as follows:

CHEMICAL ANALYSIS OF BELFAST SHALE.
Silica
Alumina 16.68
Ferric oxide
Line 10.04
Magnesia 3.69
Sulphur trioxide
Potash 1.96
Soda 1.16
Loss on ignition
Moisture
Total

Exposures of Saint Louis continue up the Des Moines river but almost no quarrying is done at the present time, and no new phases are shown.

One of the best sections exposed in the interior of the county is located along Sugar creek about one and a half miles east of the town of Franklin. The following beds are exposed:

GRANER QUARRY.

		FEET.
10.	Drift	10
9.	Limestone, white, granular, oölitic, even-textured, more or	
	less distinctly cross-bedded	\mathbf{s}
8.	Limestone, sub-crystalline	2
	Limestone, blue, concretionary	
6.	Shale, blue	7 1
5.	Limestone, granular, oölitic	6
4.	Limestone, brecciated	10
3.	Limestone, brown, arenaceous	8
2.	Shale, blue	10
1.	Shale, blue, with geodes	20

Beds 5, 7 and 8 dress well and have been used in making tombstones. Number 3 has been used for all kinds of rough masonry and for bases for monuments. All the layers were used formerly for manufacturing lime, but number 7 was the best for this purpose.

LIME.

While all of the limestone formations of the county have been used from time to time in the manufacture of lime, the Saint Louis was used most extensively. The chief lime centers were the city of Keokuk, and some localities east of Franklin and northwest of Denmark. The industry is practically extinct at the present time.

MAHASKA COUNTY.

All of the more important streams crossing the county have cut through the drift and overlying Coal Measures to the subjacent limestone, at least throughout the greater portion of their courses. The beds represented are believed to be equivalent to the upper beds in Marion county, which are generally known as the Pella beds. Small quarries have been opened from time to time at a number of points, mainly along the two branches of the Skunk river. Perhaps the most important quarry section may be viewed in the Mayer quarry about two miles north of New Sharon near the North Skunk. The section is as follows:

9.	Drift and Coal Measures of indefinite thickness.	INCHES.
	Limestone	6
7.	Limestone	. 5
6.	Limestone	. õ
5.	Limestone	. 14
4.	Limestone	20
3.	Limestone	. 8
2.	Clay-shale	. 6
1.	Limestone, exposed.	

The stone exposed is fine-grained, compact, ash colored to gray limestone, brittle and breaking with a conchoidal to uneven fracture. The above divisions represent ledges which are separated by clay partings. Less important exposures occur at Union mill and McBride mill on the North Skunk; near Peoria and near the Oskaloosa water works on the South Skunk; in the vicinity of Bellefountaine on the Des Moines river and along Muchakinock creek. The same thin-bedded, compact, brittle limestone characterizes all of the leading quarry exposures.

Lime was burnt in a small way some years ago but the industry was never of more than local interest.

MARION COUNTY.

The Saint Louis limestone appears only in the eastern half of the county and there only along the South Skunk and Des Moines rivers and their immediate tributaries. Only the two upper substages are exposed, the Verdi beds overlain by the Pella beds. The former beds are not persistent and comprise a rather complicated series of sandstones, cherty limestones, clays and shales. The upper beds are prevailingly limestones, fairly low in magnesia and other impurities. While both formations have been exploited to some extent, quarrying operations have been confined largely to the upper beds.

One of the most extensive sections exposed in the county occurs about two miles southwest of Tracy, on the southeast quarter of section 35 in township 76 north, range XVIII west. The sequence is as follows:

TRACY SECTION.

		FEET.
7.	Loess and drift of indefinite thickness	2-10
6.	Sandstone, argillaceous, much weathered and iron-stained	6
5.	Shale, arenaceous, variable in color and state of induration	4
4.	Limestone, argillaceous to arenaceous, weathers decidedly	,
	shaly	4
3.	Limestone, similar to 1, but harder; in a single heavy ledge	2
2.	Limestone, argillaceous, but hard and brittle, splits into thin	1
	layers on exposure; highly fossiliferous above and below	. 4
1.	Limestone, gray-blue, in heavy beds, finely brecciated, fossilif-	-
	erous and slightly crystalline; in three ledges	4

Numbers 1 to 4 inclusive are referred to the Pella beds. Numbers 1 to 3 are the principal ledges quarried and appear to be well adapted for dimension stone, rubble and possibly bridge stone. Number 2 yields a fair flagstone. The individual ledges in numbers 1 to 3 are uniform in thickness and appear to be persistent. The layers are fine-grained, oftentimes bluish when first exposed, but turn white when long exposed to the weather. Number 6 appears to be quite compact when fresh, and large blocks may be removed. When exposed to the atmosphere, the blocks disintegrate rapidly to a drab product resembling clay. It is highly fossiliferous throughout.

A switch of the Chicago, Burlington and Quincy railroad has been laid into the quarries. These have been opened up on the

north bank of Cedar creek for a distance of more than half a mile.

In the vicinity of the town of Harvey the limestones belonging to the Pella beds of the Saint Louis and the Lower Coal Measure strata are exposed at many points in the valley of English creek and along the west border of the Des Moines valley. They appear also in the hillsides along the ravines and small streams in sections 10 to 15, Clay township. All of the exposures of the Pella limestones observed in this vicinity are covered with a greater or less thickness of the Des Moines shales and glacial drift. As a rule the amount of these materials is so great as to prohibit the quarrying of the limestone. Prospecting has shown, however, that there are considerable areas in the north part of section 15 and the south portion of 10 where the limestone lies from but fifteen to twenty feet below the surface, and where the covering is said to consist largely of shales. This association of the shales and limestone is favorable to their use for cement manufacture. Near the southeast corner of the southwest quarter of section 10, eleven feet of thin bedded white and fairly uniform limestone outcrop in an old quarry face. One-eighth mile distant to the east the stone is seen at a higher elevation in the hillside. Test holes are reported to penetrate not over eight feet of worthless overburden over forty acres at this place, the remaining beds above the stone being clean shale. The limestone is reported by the driller to extend to a depth of twenty-two to twenty-five feet, which would bring the base of the bed near the level of the Des Moines flood plain.

Chemical investigations and burning tests of blends of the shale and limestone prove their suitability for making a good quality of Portland cement. A company is now engaged in exploiting the deposits and options are held on a large acreage lying mostly to the south of Harvey but including land also near the Rock Island railway on English creek. It is proposed to erect here a plant of large capacity and to make use of the Des Moines shales and underlying limestone that are found in this district. Transportation facilities on three railroads afford good outlets for the finished product. Coal is now being mined on land optioned by the company and prospecting shows the




PLATE LVII—a. Near view of quarry face, Tracy, Marion county, Iowa, showing Pella beds.
b. Miller quarry, about two miles north of Sigourney, Keokuk county, Iowa, showing Pella beds.
c. Local unconformity in Verdi beds, near Showman station, Keokuk county, Iowa.

MARION COUNTY.

presence of a heavy vein underlying contiguous territory which will furnish an abundant supply of a fair grade of fuel.

Good exposures of the Verdi beds may be viewed along the Skunk river in Lake township, especially in sections 23, 24 and 26. A composite section for the district shows the following beds:

6.	Loess and drift, of variable thickness.	FECI.
5.	Sandstone, buff, cross-bedded, lower part very soft	5
4.	Limestone, massive, cherty, breaks irregularly	4
3.	Sandstone, gray, soft to quartzitic in places	3
2.	Limestone, cherty	2
1.	Sandstone, massive, yellow, with interbedded arenaceo-	
	calcareous bands one-half inch to four inches in thickness.	
	These bands are very hard, compact, fine-grained, and are	
	more resistant to weathering than the sandstone, so that	
	layers stand out on weathered surfaces. Occasional irreg-	
	ular fragments of this limestone, 1 to 2 inches in diameter,	
	are found in the sandstone; exposed	20




FIG. 32-Exposure of Saint Louis limestone, near Harvey, showing Pella beds.

Number 4 is quarried to some extent, the product being used for rough masonry. The heavy overburden and the difficulty of producing regular blocks preclude any possibility of its extensive use as a coursing stone.

The Pella beds have been quite extensively developed at Durham and between Durham and Flagler; southwest of Pella on the Pella-Knoxville road, and north of Tracy. The quarry opened between Durham and Flagler, between the Chicago, Rock Island and Pacific and Chicago, Burlington and Quiney railways, shows the following sequence of beds:

		P P P P
5.	Loess and drift	З
4.	Limestone, thinly bedded	6
3.	Limestone, in well defined ledges, varying from 6 to 20 inches in thickness	24
2.	Limestone, soft, granular, of little value for structural purposes	1^{1}_{6}
1.	Limestone, very hard, breaks irregularly	З

.....

A twenty included energy the middle of number 3 is the principal layer in the quarry. It is coarse-grained, dark colored, but weathers white. The vertical joint planes are a sufficient distance apart to permit the removal of blocks of large size. Much of the product from this quarry and the old quarry northeast of Durham has been shipped to points along the Chicago, Rock Island and Pacific railroad as far east as Washington, Iowa. Most of the stone used for structural purposes and flagging in Pella has been obtained from two quarries located about one and one-half miles southwest of the town on the Pella-Knoxville road. The beds exposed are very similar to those which are shown in the preceding section, save that an extensive deposit of marl similar to that which occurs in the Tracy quarries overlies the limestone.

The Durham-Flagler section is almost exactly duplicated in a quarry opened on the southeast quarter of section 13, in Clay township, about three miles southeast of Harvey. The beds exposed here are as follows:

5.	Loess and drift, of variable thickness.	FEET.
4.	Limestone, thinly bedded, greatly fractured	5
3.	Limestone, in ledges varying from 4 to 20 inches in thickness	5
2.	Shale, black above and gray below, soft	11
1.	Limestone, thinly bedded, crystalline	1

MARION COUNTY.

Here as before a twenty inch ledge just below the middle of number 3 is the principal ledge in the quarry. It is granular in texture, with vertical joint planes from four to ten feet apart.

While the beds which comprise the Pella sub-stage are persistent and uniform in texture, and of convenient and sufficient thickness for building and other structural purposes, they will probably never be extensively developed on account of the small aggregate thickness of the beds which are usable as compared with the amount of overburden and worthless layers which must be handled. Some of the upper beds will not stand alternate freezing and thawing, and should not be used in permanent structures. The principal ledges, however, appear to withstand weathering indefinitely as indicated by their fresh appearance, both in natural quarry sections and in walls which have been exposed to the elements for more than twenty years.

The following tests were made by Professors Marston and Weems on specimens secured from the Tracy quarry:

Observe	Height In Inches	Cross Sec- tion Square Inches	Breaking Stress—Pounds Per Square Inch	
Stone			Spalling	Failure
No. 31, Saint Louis Limestone	1.95	4.12	7,300	9,500
No. 32, Saint Louis Limestone	2.00	4.20	5,200	9,900

CRUSHING TEST.

ABSORPTION TEST.

	Per Cent of Increase		
Stone	24 Hours	Week	Total
No. 31, Saint Louis Limestone	2.28	0.99	3.27

CHEMICAL COMPOSITION.

Calcium carbonate (CaCO ₃)	94.60
Magnesium carbonate (MgCO ₃)	3.17
Alumina (Al_2O_3)	0.49
Iron oxides (FeO+Fe ₂ O ₃)	0.17
Insoluble	1.57

Lime was burned in sufficient quantity to meet the local demand in the early history of the county, but the industry has been abandoned.

POCAHONTAS COUNTY.

But a single exposure of the indurated rocks is known in this county. The Saint Louis has been quarried for a number of years two miles north and one mile west of Gilmore. The quarry is now owned and operated by Andrew Bull. The opening is far less extensive than formerly, but the following beds may be observed:




Fig. 33-Saint Louis limestone beds as they appear near Gilmore, Iowa.

POCAHONTAS COUNTY.

	FEET.
Soil, sand and gravel	5
Crystalline limestone, light brown in color; cavernous due to weathering, much shattered and of little value	4
Limestone, light brown, coarse in texture and sub-crystalline, splits well with bedding planes, but in an irregular manner	
vertically, heavy bed	3
Ledge, as above, underlain with two inches plastic, variegated	
red and greenish clay	1}
White to pinkish brown limestone, in part fossiliferous; beds broken by vertical joint planes along which water has formed many small caverns and on which small pyrite nodules and fossils stand in relief. Ledges running two inches up to three feet in thickness.	10
	 Crystalline limestone, light brown in color; cavernous due to weathering, much shattered and of little value Limestone, light brown, coarse in texture and sub-crystalline, splits well with bedding planes, but in an irregular manner vertically, heavy bed Ledge, as above, underlain with two inches plastic, variegated red and greenish clay White to pinkish brown limestone, in part fossiliferous; beds broken by vertical joint planes along which water has formed many small caverns and on which small pyrite

*T. H. Macbride in *Geology of Humboldt County* gives the following additional strata then visible below the above section:

		FEET.
6.	Blue shales, limestone and clay; very fossiliferous	2
5.	Lithographic limestone, much inclined to angular fracture	12
4.	Heavy-bedded, fine-grained limestone, no fossils	3
3.	Shaly, thin-bedded limestones, with few fossils	1
2,	Coarse-grained, fossiliferous limestone, containing fragments	
	of No. 1, but separated from it by a parting of shale	1
1.	Litbographic limestone, fine-grained and very bard	2

This author regards the lowest beds as equivalent to those quarried at Humboldt in the adjoining county to the east.

Numbers 7, 8 and 9 constitute the principal quarry rock. An analysis made of a sample from these members is given herewith:

Silica (SiO ₂) 0.32
Calcium carbonate (CaCO ₃)99.62
Water and undetermined 0.06
J. B. WEEMS, analyst.

A casual inspection of this analysis shows the limestone to be almost absolutely pure and it appears to be of high quality.

The quarry is located in the lowest portion of a broad depression which appears to be the site of a former pond or sinkhole. It is a local center of drainage and some trouble with water has been encountered. The drift overburden varies from five to ten feet at exposures, but there is a considerable area in which the stone probably lies at no great depth beneath the surface. The Des Moines and Ruthven division of the Chicago, Rock Island

^{*} Iowa Geological Survey, Vol. IX, p. 132.

and Pacific Railway traverses the depression and a switch formerly extended to the quarry. The stone is now hauled onefourth of a mile to the railroad, and although the quarry is in constant operation, the annual output is small. Excellent dimension stone for all purposes is afforded. The equipment consists of one large derrick operated by an engine. The ruins of an old lime kiln indicate that this industry has formerly been of some importance.

STORY COUNTY.

Story county is poorly supplied with stone suitable for structural purposes. The Saint Louis limestone affords a limited quantity of stone adapted to foundation work and use in the rougher grades of masonry. The rock is, as a rule, highly absorbent and does not stand frost well. Its earthy buff to graybuff color gives it a dull, somber appearance which increases rapidly on exposure on account of the readiness with which it takes up foreign matter. Some quarrying has been done at nearly every one of the outcrops in the county, though in no instance does the annual output of any single quarry exceed a few dozen cords of rough stone. The ledges developed are practically the same at all points and are confined to Skunk river between Bloomington and Soper's mill, and to Onion creek, a tributary of Squaw creek, northeast of Ontario. The section exposed north of Hannom's mill may be considered a fair average for the Skunk river district, and is as follows: FEET

		a
6. 5.	Till, pale yellow; unoxidized and unleached Till, oxidized to a deep reddish brown and thoroughly leached; much weathered limestone and many decayed granite bowlders, and numerous, tolerably fresh greenstones	0-6
	present	1-0
4.	Limestone, residual; reduced to an iron-stained, cavernous chert	1
3.	Limestone, arenaceous, where unaltered, a bluish gray, but weathering stains it a yellowish brown; not thoroughly indurated, though when unweathered presents a massive	
	appearance	5
2.	Sandstone, bluish gray; shaly, presents a fissile character after being exposed to the weather, and forms a marked re-	
	entrant in the quarry face	3
1.	Limestone, impure, buff to earthy-yellow, gray-buff when unweathered, heavy-bedded, compact; lithographic in part,	
	chief quarry stone; exposed	8

At the Bloomington quarries more of number 1 is exposed. Several outcrops of the Saint Louis may be observed along Onion creek in section 32, Franklin township. The beds exposed attain a maximum thickness of nearly thirty feet, but are less constant in character than their equivalents along Skunk river. A composite section representing the district is as follows:



Fig. 34-Representative section of Saint Louis limestone, as it appears along Onion creek, about four miles northwest of Ames, lowa.

		FEET.
7.	Drift and soil of variable thickness, in places reduced almost to zero, but thickens greatly in the bluffs	1-70
6.	Limestone, thinly bedded and much weathered, stratification	
	planes almost entirely eliminated; in places grading upward	
	into a residual clay	4
5.	Limestone, impure, yellowish brown, or gray-brown, compact	
	to earthy, heavy-bedded	7
4.	Limestone, finely arenaceous and marly, contains beautifully	
	preserved mud cracks and ripple marks in places	2
3.	Sandstone, white to bluish gray, friable; obliquely laminated	
	and fissile; readily undermined by the creek; not persistent	13
2.	Limestone, cherty and concretionary; contains much limonitic	
	iron	2
1.	Sandstone, argillaceous; becoming shaly below, exposed	3

Number 5 is the principal bed quarried and is very similar to the leading quarry rock developed in the Hannom's mill and Bloomington quarries.

VAN BUREN COUNTY.

Gordon thus described the beds of the Saint Louis stage as they occur in Van Buren county:*

"The Saint Louis limestone constitutes the uppermost division of the Mississippian, . . . and has the greatest superficial extent of any of these members in Van Buren county. It is generally overlain by the rocks of the Des Moines stage of the Upper Carboniferous. . . . The maximum thickness in Van Buren county probably does not exceed ninety feet.

In lithological characters the rocks composing the formation show great variation. In general they present a three-fold division consisting of (1) brown arenaceous and magnesian limestone, (2) brecciated limestone, and (3) grey, compact, and granular limestone.

Arenaceo-magnesian Beds. The first of these is exposed at many places along the Des Moines and is especially well developed in the vicinity of Kilbourn and in the bluffs below Keosaugua. It consists of fine-grained or vesicular magnesian limestone in rather heavy ledges, which grade horizontally into a more or less clearly marked arenaceous rock characterized in places as a sandstone. A large percentage of the rock, however, is made up of calcareous matter, and hence it is more properly designated as an arenaceous limestone. It is well developed on Price and Bear creeks where it furnishes a very good quality of stone for building purposes, and has been quarried quite extensively for plates and sills. This bed represents that quarried at Belfast and Keokuk. It constitutes the upper member of the Warsaw as originally defined. The arenaceous character is confined generally to the lower part of the beds, but on Bear creek as well as elsewhere, sand forms the larger part of the formation. The magnesian limestone constitutes the most generally recognized phase of the division in the county. When first removed from the bed, the rock is of a blue or drab color, but it soon changes to a rusty brown by the oxidation of the iron

^{*}Iowa Geological Survey, Vol. IV, p. 214.

VAN BUREN COUNTY.

which it contains.... The magnesian rock occurs in thick, gently undulating beds, and is distinguished by a more or less concretionary structure.... In places these beds are interrupted by the breeciated phase which in these instances is in direct continuity with that of the overlying bed. The thickness of the arenaceomagnesian beds varies from ten to twenty-five feet.

Brecciated Limestone is a widely recognized phase of the formation in Iowa. The bed is made up generally of compact and granular, grey limestones, in sharp angular fragments of various sizes cemented together by similar calcareous material."

Near the mouth of Reed creek, the whole of an exposure seventy-five to eighty feet in height shows brecciation. The lower portion represents the arenaceo-magnesian bed and is composed of large fragments of this limestone with clay filling the interstices, while the upper part is made up of the compact and granular limestone more completely cemented. In the vicinity of Keosauqua, the upper portion of the bed contains more or less arenaceous material. This is well marked on the south side of the Des Moines above the town, where a brown sandstone ten to twenty feet thick replaces nearly the whole brecciated division and is overlain by limestone. Two or three miles below, the sandstone varies from five to twenty-five feet in thickness and rests upon the brecciated bed, while it is overlain by the compact limestones as shown in the bluffs opposite Keosauqua.

Quoting again from Gordon:

"The sandstone at Keosauqua is decidedly calcareous in places, and sometimes includes irregular ledges and fragments of limestone... The thickness of the brecciated division varies from nothing to seventy-five feet. In general, however, it may be said to be from ten to twenty feet thick.

Compact and Granular Limestone. Overlying the brecciated limestone in places, and the Keosauqua sandstone where that formation occurs, is a compact, fine-grained, grey limestone characterized by having a conchoidal fracture, concretions, and a considerable number of fossils... In some places the compact limestone is replaced by a thin-bedded limerock with a marked granular structure often cross-bedded... The limestone of this upper division is well developed along Indian creek where the compact variety is quarried quite extensively. The thickness of the bed does not exceed fifteen feet." "It is also quarried at Keosauqua on both sides of the river."

As pointed out, the Saint Louis beds have been more extensively quarried than the other formations of the county. Near the Des Moines river in the northwest quarter of section 31, Lick Creek township, the Saint Louis beds were formerly opened up for quarrying. A few feet of the upper arenaceous limestone has been quarried at Kilbourn and at other points on Lick creek but all these openings have been long since abandoned.

The white limestone has been quarried on Thatcher's creek on the southeast quarter of section 2, also on the southeast quarter of section 1, Des Moines township. Just east of the town of Keosauqua near the north edge of section 31, twelve to fifteen ledges have long been worked for foundation and rough building stone.

The Saint Louis beds have been opened up for local use at many places along Rock creek in Washington township. Gordon (page 220) gives the following section at the mouth of Rock creek:

ROCK CREEK SECTION.

		FEET.
6.	Concealed	5
5.	Limestone, compact, grey; breaking with conchoidal fracture;	
	contains abundant brachiopod remains	6
1 .	Sandstone, brown, quartzose	4
3.	Limestone, brecciated, well cemented	20
2.	Limestone, hard, blue, weathering brown; heavily bedded and concretionary; sandy at top, at base bluish and	
	dolomitic in appearance	14
1.	Concealed to river level	35
	Total	84

Number 2 has been quite extensively quarried here for the early river improvements.

Northeast of Bonaparte on Mack creek and farther south on Reed and Potter creeks, the sandstone and brown magnesian strata have been quarried for use in locks and dams in river improvement work. The beds worked on Reed creek afford a stone which dresses well and has been used also for caps, sills and for well and cellar walls. It is said to be much more durable than the white limestone under the same conditions. Unlimited quantities

of these strata are available along Potter and Reed creeks, where little stripping would be necessary and the quarries would be conveniently accessible to the railroad.

The blue sandstone has been quarried for many years on Bear creek in section 11, and a more recent opening has been made by Perry and Isaac Davis in the northwest corner of section 31, Henry township. The section at the latter place is given herewith:

		FEET.
7.	Drift, sand and gravel	21-10
6.	Blue-gray "soapstone" shale with thin limestone layers in lower	-
	portion	6
5.	Arenaceous limestone, light brown, to bluish	24
4.	Sandy blue magnesian limestone, "sandstone", solid ledge which splits readily with chisel parallel to bedding; some chert near base	1
3.		e.
2.	"Soapstone," containing chert, to water in creek	
1.	White limestone reported to unknown depth	

Number 6 is plastic and appears free from concretionary matter. The maximum amount of stripping, about fifteen feet, is indicated in the section. Stone is shipped from this quarry but must be hauled to the railroad at Bentonsport. The sandstone gives good satisfaction in walls, and dresses well for use in more conspicuous and exposed parts of buildings. John Gaston has a small opening in the same beds one-fifth of a mile south on the opposite side of Bear creek.

A good development of the "sandstone" occurs also in the Price quarry on a tributary of Chequest creek in the southwest quarter of section 20, Van Buren township.

Section six miles northwest of Keosauqua along a small tributary of Chequest which enters the larger stream from the southwest:

FEET,

Drift and loess of variable thickness.
 Limestone, much weathered and siliceous, certain layers weather shaly and are stained red to yellowish brown 2 Limestone, blue-gray, evenly bedded and of uniform texture; very hard and tough, beds up to thirty inches in thickness.

2-4

GEOLOGY OF IOWA QUARRY PRODUCTS.

4. Talus slope.

3. Limestone, gray, vesicular, coarser textured than number 5and fossiliferous, partially obscured by talus slope; thick-

FFET.

- ness not determined. 2. Sandstone in heavy ledges, evenly bedded though beds are somewhat undulating; layers smooth enough to be used for dimension stone without tooling10-12
- 1. Shale, calcareous to arenaceous, blue-gray, yellow where weathered; said to become more shaly below the bed of the stream: exposed..... 3

The sandstone beds range up to three feet in thickness, although blocks more than two feet thick were not seen in any of the sections exposed. It has been used extensively for bridge work and other heavy masonry. This stone was used for the piers which support the wagon bridge across the Des Moines river. It yields to any kind of stone dressing, is strong and withstands weathering influences well. Blocks put in walls or piers more than a half century ago still retain the tool marks, which appear to be as fresh as when the blocks were laid. On account of lack of transportation facilities almost no stone is quarried at the present time.



FIG. 35-Saint Louis limestone exposed along creek about three miles west of Farmington, Van Buren county, Iowa.

VAN BUREN COUNTY.

The Saint Louis limestone is well exposed all along Chequest creek from the middle of Chequest township to Pittsburgh. As indicated in the above two sections the lower portion of the magnesian limestone grades locally into a sandstone.

The large proportion of the stone used in the southern part of the county has come from the Indian creek quarries west of Farmington. Outcrops occur along this stream from near its mouth to the quarries on the line between sections 5 and 32 of Farmington township. The quarry in section 5 is now worked by Cyrus Falker and Mark Hornbaker. Limeburning was formerly done here. The strata now visible are given:

	•	FEEX.
8.	Loess and drift	10+-
7.	Limestone, gray, coarsely sub-crystalline, weathering to a	
	friable condition; thin shaly layer at base	2월
6.	Limestone, homogeneous and fine-grained, with conchoidal	
	fracture above; coarser and more impure below; separated	
	into heavy ledges, the upper one 18 inches thick; stone	
	traversed by seams of crystalline calcite which in general	
	ran vertically	58
5.	Obscured	31
4.	Soft shale, gray	4
3.	Limestone, heavy ledge; gray, compact, fracture conchoidal,	
	irregularly shattered by weathering	$2\frac{1}{2}$
2.	Alternating bands of light blue to brown limestone and slaty	
	shale	2
1.	Thin-bedded limestone, to water	35

Only the members above No. 5 have been used. The upper three feet of No. 6 make a fair building rock. It is hard and weathers slowly. There is a considerable area on both sides of the creek where the stone is available without an excessive amount of stripping. The beds would afford a good product if crushed. The Chicago, Burlington and Quincy railroad follows Indian creek and would afford good transportation facilities.

Section one and a half miles west of Farmington, south of coal chute of Chicago, Burlington and Quincy railroad:

			FEET.
6	5.	Loess and wash, rather sandy and iron-stained and mottled	
		throughout	5 - 20
5		Shale, clayey, blue-gray	3
4		Shale, arenaceous, hard, projecting ledge; variable	1 - 2
3		Shale as above	3

GEOLOGY OF IOWA QUARRY PRODUCTS.

тляч

		L P P P I
2.	Shale, arenaceous, forms a projecting ledge similar to 4, va-	
	riable	1 - 2
1.	Shale, somewhat variable in texture, varying from plastic and	
	gritless to slightly arenaceous; as a rule becomes highly	
	plastic on weathering; evidently fissile, blue-gray to dark	
	blue; occasional concretions and geodes present. Exposed	
	above creek channel about	8

About one-half mile farther west a massive sandstone appears in a cut along the railroad and below the railroad bridge the heavy bedded sandstone may be seen resting on the shales. The undercutting of the creek has produced and is maintaining an escarpment. The bedding planes in the sandstone are not apparent and the beds in the railway cut appear to be disturbed. The sandstone and shales appear to be the equivalents of those exposed along the Des Moines river below Belfast.

The association of the shales and limestones in the above section and the presence of the latter but a short distance to the eastward is favorable to their utilization in the manufacture of Portland cement. The chemical composition of an average sample of the limestone beds exposed in the Falker and Hornbaker quarry and of the blue shale exposed near the mouth of Indian creck is shown in the chemical analysis herewith:

LIMESTONE	SHALE
Insoluble	
Silica (SiO ₂)	35.48
Alumina (Al_2O_3) 0.90	15.85
Ferric oxide (Fe_2O_3) 0.90	5.43
Lime (CaO)	12.56
Magnesia (MgO) 0.18	6.24
Potash (K_2O)	1.59
Soda (Na ₂ O)	0.26
Sulphur trioxide (SO3)	3.36
Carbon dioxide (CO ₂)	
Hygroscopic water (Hyg. H ₂ O) 0.15	1.88
Loss by ignition	17.14

WAPELLO COUNTY.

In Wapello county the representatives of the Saint Louis stage that are of economic importance belong to the Pella beds, the upper division of the formation. Exposures are practically confined to the northwestern part of the county where the beds outcrop along the Des Moines valley from Eddyville to Ottumwa,

WAPELLO COUNTY.




Fig. 36-John Lafferty quarry, Eddyville.

and on the North and South Avery creeks in the vicinity of Dudley.

Limestone was formerly quarried at a number of openings south of Eddyville, near the mouth of Miller creek. The John Lafferty quarry is the only one now in operation. It is located on Miller creek in the southwest quarter of section 7, Columbia township. The section exposed here for a distance of eight to ten rods, is as follows:

		PERI.
7.	Loess and river silt	5
6.	Residual clay, deep red, plastic	31
5.	Residual clay, greenish, calcareous, grading into argillaceous	
	limestone	3
-i.	Compact limestone of lithographic texture and separated by	
	marly partings; on exposure it becomes badly shattered by	
	weathering of partings and vertical jointing	25
3.	Heavy limestone bed, highly fossiliferous, upper portion con-	
	tains cavities lined with calcite and abundant iron pyrite	
	concretions; two ledges, respectively 14 and 22 inches	3
2.	Shell marl, a few inches.	
1.	Close-textured bluish limestone in 4 to 6 inch layers, to base	
	of guarry	21

Number 3 shapes readily and affords excellent stone for building purposes and for heavy masonry.

This quarry supplies stone which is used in bridge abutments in this and adjoining counties. The stone is handled by derrick and loaded on wagons. Considerable quantities have been shipped from Eddyville. There is a triangular terrace area here of considerable extent lying between the Des Moines river and Miller creek around the borders of which the stone outcrops. The overburden is probably not more than ten or twelve feet at any place, and an unlimited supply is thus available.

At Dudley large quantities of rock have been removed just west of the Chicago, Burlington and Quincy station, both north and south of the tracks. Stone is now quarried by Andrew Lames on the south side of the railroad. The following strata are shown in the quarry face:

		FEET.
5.	Loess-like silt, underlain with a thin bed of iron-stained gravel	18
4.	Bluish shale in places.	
3.	Limestone, compact but shatters readily on exposure, sepa-	
	rates in 2 to 3 inch laminæ	$2\frac{1}{2}$
2.	Limestone, compact, light brown to blue, fossiliferous in up-	
	per portion, and contains much iron pyrites	9k
1.	Blue limestone in thin layers	18-20

Only number 2 is used for building purposes and it furnishes good dimension stone, although not so heavy as the corresponding layer in the Eddyville section. Much crushed stone is produced, the Railroad Company using the major portion of the output. All work in the quarry is by hand. Stone for the crusher is loaded on small flat cars and drawn by one horse. Stripping is done by means of scrapers.

The T. L. Stevens opening is located on Middle Avery creek one-half mile south of Dudley. The same strata are to be seen as given in the section above. They are covered with loess and gravel. The iron sulphide concretions are more conspicuous and numerous than in the Lames section.

The Saint Louis beds in this vicinity afford a fair grade of crushed stone for ballast. The presence of iron pyrite, which rapidly weathers and leaves blotches, streaks of iron rust, and small cavities in the stone, is a drawback to the extensive use of number 2, which is otherwise suitable for building purposes.

WAPELLO COUNTY.

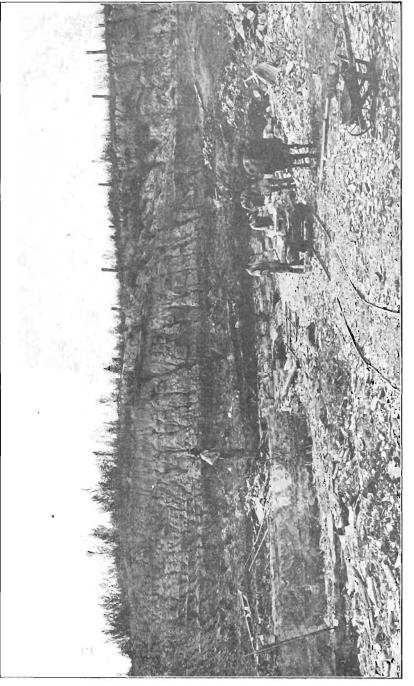


PLATE LVIII-Andrew Lames quarry, Dudley, Wapello county, Iowa.

Without question there is more and better stone available in the vicinity of Eddyville than at Dudley, but it is in a less accessible location at present for railroad transportation.

Limestone has been quarried at several points in Ottumwa and vicinity. It has for many years been taken from the bed of the river at Ottumwa during low water. A new place is opened up and worked out each season. That portion of the bed of the stream which is to be quarried during the summer is enclosed by an embankment to keep out the water. This is constructed of barrels filled with clay against which are piled broken stone, gravel and sand, until a substantial barrier is built up. About six feet of limestone are removed, the upper layers being thinbedded and the lower ledges three to eight inches thick.



FIG. 37 - Quarry in bed of the Des Moines river at Ottumwa.

WASHINGTON COUNTY.

The Saint Louis limestone occurs over a large area in the southern portion of the county, comprising a strip ranging from about five miles in width, on the east boundary, to eleven miles The most important exposures occur along the on the west. Skunk river and near vicinity, in Brighton and Clay townships. The principal quarries are located in the immediate vicinity of the town of Brighton. The most valuable ledges quarried here, as well as at other points, belong to the upper member or Pella beds. The overburden is usually heavy, ranging from a few feet at the face in natural outcrops to fifteen or twenty feet a short distance toward the bluffs. There are two main ledges especially suitable for bridge stone which range from sixteen inches to two feet in thickness and rest upon two layers of flagstone. The flagstone layers are in turn underlain by heavy beds which were at one time worked by the Chicago, Rock Island and Pacific Railway Company near Brighton. These lower ledges are more or less water-coursed, and the quarry has been abandoned. On the west side of the Rock Island tracks, immediately north of town, the following layers were formerly exposed and quarried:

		FEET.
7.	Soil and drift, variable, thickening rapidly in the bluff	5 - 15
6.	Marl	2-4
5.	Limestone, in thin layers	*
4.	Limestone ledge, bridge stone	17
3.	Limestone ledge, bridge stone	$1\frac{1}{1}\frac{1}{2}$
2.	Limestone, flagging and rubble	+
	Limestone, flagging and rubble	

Other quarries opened in the immediate neighborhood show essentially the same beds but in slightly different thicknesses.

About two miles northwest of Brighton, a quarry is being operated on the Whitmore place. The beds developed are as follows:

REET

0	Torrest J. J. Marcola	PEET.
2.	Loess and drift up to	20
1.	Limestone, gray-blue, compact, tough, somewhat fossilifer-	
	ous; in ledges as follows:	
	Top ledge, 8 inches	
	Bridge stone, 20 inches	
	Bridge stone, 20 inches.	5
	Flagstone, 6 inches	
	Flagstone, 6 inches	

The upper ledges are very much weathered along the joint planes, and in places the blocks are reduced to rounded cores practically valueless though they appear to be as tough and of the same color as the unweathered blocks. The ledges work readily by the feather and wedge method. The flags are somewhat rough but appear to be durable.

The Chicago, Rock Island and Pacific Railway has used much of the stone of the district for bridge purposes. The stone has been generally used in the town and county and has been shipped in large quantities to adjoining counties.

The stone quarried in this region is fine-grained, compact, breaks with an even to conchoidal fracture, and is of a pleasing ash-gray color. It is of good quality, but limited in quantity, as only a few ledges are workable, and can be obtained only at great expense on account of the excessive overburden. Below are the disturbed beds of the Verdi which are of little value for quarry purposes. Small quarries have been opened in these beds near Verdi, but have long since been abandoned.




FIG. 38 - Irregular beds of limestone in the Saint Louis, Verdi quarry, Washington county.

About three miles south of Washington on Crooked creek, a small quarry has developed the lower magnesian portion of the Saint Louis, but is of local importance only.

WEBSTER COUNTY.

In Webster county the outcrops of the Saint Louis limestone worthy of mention are confined to the Des Moines river and immediate tributaries, from the north line of the county to Fort Dodge. A few detached areas are known south of this point along the river, and one or two small patches occur in the interior of the county. The beds comprising the Saint Louis are decidedly heterogeneous in character, varying from a hard, compact limestone in well developed ledges to a structureless, clayey marl, and from a pure calcium carbonate to a highly magnesian limestone. In places a calcareous sandstone appears. The beds are usually too deeply buried under the Coal Measures and glacial debris to be of interest economically, but in the vicinity of Fort Dodge and northward along the river and along Soldier creek, considerable areas have been partially stripped of their overburden and guarrying made possible. On account of the lack of persistence and rather indifferent quality of the beds, quarrying has not been, and is not likely to become, an important industry in the county. The stone has been developed at a number of points, and a considerable quantity has been used for foundations and retaining walls in and about Fort Dodge. A few representative sections are given herewith.

Section at Miller's quarry, near the stone bridge over Soldier creek in Fort Dodge:

		FEET.
7.	Soil	2
6.	Gravel, fresh, cross-bedded	10
5.	Clay, yellow, not jointed, unleached, many limestone pebbles	15
4.	Soil and clay mingled, both unleached, soil dark and contain-	
	ing many wood fragments	15
3.	Sand, uncemented, containing lumps of coal and large pieces	
	of wood, in layers varying greatly in color from white to gray	8
2.	Calcareous sandstone, a single layer, very firm	14
1.	Limestone, layers coarse, often two feet thick, stone of fine,	
	even texture, no fossils	25

In the creek bed at the foot of this exposure the limestone gives place again to calcareous sandstone, the thickness of which could not be determined.

Number 1 in the above section is variable, the beds ranging from limestone more or less pure, to limestone more or less magnesian. The texture also lacks constancy. The terrace on the west side of the river from the mouth of Lizard creek northward for about two miles is supported by the Saint Louis limestone. South of the center of section 7 in Cooper township, a good section may be viewed. The beds are as follows:

5.	Sand and silt	veet. 5
	Limestone, rather heavy-bedded, variable, with persistent	
	chert band near the top	1.2
3.	Sandstone, cherty in places	1
2.	Limestone ledge	1±
1.	Sandstone, to water level	11

While the limestones continue to the county line, they are as a rule too deeply covered and too far removed from transportation lines, to merit consideration. Below Fort Dodge limestone outcrops are unimportant.

PENNSYLVANIAN SERIES.

The Des Moines.

The Lower Coal Measures are not important in the production of quarry products. They consist essentially of shales, shaly sandstones, sandstones and occasional thin bands of limestones. The sandstones, as a rule, are poorly indurated and not of pleasing color. Occasionally they are sufficiently cemented to be used for foundations of unimportant structures and for other rough masonry. Such deposits usually assume a lenticular form and are exceedingly variable in texture, color and state of induration both horizontally and vertically. The most important lenses occur in Marion, Jasper, Wapello, Boone and Webster counties. The Red Rock sandstone represents, perhaps, one of the best known examples and is described later. The best examples of the possibilities and also of the limitations of this stone may be seen in some of the residences along West Grand Avenue in the city of Des Moines. Less extensive deposits appear in the Coal Measure outliers in Johnson county, where the stone was used in some of the oldest buildings of the district.

The limestones are usually more or less argillaceous and have not proven satisfactory as a quarry stone. The best examples may be seen in Appanoose county. These limestones also afford material suitable for the manufacture of lime and have been so used to a limited extent.

APPANOOSE COUNTY.

The Des Moines stage of the Upper Carboniferous underlies the whole of Appaneose county, and consists of shales with several well defined limestone horizons of small thickness. The principal limestone beds are known as the "float rock," which varies from two to four feet in thickness; the "fifty-foot" limestone, ranging from four to ten feet; the "seventeen-foot limestone," or "little rock," running from one to three feet; the "cap rock," showing from two to four feet; and finally the "bottom rock," which attains a thickness of more than three feet. One or more of these beds are exposed at numerous points along the various streamways, and oftentimes are fairly accessible. All are essentially non-magnesian, reasonably pure, and occur in moderately thick beds. They resist the weather as well as the average limestone, but on account of their limited occurrences. will never lead to the establishment of an important quarry industry. Some quarrying has been done in the vicinity of Centerville, Milledgeville, and Mystic, mainly from the "fifty-foot limestone." Lime of good quality has been burned from the same horizon, but both industries have been extinct for some vears.

The Chariton conglomerate has been exploited in a very small way in the vicinity of Moravia, but the openings have long since been abandoned, and promise nothing for the future.

DALLAS COUNTY.

The Coal Measures underlie the entire county, and are made up of a series of shales, sandstones, and occasional thin limestones and thin seams of coal. The shales greatly predominate. Good sections are exposed along all of the principal streams.

DALLAS COUNTY.

The sandstones occur in lenses, and are best exposed along the Raccoon river. The most important lenses occur in the vicinity of Redfield. As a rule the sandstones are not well inducated, and are of a reddish brown color. At a few points, well inducated beds are available, and have been quarried intermittently for more than a quarter of a century. The most important quarry sections are given below.

Section exposed on the southeast quarter of section 3, Union township, about two miles southeast of Redfield:

õ	Drift, of variable thickness.	FEET.
4.	Sandstone, soft, buff, heavily bedded	\mathbf{S}
3.	Sandstone, blue, compact, hard	7
2.	Clay-shales, sandy, blue	4
1.	Sandstone, exposed to river	8

Number 3 is the only rock quarried. At the quarry it has a thickness of seven feet, but it thins out rapidly, and about thirty rods east, it is only one foot thick. The stone is of excellent quality, and is scarcely affected by weathering agencies. It was used extensively in Redfield, and was shipped to Fonda, Waukee, and other points on the Spirit Lake branch of the Chicago, Milwaukee and St. Paul Railway.

The sandstones have been quarried at other points, notably near the mouth of Bulger creek, where a nine foot ledge of hard, well indurated sandstone appears. At the present time, sandstone is not used, save locally, and then in a very small way.

The limestone bands make up a very small part of the Coal Measure section, and as a rule, possess no commercial value. One exception may be mentioned, where the limestone has been quarried quite extensively. The section is given below.

Talbot quarry, located on the southwest quarter of section 29, Linn township, about four miles northwest of Redfield:

		FEET
11.	Soil and drift	3
10.	Clay, sandy, buff	8
9.	Shale, black, fossiliferous	2
8.	Coal, with clay parting	1 å
7.	Fire clay	3
6.	Shale, gray, with lime concretions	4
5.	Limestone, hard, compact, blue, fossiliferous above, mostly	
	in solid ledges	7
30		

GEOLOGY OF IOWA QUARRY PRODUCTS.

4.	Shale, light gray	21
	Limestone, gray, brecciated above	
2.	Shales, gray, not fully exposed	11
Ϊ.	Shale, black, fissile, coaly below	11

FFFT

DAVIS COUNTY.

The streams which traverse Davis county are small and have accomplished little towards exposing the rock strata which underlie it. A few feet of the Coal Measures are to be seen in the valley of Soap creek, whose course is entirely across the north edge of the county. Coal Measure sandstone beds belonging to the Des Moines stage of the Upper Carboniferous appear at water level at intervals along this stream in the vicinity of Carbon where it is locally used for foundation material. It is of no value for fine work but constitutes, so far as is known, the sole building stone resource of Davis county.

GUTHRIE COUNTY.

The Des Moines strata furnish some sandstone and limestone that are found of service locally in the eastern part of Guthrie county. A gray sandstone belonging to the Coal Measures has been quarried on a small scale at Panora. The usable beds of this stage are thin and so associated with argillaceous strata that they are very seldom worked for building stone alone.

HARDIN COUNTY.

In Hardin county the Coal Measures are represented by an upper heavy-bedded, ferruginous sandstone which often presents conglomeratic to concretionary facies and is cross-bedded throughout; and by a lower shale which carries some coal and often contains highly calcareous, fossiliferous ledges. The main body of the sandstone is dissected by the Iowa river, which forms a gorge extending from Nenia to Steamboat Rock. The sandstone reaches its maximum development in the vicinity of Eldora where it attains a thickness of eighty feet. The Eldora section is as follows: IOWA COUNTY.




PLATE LIX-Des Moines Sandstone quarries west of Amana, Iowa county, Iowa (Calvin).

IOWA COUNTY.

ELDORA SECTION.

		FEET.
7.	Drift (on the face of the scarp)	0-3
6.	Sandstone, weathered and shattered; ferruginous, conglom-	
	eratic and concretionary; quartz pebbles ranging up to a	
	third of an inch are common. False bedded through-	
	out; some fossil wood fragments present	40
5.	Sandstone, heavy-bedded	10
4.	Talus slope	20
3.	Shale, carbonaceous	1
2.	Shale, light colored above and variegated below	20
1.	Kinderhook limestone (top about ten feet above the water	
	level)	6

The Eldora sandstone has been used to a certain extent in the foundations of numerous structures in and about Steamboat Rock, Eldora and Xenia, but at the present time none of the quarries are operated, save intermittently and then only on a small scale. The stone is extremely variable in texture, structure, and state of induration, and these factors, taken with its dark red-brown to yellow-brown color, make it certain that it never will be popular as a structural material. Vast quantities are available and easily accessible, and when the stone is carefully selected it gives good service in the less imposing structures. Its use might be safely and profitably extended in backing walls faced with more expensive materials.

IOWA COUNTY.

Small Coal Measure outliers occur in Iowa county, the most conspicuous member of which is the usual variable sandstone. Several decades ago these beds were developed quite extensively by the several villages belonging to the Amana Society. Some of the oldest and most important buildings in these communities were constructed of these variable sandstones. The Amana store and the Amana church were built in 1862 and 1863 respectively, using the local stone, and both are in good repair. The store front was built of a red-brown sandstone obtained from a quarry about one and a half miles north of town, while a yellow-brown sandstone, said to have been obtained from a quarry equally distant northwest of town, was used in the sides and back walls. Other quarries were developed to the eastward and westward of these and used in the construction of the older buildings.

While some stone has been produced and used of late years for foundations and rough masonry purposes, no stone buildings have been constructed of the local material during the past quarter of a century. At the present time the old openings are much obscured by talus slopes. The stone available is very similar to that exposed in other border counties belonging to the same horizon. It is a sandstone, highly variable in color, texture, structure and state of induration. The prevailing colors are shades of yellow and brown combined with red; yellowish and reddish brown predominating. Texturally the stone is usually fine to medium grained, but occasionally shows a conglomeratic facies. Structurally the stone varies from a thinly bedded sandstone, with bedding planes fairly well defined, to a massive and imperfectly bedded deposit. False bedding is oftentimes very evident. As a rule it is imperfectly indurated, but appears to harden considerably on exposure. It varies from a very friable to a fairly compact stone. The deeper colored stone is usually the more highly inducated. The durability is sufficiently attested in the well-preserved buildings, where it has been exposed to the elements for almost half a century. As in the case of other Coal Measure sandstones, its color is not pleasing and its other properties are not sufficiently constant to commend it to the public. In quarrying the stripping increases rapidly from the natural outcrops and the percentage of usable stone is small, both of which factors contribute to the expense of production. While this variable sandstone has served a useful purpose in the early history of the communities, it has been displaced almost wholly by stone from other points, notably Stone City, which can be more cheaply guarried.

JASPER COUNTY.

All of the Paleozoic rocks exposed in Jasper county belong to the Des Moines stage of the Upper Carboniferous series. They cover the entire county, with the exception of a small triangular area of Kinderhook in the extreme northeast corner, and consist of interstratified shales, sandstones, coal and occasional thin beds

JASPER COUNTY.

of limestone. However, their character varies rapidly from place to place. The shales are prevailingly sandy and grade laterally into argillaceous sandstones. The sandstone layers are in places calcareous and, especially in connection with certain coal seams, pass into arenaceous limestones. Limestones of the darker colored variety occur as lenses and concretionary masses in some of the coal basins.

In Jasper county the rocks of the Des Moines stage are almost universally covered with drift. Exposures are not numerous, as a rule, but are found fairly well distributed over the southern half of the county. Although the best sections are to be observed along stream ways, natural outcrops are not lacking over the uplands away from the streams.

Sandstone from the coal-bearing strata has been quarried at three known localities: section 34, Des Moines township; in a railroad cut in section 30, Fairview; and two miles above Lynnville, in the valley of North Skunk river. At the latter place only is quarrying at present carried on in the county. The exact location is the northeast quarter of the northeast quarter of section 34, Richland township. The quarry section at this point is as follows:

		FEET.
5.	Weathered shale	5
4.	White sandstone, soft, grading downwards into pink, brown	
	and red	51
3.	Plastic, white clay	5 6
	Sandstone, red to brown, compact; containing many small cavities lined with plastic clay, or containing pulverulent,	
	red ocher. Micaceous, with fossil lepidodendrons	15
1.	Carbonaceous shale	1 :

The total thickness of salable stone is in number 2, fifteen feet. It is evident that considerable stripping of the overlying shales is required. The quarry is worked by William Northcutt. Three hundred perches per year is the output. The stone is durable, and supplies the local demand for cellar and foundation walls.

RED ROCK SANDSTONE.

This formation is included in the Des Moines stage of the Upper Carboniferous, but it may be differentiated from the Coal Measures proper because of its uniformity, and the somewhat unique relation which it appears to bear to the other members of the series. In Jasper county it occupies a narrow elongated area coinciding in direction and corresponding in width with the territory covered by it in Marion county. The general trend is northeast-southwest, and in width it averages two and one-half to three miles, tapering to the northward.

Outcrops of this rock are to be seen at various points near Reasnor, on both sides of the Skunk river; along Buck creek; on Elk creek near Murphy; along North Skunk river in the vicinity of Kellogg; and on Rock creek in sections 9, 16 and 17 of Rock Creek township.

Quarrying has been done at several points in the county in the belt of Red Rock sandstone, which affords the only extensive deposits of building stone in the county.

In section 17, Rock Creek township, the old Morgan quarry, on the land of G. M. Henning, was opened over forty years ago. A face twelve feet in height is exposed, consisting of a heavy bed of brown stone separated by two feet of shattered rock from a four foot stratum of compact, reddish-brown sandstone. Similar strata have been worked both above and below this quarry in the valley of Rock creek and its branches.

One mile east of Kellogg the brown sandstone has been quarried quite extensively in the past by the Chicago, Rock Island and Pacific Railroad Company. Fifteen feet of the sandstone are open to view. Large plans appear to have been made here for the development of these quarries, but no work has been done for years.

On the hill slope a short distance north of the town of Reasnor, fourteen feet of the sandstone may be observed in a small quarry; the prevailing color is brown, approaching a red in places. The sand grains are at times so coarse and irregular in size as to give the rock a finely conglomeratic texture. Many of the largest grains are of a jaspery nature, and some, approaching a pebble in size, appear to be fragments of an earlier sandstone. Cross-bedding is not uncommon. The base of this exposure is about sixty feet above the flood plain. In detail, this section is as follows:

JASPER COUNTY.

		FEET.
7.	Loess, becoming fine sand on the hill-top	4
6.	Buff sandstone, micaceous	뷴
5.	Brown sandstone, cross-bedded	2
4.	Heavy-bedded sandstone, conglomeratic	21
3.	Laminated, red and gray sandstone, cross-bedded	12
2.	Heavy bed of brown sandstone, containing ferruginous, some-	
	times hollow nodules	4분
1.	Like No. 2, to base of quarry	3

In the northwest quarter of section 21, Buena Vista township, on Elk creek, there is exposed in two small quarries a maximum thickness of twenty-two feet of the sandstone. It exhibits the same characters as in former sections as to bedding and color. Some of the red is to be seen but the brown variety prevails. In the Lanphear quarry the jaspery, quartzitic bands are quite pronounced, as are also the spheroidal nodules. The latter frequently consist of concentric, ferruginous shells between which sandstone is intercalated. The greatest thickness of beds is found in the old Dooley quarry, where the ferruginous bands appear as firm crusts of siliceous linonite, separating the major beds of the section. The rock is coarse in texture, friable, and varies in color from gray to deep red. All the layers seem to be thoroughly impregnated with iron oxide.

One mile south of Reasnor, at "Stony Point," the brown sandstone has been quarried in the past.

The most extensive quarrying operations in the county were formerly carried on at the old Kemper quarry in section 8, Fairview township. The rock was quite widely known as the Monroe red sandstone, although both red and brown stone were taken out. John Reinhart took stone from here forty years ago, and worked the quarry for twenty-five years. E. G. Kemper produced, in seven or eight years of his possession, some cut and dressed stone, and at one time employed as many as twenty men. Considerable stone was shipped. The present owner, A. Herwehe, has put out very little stone in the last two years, although there is a fair demand locally.

Mr. B. L. Miller^{*} has briefly described this quarry exposure as follows:

^{*}Geology of Marion county, Ann. Rep. Iowa Geol. Surv., Vol. XI, p. 159, 1900.




FIG. 39-Herwehe quarry in Red Rock Sandstone. Northwest quarter of section 8, Fairview township, Jasper county, cross-bedding is conspicuous throughout the section.

		FEET.
4.	Soil	1
	Weathered, brown sandstone	
2.	Heavy beds, yellow-gray, variegated	10
1.	Dark red sandstone, heavy bedded	8

Two small quarries are opened here and both the brown and the red stone have been taken out. Cross-bedding is very conspicuous in the upper part of the section. The change in color is gradual from the top downwards, and appears to be due to the degree of leaching and hydration which the rock has undergone. Chemical tests of the brown sandstone show a loss on ignition of 3.8 per cent, and 16.27 per cent of iron and aluminum oxides. The dark variety pulverizes to a deep red and ocherous powder, and analyzes 31.5 per cent Fe_2O_3 . At one point in section 21 of Fairview township a weathered outcrop of the red stone occurs from which the resulting ocherous iron oxide has been taken for mineral paint. In places in both the red and brown sandstone, bands or nodules of a dense, flinty character occur, which appear to be quartzitic in nature and origin. The following description of the sandstone points out its chief characteristics:*

"It is a moderately coarse-grained stone, with some range of color and texture and corresponds in general with the Red Rock stone which has been more widely marketed . . . As will be seen from the tests, it is an excellent stone and might be used to advantage in all structures similar to those in which brown stone has been used so extensively in the east. Under the microscope it seems to be made up of rather coarse and rounded grains of quartz cemented by a matrix of red-brown, iron-stained material which, judging from the analysis, is largely ferric oxides, but contains also some aluminous material. The sand grains are rarely in contact; the interstitial areas being usually as large as the cross-section of the individual grains."

The chemical analysis of this stone as given on page 412 of Dr. Bain's paper, is as follows:

SiO ₂	84.35	per	cent.
Al ₂ O ₃	8.62		" "
FeO-I-Fe ₂ O ₃	5.59	"	" "
СаО,	.88	"	"
$H_2O+loss$.43	"	"

The Red Rock sandstone constitutes the most important source of building stone in the county. There are unlimited quantities available and it merits a much wider use than it has at present.

LUCAS COUNTY.

The country rock of Lucas county belongs entirely to the Coal Measures. The formation consists almost wholly of shales with seams of coal and accompanying beds of fire clay. Occasional thin bands of dark bluish limestone and moderate thicknesses of sandstone are found associated with the heavy beds of shale.

In Pleasant township, near the northeast corner of the county, ten to fifteen feet of a coarse, grayish blue sandstone outcrop along Flint creek. Quarrying to any extent has not been done, but the beds are available at a number of points along this stream and its tributaries. On a branch of the Little Whitebreast in the northeast quarter of section 32, English township,

^{*}H. F. Bain: Ann. Rep. Iowa Geol. Surv., Vol. VIII, p. 398.

a soft yellow sandstone occurs associated with bituminous shales and has been quarried in years past.

Upper Coal Measure beds may be seen on Long Branch in the northwest quarter of section 3 of English township, where limestone quarries were formerly worked. The beds consist of about four feet of light gray overlain with buff limestone, separated in ledges by calcareous shaly partings. The stone is said to produce a high grade of quick-lime and has been used for this purpose. Limestone has also been quarried and burned for lime on the Little Whitebreast two miles northeast of Chariton.

On the whole, the building stone resources of Lucas county are very limited, the valuable beds being in general so associated with other sedimentary strata as to render their utilization impossible.

MARION COUNTY.

Extensive beds of sandstone occur in the Coal Measures of Marion county. The most important deposits are found in the vicinity of Red Rock along the Des Moines river. One-half mile northwest of the town a large quarry has been opened, the main face of which is thirty to forty rods in length. There is a maximum thickness of 100 feet of beds here exposed. The stone was channeled, by which method of quarrying blocks of almost any desired dimensions were obtainable. The sandstone separates in ledges five to six feet in thickness. Quarrying operations were formerly carried on here on an extensive scale. A switch was connected with the Wabash at Cordova and the product was shipped to points along this line from Des Moines to St. Louis. The quarries have been worked only intermittently during the past ten years and are now practically abandoned.

The sandstone appears to form an elongated lens about ten miles in length and three miles wide. The longer diameter of the lens extends in a northeast-southwest direction. From the maximum thickness of over 100 feet attained by the beds, they thin rapidly. The higher portions of the sandstone ridge have a light overburden of loess, but this attains considerable thickness on either flank. The rock is massive and the heavy beds are practically free from joint planes. The sandstone is imperfectly

MUSCATINE COUNTY.

indurated, varying in hardness from exceedingly friable to almost quartzitic. The color is also variable, ranging from almost white or pale yellow to deep shades of red and brown. In some of the beds the coloring matter is irregularly distributed producing a blotchy or mottled effect. The prevailing cements are the oxides of iron and silica, although the upper beds are somewhat calcareous. While predominantly soft, the Red Rock stone resists weathering well and may be rated as fairly durable.

MARSHALL COUNTY.

The Coal Measures in Marshall county consist chiefly of shales with occasional beds of sandstone. A heavy bed of sandstone appears in Timber Creek township, and has been developed to a limited extent. Quarries have been opened on sections 8 and 9, and stone suitable for the rougher grades of masonry has been produced. The sandstone is reddish brown in color, and apparently durable. It exhibits a conglomerate facies in part. Well polished grains of sand and gravel are laid in a matrix of ferric oxide. Some of the iron oxide is found in the form of small nodules which frequently are hollow and possess the concentric structure peculiar to concretions. The impressions of trunks and branches of trees which have retained their woody texture in a remarkable degree, although their original organic substance has been entirely replaced by mineral matter, occur throughout the beds. In some instances, a pulverulent ash surrounded by a highly ferruginous shield is all that remains. One case exhibited a central core of very hard material, almost quartzitic, around which was a zone of wood fibre, and surrounding all, a concentric, ferruginous shield. All of the stems are in a recumbent position.

At the present time only the upper layers have been exploited. The lower beds are more regular and afford a stone suitable for building and trimming.

MUSCATINE COUNTY.

The Des Moines stage of the Coal Measures occurs in a narrow outlier along the Mississippi river about five miles in width and extending from Scott county to a point about three miles west

of the city of Muscatine. The beds which represent the Des Moines are largely mechanically deposited sediments, ranging from coarse conglomerates to fine shales and fire clays, with unimportant seams of argillaceous limestone and coal. The sandstones constitute the most important beds and occur in rather thick lenses. They are variable in texture, coloration and state of induration. On account of their inconstancy they are not as highly prized for structural purposes as might otherwise be the case. They have been used quite extensively in the past for foundations, retaining walls, and other structural purposes. At the present time, but little sandstone is being quarried in the county. The principal quarries are located on the West branch of Pine creek in Montpelier township, on section 21 in the river bluff in Sweetland township, and on Lowes river in section 32, Bloomington township. The quarry stone attains a thickness of sixty feet in the first quarry, is in heavy beds up to four feet in thickness, is rather fine grained, and is characterized by peculiar, wavy, ferruginous bands, probably due to infiltration of iron.

In the second quarry, the beds are a little coarser in texture, but otherwise similar to those in the first, while those quarried on Lowes river are less ferruginous and as a consequence, lighter in color, with occasional darker layers.

POLK COUNTY.

The Coal Measures as developed in Polk county comprise shales, argillaceous limestone, sandstone and occasional coal seams. The argillaceous deposits greatly predominate. The sandstones are usually imperfectly indurated, while the limestones occur only in thin beds or as "Cap-rock," and neither affords any considerable amount of material suitable for structural purposes. The sandstones have been quarried to some extent but are not used in important structures. The sandstone beds exposed at the foot of Capitol Hill have probably been more extensively developed than any other in the county and are said to have supplied material for the walls of old Fort Des Moines. The beds are exceedingly variable in color, texture and hardness and are easily accessible. The county must depend upon other sources for structural materials.

WEBSTER COUNTY.

WAYNE COUNTY.

Exposures of the underlying rocks are very scarce in Wayne county. The Des Moines stage of the Coal Measures occupies the major portion of its area. Stone suitable for quarrying is known to occur only along the south fork of the Chariton river near the east edge of the county. A small amount of rock has been taken out on the farm of Mr. Talkington in the northeast quarter of the southwest quarter of section 36, Wright township. Four feet of gray fossiliferous limestone are exposed, overlain with fifteen to twenty feet of drift. The stone is traversed by veinlets of calcite and separates into thin laminæ on exposure. The same bed has been worked at a few points farther up the river and over the line in Appanoose county. It can be of little importance except locally.

WEBSTER COUNTY.

The Des Moines river and its immediate tributaries have exposed heavy beds of sandstone at several points in the county. As a rule these beds are composed of massive, friable sandstone oftentimes strongly pyritic or marcasitic. The presence of these ingredients causes the stone to disintegrate rapidly on exposure while their presence in small quantity in a finely divided state produces discoloration of the exposed surface.

Several quarries have been opened and operated at various times. The most important one is located in the northwest quarter of the northeast quarter of section 14, township 88 north, range XXVIII west. The quarry is located in a small ravine where the rock is naturally exposed. An average section through the quarry face shows the following beds:

3.	Soil and drift	fert. 10-15
2.	Shale	2-3
1.	Sandstone	15

The sandstone is probably much thicker, but it has not been quarried below the bottom of the ravine. It is ferruginous and contains many selenite scales which look like mica. Even in a given layer the stone varies often in color and hardness. The colors are various shades of red. Some layers are practically

GEOLOGY OF IOWA QUARRY PRODUCTS.

useless for building purposes because they contain many small iron concretions. At certain points in the quarry the rock attains a fair degree of hardness. The layers are of a desirable thickness, varying from six inches to two feet. Jointing is imperfect, but sufficiently well developed to render quarrying easy. Some years ago the quarry was well equipped with steam derricks, and a side track gave good shipping facilities, but at present it is not operated. The product is known commercially as the Albee sandstone, and at one time this was the most extensive sandstone quarry in the state.

Sandstone quarries have been opened at other points in the county. In Fort Dodge some stone of fair quality has been taken out. North of the city the sandstone layers appear to be better cemented but have not been developed to any extent.

The Missouri.

The Missouri stage of the Upper Carboniferous is made up largely of off-shore deposits in which shales greatly predominate. Interbedded with the shales are a series of thin limestone layers varying from a few inches to twenty or even thirty feet in thickness, and persistent over considerable areas in the southwestern portion of the state. These limestones are usually quite free from such impurities as magnesia and pyrite, but they often display a decided tendency to become argillaceous. The ledges constituting the more important limestone zones are usually separated by clay partings, varying from a fraction of an inch to a few inches in thickness. The most important horizons belong to the Bethany sub-stage and are named after localities where they are typically exposed. From the base upwards the principal limestone members are as follows: 1, the Fragmental limestone, typically developed at Bethany, Missouri; 2, the Earlham limestone; 3, the Winterset limestone; 4, the DeKalb limestone; and 5, the Westerville limestone, from the town of the same name in Union county.

A sixth limestone horizon far above the strata of the Bethany, may for present purposes be designated the Stennett limestone. It is typically developed at Stennett in Montgomery county, and is believed to be present in the adjoining counties. The second

and third members are by far the most important and have been extensively developed at a number of points, notably at Earlham, Winterset and Peru in Madison county. The stone representing the different horizons varies considerably in weather-resisting properties but when properly selected, excellent material can be secured for all sorts of structural purposes.

ADAIR COUNTY.

Adair county is included within the area in which the Missouri strata are believed to be the country rock. Cretaceous beds probably overlie in part the Carboniferous rocks in the western part of the county but the all but universal concealment of the indurated strata by the loess and glacial bowlder clays renders accurate data difficult to secure. The shales and more calcareoargillaceous beds of the Des Moines stage of this series are believed also to appear beneath the fragmental beds of the Bethany at a few points on Middle river, along which the only quarry operations known in the county are carried on.

A well marked limestone horizon with associated beds outcrops on Middle river and its small tributaries where it crosses the northeast corner of Brown township. Below Howe, in sections 11 and 12, on a small branch from the southwest, quite extensive quarrying has been done. The openings are on the land of Mr. W. P. Perry and stone has been taken out for over twenty years. The following section may be observed in the northwest corner of section 12, close to the confluence of the above tributary and Middle river:

		FEET.
10.	Soil, loess, and drift conglomerate containing Cretaceous ma- terials	7
9.	Limestone, broken into blocks which are rounded by weather- ing and solution; buff in color, fossiliferous, narrow band of	
	chert in residual clay, both above and below	1.
8.	Limestone like No. 9 with two inch cherty clay residue below	Å
7.	Limestone, firm ledge somewhat broken by weathering;	
	marked tendency to separation into blocks by vertical joints	
6.	Shaly limestone, chert bearing, by weathering forms a reën-	
	trant in the quarry face	$1\frac{1}{12}$
5.	Forms limestone ledge, persistent	4
4.	Shaly limestone, blue to gray where unweathered, but iron-	
	stained at crop; persistent and forms a conspicuous reën-	
	trant	11
31		

GEOLOGY OF IOWA QUARRY PRODUCTS.

		FENT.
3.	Limestone, light brown, compact; has tendency to dissolve	
	along joints to form caverns. At its base is a heavy band of	
	chert which in places is pulverulent and white	12
2.	Limestone, cavernous, with tendency to jointing, separated as	
	a rule by thin shaly partings into three distinct ledges, 5, 10	
	and 9 inches in thickness	2호
1.	Regularly bedded, compact, brown to bluish limestone in 6	
	inch to one foot ledges, commonly separated by thin, brown	
	clay partings, contains occasional chert nodules near the top;	
	highly fossiliferous throughout to base of exposure	5
	з , з (

Stone has been taken out along a quarry face four to five hundred feet in length, the work being apparently limited by the heavy stripping. The base of the present exposure is about fifteen feet above Middle river. The lowest bed rests on earthy and carbonaceous shales, the contact being marked by numerous springs and seeps.

The best stone comes from numbers 8 and 9 near the top and from the basal member of the section. Number 1 especially affords excellent dimension material of any desired thickness. The output of this and neighboring quarries is used to a large extent locally for foundations, and for this purpose it is also hauled to Stuart and Greenfield.

To the south of the branch, and but fifteen to twenty rods distant from the foregoing, the same layers are worked. The beds outcrop also west of the road in section 11, where some quarrying is done. To the eastward, along the south side of Middle river, the limestone forms a terrace which is not deeply covered and where any quantity of stone is available.

Stone is also quarried in the southwest quarter of this same section, on the farm of Mr. Jas. Chambers. In the main the beds can be correlated with those of the Perry quarry section although the overburden is not so great and would prove less of a hindrance to development.

The Missouri beds outcrop at rare but gradually increasing intervals southeastward along the Middle river to its exit into Madison county. They are quarried at a few points in Harrison township. At, and in the vicinity of the mill dam at Port Union, the following succession of strata can be made out:

ADAIR COUNTY.

		FEET
12.	Shelly, fossiliferous limestone to be seen one-eighth mile	?
	above the dam in the hillside where rock has been quarried.	ť
11.	Firm ledges, good building limestone, to be seen at same	
	place	3-4
10.	Limestone breccia, containing angular pieces of compact lime-	
	stone of a maximum (size of 2 to 3 inches; there are occa-	
	sional fragments of dark chert in a soft limestone matrix.	
	Conspicuous in hillside 20 rods above site of dam	?
9.	Ocherous red and purplish weathered shale, in view	21
8.	Shelly limestone	?
7.	Solid ledge compact, durable limestone forming a shelf over	•
٢.		
	underlying shale, at south end of dam at level of water in	2
~	pond	6
6.	Gray shale with nodules and streaks of hard limestone, cylin-	
	drical forms, apparently vegetal remains	1호
5.	Bluish limestone capped with thin layer composed almost en-	
	tirely of well preserved brachiopod remains	18
4.	Dark blue, clean shale	2
3.	Brownish, cavernous limestone, not persistent	ł
2.	Black, slaty shale	$1\frac{1}{2}$
1.	Shelly limestone, breaking into nodular flakes and lenses on	
	exposure; in bed of stream below dam where it causes a low	
	falls. Known in excavation for mill wheel to consist of two	
	12 inch layers	2
Bol	ow is a "gummy" clay or soapstone which is practically im-	2
	enetrable to the churn drill.	
- p	enerable to the church drin.	

At all points observed, these strata occur beneath great thicknesses of glacial deposits. The limestone members of the section have afforded building material but their exploitation is of necessity limited. The beds above the fragmental limestone, number 10, are said to be quarried for local use on the farm of Robert Murphy on Middle river near the east county line, and at other points in this vicinity.

The two sections given above appear to include the basal members of the Missouri and the upper strata of the Des Moines stage, if regarded alone on stratigraphic position and lithologic similarity. There seems little question that number 10 of the Port Union section represents the base of the Bethany and that the non-brecciated beds above are the equivalent of the Earlham limestone in Madison county.* The Fragmental limestone does not appear in the Perry section as a distinctly brecciated layer. In other respects, the lowest member here visible, No. 1, is its

^{*} Geology of Madison county, Iowa Geological Survey, Vol. VII. page 511.

equivalent, and the underlying shales therefore belong to the Des Moines.

ADAMS COUNTY.

The country rock in Adams county is in general deeply concealed by the glacial deposits and outcrops at but a few points along the Middle and East Nodaway rivers. As in adjoining counties, the Missouri rocks consist largely of shales, which may become highly calcareous and even marly, interstratified with usually thin beds of limestone which are in some instances of a character and extent to be of value. Similar also to bordering counties, beds of otherwise valuable stone are so deeply buried that their utilization is out of the question.

The Upper Coal Measures outcrop at Carbon in Douglas township, where the Nodaway seam is mined. The "cap rock" is an eighteen inch ledge of firm limestone and appears near water in the river. It is quarried for local use here and at intervals along the stream to Mt. Etna in Washington township, but it is of little importance and is difficult to obtain.

Stone was formerly quarried at Corning in the banks of the East Nodaway. Limestone appears at a number of places in the bed of the river for a few miles southwest of the town. The abandoned French quarry is located south of the river in section 3, Jasper township. Talus obscures the old quarry face, but a few hundred feet to the north in the bottom and bank of the river, the following sequence may be made out:

		FEET.
5.	Drift	3
4.	Fine sand, iron-stained	4
3.	Shale, light blue, plastic	5+
2.	Limestone, hard, compact, gray in color, fossiliferous; breaks	i i
	easily at right angles to bedding planes and apparently does	I
	not weather easily on exposure	2‡
1.	Fossiliferous limestone, yellow, weathered, to water level	t.

There is evidence that quarrying has been carried on here on a scale of some magnitude, and the Corning stone is known and has been distributed over not only Adams county, but adjacent territory as well. The limestone is of good quality, and while extensive development is of necessity restricted by the heavy stripping, it should rank locally as a valuable resource.

CASS COUNTY.

Cass county is as a rule heavily covered with loess and drift, and the indurated rocks appear at intervals only along the larger waterways in the southern part of the county. The Missouri strata are known to be overlain in part with the Dakota sands of the Cretaceous.

Stone was formerly taken out at the old Fox quarries on the south bank of the West Nodaway in the southeast quarter of section 36, Noble township, and just across the road in section 31 of Edna township. The beds in these quarries belong to the same horizon as those exposed near Grant and described under Montgomery county, although no accurate correlations of individual strata can be made. The following section is compiled in large part from the *Geology of Montgomery County:**

13.	Soil and loess, heavy covering.	FEET.
12.	Broken limestone, shales and residual clay	2
11.	Greenish shale, iron-stained	4
10.	Limestone, light gray to buff, contains fossils; split by verti- cal joints into large blocks; two ledges separated by thin band of shaly limestone, upper ledge, 2 feet 3 inches, lower, 1 foot 4 inches	3 72
9.	Calcareous shale, fossiliferous	1
8.	Liniestone, sub-crystalline, gray to brown, in ledges from 9	
	to 14 inches; where exposed for only a few years, this stone is badly shattered and intervening shaly bands separate it into many thin ledges	
7.	Shale, calcareous	3
6.	Limestone, brownish, sub-crystalline to dull	1_{1e}^{1}
5.	Shale, in part gray, bituminous in lower portion	11
4.	Limestone, dark gray, coarse textured	불
3.	Shale, buff to gray, fossiliferous	11
2.	Shale, variegated, lower part carbonaceous, micaceous, and splits into conchoidal fragments	$2\frac{1}{2}$
1.	Limestone.	

At the present time, no quarrying is done at this point, and the lower members of the section, 6 to 1 inclusive, are largely covered up. All of the limestone ledges were used in heavy masonry work, and blocks of nearly any desired dimensions were obtainable. The base of the section is approximately twenty feet above the river. Coal blossom appears near water level in the river. The location of these quarries is favorable for supplying stone to Adams, Cass and Montgomery counties

^{*} E. H. Lonsdale, Iowa Geol. Survey, Vol. IV, pp. 393 and 435.

but their development has been and will be hindered by lack of transportation facilities and by the heavy stripping required.

Limestone and shale appear at a few points farther north along the West Nodaway and its branches, but always under heavy overburden. Near the southeast corner of section 20, Edna township, stone has been removed. The limestone beds appear also at points on Seven Mile creek, notably near Galion in Bear Grove township.

On the East Nishnabotna river near Lewis, and on Turkey creek, its principal tributary from the east, the Missouri strata appear in places. Stone has been taken from the west bank of the river on the farm of George Roberts, southwest of the town. At present, there is exposed one foot of light gray limestone overlying eight to ten inches of yellow clay and soft, disintegrated limestone. The lower bed is fossiliferous, and is approximately thirteen feet above water in the river. The exposure is covered with drift and loess aggregating fifteen to twenty feet.

Two miles north of Lewis on Turkey creek, in the northwest quarter of section 1, Cass township, ten inches of blue, hard, partially crystalline limestone outcrop in a ravine a few hundred feet back from "Rockyford," where limestone was formerly quarried. In the northeast quarter of section 1, six feet of weathered limestone are in view in ravines leading into Turkey creek, in places overlain with Cretaceous sandstone and plastic clays. Throughout, all exposures in this part of the county are covered with ten to sixty feet of superficial materials, which renders utilization out of the question.

CLARKE COUNTY.

The Missouri underlies practically the whole of Clarke county, but good exposures are rare, owing to the heavy drift mantle and the nonindurated character of the stratified rocks. Limestone beds outcrop along the south branch of Whitebreast creek in Green Bay township, about six miles south of Osceola, and numerous crops appear along the south branch of Squaw creek in Ward township. Several quarries have been opened along the creek named, and a large quantity of stone has been quarried and

DALLAS COUNTY.

used for foundations in the principal residences and many of the business blocks in Osceola. Two quarry sections given below afford a fair idea of the beds of commercial value.

The Carpenter quarry, located four and one-half miles northwest of Osceola, and about one-fourth mile west of Squaw creek:

		FEET.
5.	Drift, with limestone bowlders, variable in thickness; at-	
	tains great thickness in the bluff, at the face	2-4
4.	Limestone, hard, brittle; ledges uneven, gray to blue, weath-	
	ers almost white; fossiliferous; 2 to 4 inch clay partings	
	near the base	7
3.	Limestone, shaly to clayey, in places clay only	1
2.	Limestone, hard, tough, fossiliferous; ranges from gray to	
	blue. The upper layers are fairly even, and range from	
	6 to 8 inches in thickness	4
1.	Shale, exposed	4

The following section is taken from the vicinity of Short's quarry, which is located in the northwest quarter of the southeast quarter of section 2, Ward township:

		FEET.
7.	Drift and weathered limestone	4-10
6.	Residual clay	$1\frac{1}{6}$
5.	Compact, gray limestone in 5 ledges: 8 inch, 14 inch, 2 inch,	
	2 inch clay parting, 4 inch, 1 inch clay parting, 14 inch	
	ledge. Total	3 1
4.	Fossiliferous, gray limestone separated from number 3 by 2	
	inches of clay	11
3.	Buff limestone, hard and fossiliferous below, separated by	
	thin clay seams	1
2.	Soft, weathered limestone	1
1.	Buff limestone, passing into gray, fossiliferous ledges below.	25

Building stone only is produced.

One-half mile farther up this creek at the Carter quarry, the limestone is seen to rest on a heavy bed of yellow to bluish calcareous shale, nine feet thick, eight inches of which are exposed.

DALLAS COUNTY.

The Missouri occupies a triangular area in the southwestern corner of Dallas county. Exposures are limited to Adams and Union townships. The beds consist of a series of shales and limestones, all of which belong to the Bethany sub-stage. Two principal limestones can be recognized and are believed to correspond to the Fragmental and Earlham horizons. The best sections appear along Bear creek and its tributaries, and a number of the outcrops have been quarried quite extensively. The sections given below may be taken as a fair average.

An abandoned quarry in the southwest quarter of section 28, Adams township, shows:

	I	EET.
9.	Drift of variable thickness.	
8.	Limestone thinly bedded, slightly arenaceous	6
7.	Talus slope	. 8
6.	Limestone	4
5.	Shales, gray, calcareous	. 3
4.	Limestone	÷
3.	Shales, gray	. 4
2.	Limestone, fragmental.	$2\frac{1}{2}$
1.	Des Moines series, exposed about	60

In the operation of the quarry, number 4 was the lowest bed removed. The quarry is located well up toward the top of the hill, and the limestone does not appear to extend much farther to the east and north of this point. The same beds may be viewed along the east and west road about a half mile south of the above quarry, in section 32. The quarry was operated at one time, a switch being extended from the Chicago, Rock Island and Pacific railway. Large quantities of stone were shipped. Most of it was used for railway ballast and construction.

Brown quarry section located on the southeast quarter of section 22, Union township:

		FEET.
8.	Drift and weathered material	. 1
7.	Limestone	. 10
6.	Talus slope, probably shale	6
	Shale, black, fissile	
+.	Limestone, blue, compact, exposed	
3.	Talus slope	25
2.	Limestone, impure and fragmental below	3
1.	Shale, calcareous, ferruginous, exposed	3

The above quarry was opened about fifty years ago, and was worked continuously for more than forty years. The rock quarried is No. 7, which is a blue to buff, compact and evenly bedded limestone. The individual ledges vary in thickness from eight

to ten inches, and are separated by shale partings. Chert nodules in well defined bands appear at certain horizons.

The upper limestone member, No. 7, is also well exposed in a quarry on the southwest quarter of section 35, just north of the Madison county line. It has a thickness at this place of twelve to fourteen feet, and is underlain by blue shales. The quarry was opened more than 20 years ago, and formerly was connected by a switch with the Spirit Lake branch of the Chicago, Milwaukee and St. Paul Railway. The rock utilized was the heavy bed of rough limestone. Almost the entire product of the quarry was used as crushed stone, and was shipped to Des Moines, and employed in the concrete foundations of the brick pavements. The amount of stripping was large, and added greatly to the cost of quarrying. The quarry has long since been abandoned.

Small quarries have been opened from time to time at other points in the Upper Coal Measures in the vicinity of Adel and Waukee, but these were operated intermittently, and were of local importance only.

DECATUR COUNTY.

The Missouri stage is represented in Decatur county by the Bethany sub-stage, which comprises four, possibly five, well defined limestones, interbedded with variable shales, in the main calcareous. The basal limestone member represented in the county is known as the Fragmental, and is typically exposed at Bethany, Missouri. Exposures in the county are not important, and are usually obscured by the overlying drift and by talus from the beds above. Where it is typically developed, it is not sufficiently indurated and uniform in texture to be a desirable bridge or building stone. It could be used, however, for road work, concrete, and railway ballast. So far as known, it has never been utilized in Decatur county. All of the limestones are essentially non-magnesian, are of great purity, and as a rule, contain little iron pyrite or other objectionable constituents.

The Earlham limestone appears in sections along the Grand river, in the vicinity of Davis City, and in Burrell township along Pot Hole creek. At both of these points, some quarrying has been done, the largest quarry in the county being located at Davis City, at which place the Boswell quarry shows the following section:

		FEET.
6.	Soil and loess	. 2-4
5.	Limestone	. 1
4.	Rotten stone and shale	. 2
3.	Limestone, 14-inch ledge overlying a 3-inch ledge	. 1호
2.	Shale and rotten stone	. 1
1.	Limestone, with wavy bedding, ledges running from 3 to 16	6
	inches	. 6

The courses appear to be somewhat persistent, but are variable in thickness. A black shale appears below the basal limestone and this shale is in turn underlain by the Fragmental limestone. Higher in the bluff's, the Winterset limestone appears. On Pot Hole creek, the section given below is exposed and may be taken as fairly representative:

	FEET.
3.	Limestone, ash gray to brown, fine-grained, thin-bedded, with
	courses up to 1 foot in thickness, and shale partings 6-10
2.	Shale, drab, imperfectly exposed, but showing 1 foot of black
	shale
1.	Limestone, brecciated or fragmental type, firmly cemented
	and apparently non-fossiliferous 4

The beds dip to the west here, and higher up the stream the Winterset appears in the hills. Some quarrying has been done on the opposite side of the river, and blocks of considerable thickness still mark the site of the old quarries. It is reported that stone from this quarry was formerly dressed and sold for monumental work.

The Winterset limestone exhibits good exposures in the vicinity of Lamoni, along Hall and Elk creeks, in Bloomington township, in addition to the localities already mentioned in discussing the Earlham. One of the best sections appears along Pot Hole creek, about five miles northeast of Lamoni, and is given below:

F	R	F	т	
- · ·	~	~		٠

6.	Limestone (Winterset) with Spirifer cameratus, Productus punc-	
	tatus, Productus costatus, Athyris subtilita, etc	15
5.	Shale, gray to drab	$3\frac{1}{2}$
4.	Shale, bituminous	$2^{\frac{1}{2}}$
3.	Coal	1 5
2.	Shale, gray	6
1.	Limestone (Earlham) in bed of creek.	




FIG 40-Winterset limestone on Pot Hole creek with shales below extending down to the Earlham limestone.

In nearly all sections of the Winterset, in addition to the shales above and below, one or more of the other limestone members of the Bethany sub-stage are present.

The DeKalb member is exposed both east and west of DeKalb station, and at numerous other points in the county. The sections given below may be considered fairly representative:

SECTION EAST OF DE KALB STATION.

		FEET.
6.	Stripping, bowlder clay	6
5.	Limestone, irregular and waterworn	5
4.	Shale, hard	12
3.	Limestone, irregularly bedded	18
2.	Shale or bastard rock	2
٦.	Limestone in five ledges that are respectively 9, 12, 6, 13, and	
	8 inches in thickness	4

SECTION ONE MILE WEST OF DE KALB STATION.

		FEET.
4.	Limestone	1
3.	Limestone	ę
2.	Limestone	3
1.	Limestone	*

A fifth limestone horizon belonging to the Bethany and present in the county was recognized by Bain, who designated it provisionally as the Westerville limestone. It is typically exposed near Westerville, in Union county. It has not been quarried to any considerable extent in Decatur county. It occurs in the hills along Sand creek, attains a thickness of ten feet and is quite readily accessible. It is separated from the DeKalb by the usual shale layers. All of the limestones represented occur in comparatively thin beds ranging from three to sixteen or even eighteen inches in thickness, are fairly persistent, each horizon rarely exceeding fifteen feet in thickness, and are quite uniform in composition. They do not resist weathering influences well. After undergoing repeated freezing and thawing, they are subject to spalling, and the ledges break down rapidly on exposure. While quarrying operations have been carried on somewhat intermittently for more than half a century, very little stone is produced at the present time. There is but a single crusher in the county and that is located at Davis City. The general quarry products consist of rubble, rough stone for foundation and well purposes, and crushed stone. In the early history of the county, lime was burned at several points. On account of the high percentage of calcium carbonate and the lack of siliceous and clavey impurities, the lime was white, and in slaking, produced considerable heat, not necessarily objectionable features for some purposes, but producing a weaker mortar than can be secured from the magnesian limestones.

Owing to the establishment of large plants at Ash Grove, Springfield, and other points in **Miss**ouri, the cost of producing lime was greatly cheapened. The local plants were unable to compete, and were discontinued.

FREMONT COUNTY.

The Missouri as exposed in Fremont county comprises a complicated series of interbedded limestone bands and shales. While

FREMONT COUNTY.

numerous limestone beds are present, and are fairly persistent, none are of sufficient thickness to merit distinctive names or individual notice. In general the individual beds rarely exceed four feet in thickness, and are almost inaccessible on account of the excessive overburden. Some quarrying has been done. mainly along the base of the Missouri river bluff. A few unimportant openings have been made in the interior of the county in the vicinity of Riverton, and along Plum creek, in Green township. The only quarries which have been in operation recently are in the vicinity of Thurman in Scott township. The limestone beds when first exposed appear to be well indurated, and the layers range from four to eight or ten inches in thickness, occasionally attaining even greater thicknesses. The stone is used for rough masonry, such as foundations for buildings, wellcurbs, retaining walls, and other rough work. On exposure to the elements, it does not resist weathering well, but rapidly takes on a pseudo-concretionary structure, evidently due to its fragmental character and imperfect cementation. This effect is well shown in the retaining wall north of Thurman along the Thurman-Bartlett wagon road. All of the limestones appear to be




Fig. 41-Retaining wall north of Thurman showing characteristic weathering of Missouri limestone as developed in the immediate vicinity.

non-magnesian; on account of their limited thicknesses and heavy overburden, they are never more than of local importance. The following sections may be considered fairly representative.

Section in the bluff near the south line of section 14, Scott township:

FEET.

ъ

9.	Thick loess cover.	
8.	Limestone, fine-grained, oölitic texture	3
7.	Limestone, impure, fossiliferous	$2\frac{1}{2}$
	Limestone, gray, massive, with thin shaly partings	
5.	Limestone, gray, highly fossiliferous	2
4.	Shale, gray, with black shale partings	$1\frac{1}{2}$
3.	Limestone, bluish, with occasional crinoid stems	1
2.	Shale	$1\frac{1}{2}$
1.	Coal reported	1 =

Section on Mill creek, near the center of the southwest quarter of section 33, Riverton township:

	Ŧ	EET.
10.	Drift and loess of indefinite thickness.	
9.	Shale, weathered, yellow	10
8.	Limestone, gray to white, with greenish shale partings, some-	
	what pyritic, small blocks of durable stone obtainable	3
7.	Limestone, weathered, marly, iron-stained	$2\frac{1}{2}$
6.	Shale, blue to black, calcareous, with yellow blotches and	
	small compact concretions, slightly arenaceous	4
ā.	Talus slope, probably limestone	2
4.	Sandstone, fine-grained, soft	
3.	Silt, shaly, and friable	
2.	Sandstone, fine-grained, calcareous, varying in color from blu-	
	ish gray to brown, well indurated	2
1.	Shale, bluish gray, with reddish arenaceous seams, and large	
	irregular calcareous concretions lodged in the vertical or in-	
	clined joints	8
	-	

Numbers 1 to 4 inclusive, appear in the bed of Mill creek but are not well exposed.

GUTHRIE COUNTY.

Suitable material for building purposes is to be had from the Missouri, in Guthrie county. Strata belonging to this stage are known to be present over about one-third of Beaver township and to occupy essentially the whole of Penn in the southeast corner of the county. This stage is represented by the Fragmental and Earlham limestones of the Bethany and by a portion of the Winterset section. Those rocks appear along the lower

GUTHRIE COUNTY.

portion of Beaver creek, Deer creek, Long Branch and South Raccoon river, in ledges varying from six to twenty-four inches in thickness and separated by shaly or clayey partings. The following typical section taken from the *Geology of Madison County*,^{*} will serve to show the nature and succession of the beds. It is taken from along Deer creek, section 19, Penn township. Good exposures are lacking as the stone has not been quarried extensively at any point.

		FEET.
5.	Limestone, coarse, gray; with Fusulina similar to that occur-	
	ring at Winterset	2
4.	Shales, exposed only in part	8
3.	Earlham limestone, ash gray, with conchoidal fracture, in lay-	
	ers two to ten inches thick, separated by shale partings	12
2.	Shale, gray, argillaceous, becoming bituminous and slaty at	
	the top	10
1.	Limestone, fragmental, made up of irregular bits of lime rock	
	filled in with calcareous clay. In places the rock can be	
	picked to pieces with the fingers; elsewhere it hardens up	
	into massive layers two feet in thickness	10

The lowest member of this section rests on sandy shales which form the top of the Des Moines stage. Ten to thirty feet of loess and drift overlie the exposures along Deer creek, and wherever the beds appear along the other streams mentioned they are also invariably buried beneath a heavy mantle of the same material.

HARRISON COUNTY.

Exposures of formations older than the Pleistocene are found in Harrison county at a few points along the Boyer river. At Logan, both above and below the mill, limestone has been quarried at the east side of the river valley. Some six miles farther up the river, and two miles below the town of Woodbine, considerable stone is said to have been quarried in the left bank of the Boyer.[†] The strata are prevailingly limestone, and belong to the Missouri stage of the Upper Carboniferous. So far as known, they are the most northern exposures of these measures in Iowa.

†C. A. White, Geology of lowa, Vol. II, 1870, p. 180.

^{*}J. L. Tilton and H. F. Bain, Iowa Geological Survey, Vol. VII, p. 448.

No stone is now taken out at either of these localities, and the old quarry faces are greatly obscured by rock debris. The following section is in view just above the mill and across the river from the town of Logan:

		FEET.
5.	Loess, passing into sands below	40+
4.	Sand, containing coarse gravel and bowlders of a variety of igneous types, plainly Pleistocene	15
3.	Linestone, decayed above, and splitting irregularly along bed- ding planes; color buff, contains much crystalline calcite, and is fossiliferous. <i>Productus longispinus</i> , <i>P. costatus</i> and <i>Spirifer cameratus</i> are abundant. Ledges are but a few	
2.	inches thick, and but small blocks can be obtained Limestone, coarse in texture, composed largely of a shell bree- cia. Spirifer cameratus, Athyris subtilita and crinoids are common. Badly weathered and iron-stained in places, the iron frequently distributed in concentric bands, giving the appearance of a sandstone; occasional nodules of both light	
1.	and dark chert Limestone, gray to blue, splitting in ledges a few inches thick; highly fossiliferous; said to extend down several feet. Breaks into small blocks, but is the principal quarry stone, exposed	

A face perhaps 100 feet in length is open at this point. The base of this section is about three or four feet above the water in the river, which is but fifty feet distant. While the rock is suitable for ordinary rough work, quarrying has been limited by the excessive overburden. This same factor determines the amount of stone available in the other localities mentioned. Since the county is in general covered with a great thickness of recent deposits, which require removal, the production of stone will of necessity be very limited in the future.

MADISON COUNTY.

The Missouri limestones underlie about two-thirds of Madison county, and belong entirely to the Bethany sub-stage. The four limestone members representing this sub-stage are well represented in the county and all may be observed along Middle river in Lincoln township. A composite section, produced by blending the beds exposed along the ravine in section 22 in Lincoln township with the lower beds which may be seen in the locality of the Devil's Backbone, is as follows:

MADISON COUNTY.

	E	ΈΕΤ.
13.	Glacial debris variable in character and thickness.	
12.	Limestone, yellow, earthy; thinly bedded, Fusulina zone	4
11.	Shale, variable in color and composition, bisected by compact	;
	limestone and decidedly calcareous above	13
10.	Limestone, coarse, with shaly partings	3
9.	Shale, dark, carbonaceous in part and with calcareous, fossil-	
	iferous bands	8
8.	Limestone, blue, fossiliferous, with shaly partings	. 3
7.	Shale, dark above; lighter and calcareous to marly below	5
6.	Limestone, yellowish above, shaly partings below	17
5.	Shale, black above; variable, earthy, yellowish, calcareous	3
	beds below	
4.	Limestone, with shale partings	12
3.	Shale, black above, arenaceous below; the two members sep-	
	arated by a thin band of limestone	18
2.	Limestone, exhibits a nodular structure in weathering; frag-	
	mental, with shale parting near the middle	9
1.	Shale, exposed	. 20
	-	

Number 2 in the above section corresponds to the Fragmental phase of the Bethany, typically developed at Bethany, Missouri, and forms the ledge over which the water falls at the Backbone mill. Number 4 represents the Earlham, number 6 the Winterset, and number 12 the Fusulina or DeKalb phase, according to Bain in his Decatur county report. All of the members are comparatively pure, the limestone being essentially non-magnesian and reasonably free from iron pyrite. The associated shales are usually more or less calcareous and often carry considerable of the iron sulphides. The two middle limestone members are the ones most widely distributed in the county, and are the only ones quarried extensively.

The Fragmental limestone apparently occurs in heavy beds in fresh exposures, but where the beds have been exposed some time, they readily show their fragmental character, and are practically worthless for structural purposes.

The Missouri limestones are responsible for a prominent topographic feature producing a well marked escarpment which crosses the county diagonally in a northwest-southeast direction. The principal streams cross the escarpment at right angles and the most important outcrops occur where the streams debouch on the Lower Coal Measures. Quarry opening has been limited to the streamways which have railway facilities, and three cen-

32

ters are worthy of mention. These, named in their order from northwest to southeast, are as follows: Earlham, Winterset, and Peru. Unimportant quarries have been opened and operated from time to time at numerous other points but at present do not merit individual mention.

The Earlham beds have been most extensively quarried and afford a fair grade of stone suitable for dimension stone, rubble, and crushed stone. Near Earlham two quarry companies have operated extensively, and are directly connected with the main line of the Rock Island Railway. The first is owned and operated by the Earlham Land Company with offices in Des Moines, and is located about one and one-half miles south of the railway station in Earlham, along the north branch of North river. The section exposed is as follows:

EARLHAM LAND COMPANY. QUARRY SECTION.

		FEET.
4.	Loess and drift, of variable thickness	10-14
3.	Limestone, in regular beds, with shale parting near the mid-	
	dle	9
2.	Limestone, less evenly bedded than the above, hard and brit-	
	tle	6
1.	Sandstone, calcareous and shaly, exposed.	

The second is located along the main line of the Chicago, Rock Island and Pacific Railway two miles east of the town of Earlham, on Bear creek, and is owned and operated by S. A. Robertson of Des Moines. The sequence of beds is as follows:

ROBERTSON QUARRY.*

	FEET.
Loess and drift, variable	2-8
Limestone, gray to buff, evenly bedded	2
Limestone, irregularly bedded, with some cherts	3
Limestone, evenly bedded, becoming shaly near the middle	4
Limestone, shattered, unevenly bedded, cherty	11
Limestone, rather evenly bedded above, and unevenly bedded	
below. Hard and compact, but in thin ledges	6
Sandstone, calcareous and shaly, exposed.	
	Limestone, gray to buff, evenly bedded Limestone, irregularly bedded, with some cherts Limestone, evenly bedded, becoming shaly near the middle Limestone, shattered, unevenly bedded, cherty Limestone, rather evenly bedded above, and unevenly bedded below. Hard and compact, but in thin ledges

*At the present time owned by the Iowa Portland Cement Company and will supply the raw materials for their Des Moines plant.




PLATE LIX-S. A. Robertson quarry, Earlbam, Madison county, Iowa, showing the principal limestone beds with their characteristic clay partings.

A composite sample was selected from the Robertson quarry and analyzed. The result of the analysis is given below:

Insoluble	7.85
Iron oxide and alumina	1.00
Calcium carbonate	91.15
Magnesium carbonate	0.61
L. G. MICHAEL,	Analyst.

The beds lie almost in horizontal position, and have little overburden. Most of the quarrying here is done by hand methods, although the plant is equipped with steam power, tram cars, and rope haulage. The product consists of dimension stone, rubble, and crushed stone. Practically all of the waste resulting from the quarry operations is sent to the crusher, the plant being equipped with a Gates Gyratory crusher, an elevator, and revolving screen. While the plant has a capacity of 200 yards of crushed stone per day, it is operated only intermittently.

The quarry of the Earlham Land Company has also been worked only intermittently during the past few years. The amount of overburden is rather greater than at the Robertson quarry. The equipment and quarry methods employed and products put upon the market are practically the same at both quarries.

The Winterset limestone has been most extensively developed in the vicinity of Winterset. The stone used in the Madison county court house was obtained from the local quarries. The building was erected about thirty years ago, bearing the date of 1876, and all parts are in an excellent state of preservation save some of the stone stops, and one or two of the large columns. which show signs of failure due to selection of poor materials. One of the porch columns has become roughened owing to the presence of "clay balls" which appear to be one of the most serious defects in the stone but could be avoided by careful selection. Several of the steps have been replaced while others show signs of weakness. The failure in this instance was due to spalling and opening of cracks along bedding planes. The most of the materials used in the court house were obtained from the quarry in the northwest quarter of section 12 and the "Backbone" quarry, both in Lincoln township.

A good section showing the Winterset beds may be viewed within the city limits about a half mile southeast of court house square. The sequence is as follows:



FIG. 42—Winterset quarry located about one-half mile southeast of the court house, Winterset, Madison county, lowa.

		FEET.
7.	Drift and soil (thickens greatly in the bluffs)	3
6.	Limestone, disintegrated, uneven on the upper surface and	
	probably thickens toward the bluffs, exposed	3
5.	Limestone, gray, heavy-bedded, somewhat porous and fossilif-	
	erous	3
4.	Limestone, fossiliferous and presents a concretionary facies;	
	decidedly argillaceous	$1\frac{1}{8}$
3.	Limestone, gray to buff, hard, brittle and fossiliferous; un-	
	evenly bedded, top and bottom layers thickest, slightly con-	
	cretionary	8
2.	Limestone, shaly, gray to yellow, highly fossiliferous	$1\frac{1}{2}$
1.	Limestone, buff to gray, somewhat unevenly bedded and	
	slightly clayey; massive in unweathered sections, exposed	4

The base of the above section is about sixteen feet above the roadway, which follows the ravine down to Middle river. A black shale band appears in the bluff about ten feet above number 6 in the section.

Although important shales are not exposed in the immediate vicinity, an abundance of shale occurs within easy reach, but is

MADISON COUNTY.

usually more or less obscured by the heavy talus from the superincumbent deposits. East of Winterset, in the pit of the Winterset Brick and Tile Plant and in the cut along the wagon roadway leading north from the plant, the following beds may be viewed:




FIG. 43-Quarry near top of hill southwest of Winterset, showing limestone above the black shale which appears well up in the ravines south of town.

Roadway and pit section of the Winterset Brick and Tile Company:

FEET.
Drift and soil, oxidized a deep red below the soil zone; lower
portion contains lime concretions
Limestone, blue-gray to iron-stained yellow; beds exposed
along roadway; do not run more than six inches in thick-
ness. Occasional shale partings ranging from a few inches
to more than a foot in thickness appear throughout the sec-
tion 25
Shale, black, carbonaceous
Talus slope (probably shale, in part at least)
Shale, plastic, gray-blue
Shale, arenaceous 10
Shale, plastic, variegated, blue-gray to red

The lower shale members, numbers 1 and 2, have been sampled and analyzed. An average sample was selected from the Winterset quarries and analyzed. The results of both sets of analyses are given herewith:

	1.	2.
Silica (SiO ₂)	64.74	26.72
Alumina (Al ₂ O ₃)	18.07	3.83
Ferric iron (Fe ₂ O ₃)	6.90	3.11
Lime (CaO)		36.08
Magnesia (MgO)	1.30	0.48
Potash (K ₂ O)		1.12
Soda (Na ₂ O)		0.18
Sulphur trioxide (SO ₃)	0.15	0.22
Moisture	1.99	0.55
Loss on ignition	4.15	28.40
Totals	100.05	100.69
Α. Ο. Απ	DERSON	, Analys

Number 1 represents an average sample taken from the pit of the Winterset Brick and Tile Company.

Number 2 represents the clayey partings in the Winterset limestone.

Analysis of Winterset limestone selected from City quarry.

Insolublel	2.63
Iron and alumina	L.18
Calcium carbonate 8	4.34
Magnesium carbonate	2.19
Moisture	0.02
Total	10.36

Similar limestone deposits are to be found along the Chicago Great Western railway at Peru. According to T. E. Savage, the beds exposed at this point are as follows:

	PI	ET.
10.	Yellow colored loess	-8
9.	Drift, reddish brown above grading down to gray below; con- taining numerous bowlders in the lower portion	15
8.	Gray or yellowish limestone, argillaceous, fine-grained; in three layers respectively 15, 18, and 12 inches in thickness.	1.1
	Much stained in npper part.	44
7.	Bluish colored shale, with a hand of limestone 1 to 5 inches in thickness near the middle portion	18
6.	Dense, gray fimestone, in layers 16, 24, 6 and 16 inches in thickness.	5
õ.	Band of gray shale	1
	Layer of gray linestone, crinoidal in lower portion	23

MILLS COUNTY.

The principal product of the quarry at the present time is crushed stone, which is used extensively in and about Des Moines.

According to Mr. Savage the bluff continues a distance of onehalf mile along Clanton creek. A composite sample was selected from the limestone members of the above section and analyzed, and the results of the analysis are given below:

Silica	17.16
Iron oxide and alumina	2.64
Calcium carbonate	72.76
Magnesium carbonate	2.86
Sulphur trioxide	0.95
Moisture	
Combined water	3.12
Analyzed by L. G. M	AICHAEL.

Lime of acceptable quality was formerly burned at several points in the county, viz., Winterset, Peru, and in Jefferson and Madison townships. The industry never attained any considerable importance, and was abandoned on the introduction from other districts of limes which were of better quality and could be produced more cheaply.

MILLS COUNTY.

The constitution of the Missouri in Mills county is almost an exact duplicate of the stage in Fremont county to the south. The shale members greatly predominate, and as before, the exposures of the inducated beds are limited almost wholly to the bluffs facing the Missouri river. A few exposures are found elsewhere, especially along the Nishnabotna river and its immediate tributaries. While the limestone ledges appear at a considerable number of points, quarrying operations have been carried on at a very few, and the probabilities are that the industry will never attain any importance in the county. The leading sections are given below.

Section in the bluffs in the southeast quarter of section 16, Lyons township:

		FEET
13.	Loess and drift of indefinite thickness, which reach great	
	depth immediately back from quarry face, average	18
12.	Limestone, oölitic above and compact below	3
11.	Shale, gray, with two calcareous stone layers about 31 and 41	
	feet from the upper surface, fossiliferous throughout	65
10.	Limestone	1
9.	Shale, gray, calcareous and fossiliferous	1
8.	Limestone with a band of chert	1号
7.	Shale, gray and black, slightly calcareous, with occasional	
	streaks or pockets of coal	11
6.	Limestone, compact, white, breaking preferably along vertical	
	planes	1
5.	Shale, varying from slightly to highly calcareous	2
4.	Limestone, gray, fragmental, some of the fragments clean and	
	some covered with oölitic crust, all imbedded in a fine-	
	grained matrix	35
3.	Limestone, shaly, grading into 4	1
2.	Limestone, yellowish gray, in heavy ledges, showing a tend-	
	ency to wedge out, shale partings present	4
1.	Shale, bluish gray to black, and talus	8

The above is the most important section in the county, and continues along the bluff for about half a mile. Extensive quarrying was carried on formerly, but the industry has been practically abandoned. Number 2 appears to have furnished the most important quarry stone. A small quantity of stone is now burned for lime at this place.

Section formerly exposed in the quarry near the Missouri river bluffs, at Mills station:

		FEET.
6.	Loess and drift of variable thickness	50-60
5.	Disintegrated limestone containing Fusulina cylindrica	4
4.	Yellow shale or disintegrated limestone containing Fusulina	
	cylindrica	$2\frac{1}{2}$
3.	Limestone, decayed and yellow above, gray and sound below,	
	containing numerous nodules of fossiliferous chert	3
2.	Concealed, probably shale	2
1.	Bluish, dark gray limestone	1

Only No. 3 is now visible in above section. The same stone appears in the stream channel south of the railroad.

Section in the quarry at Henton:

5.	Loess and drift of variable thickness.	
4.	Shale, gray, with thin calcareous layers and occasional small	
	calcareous concretions	2
3.	Limestone, gray or yellow	11
2.	Limestone, gray to cream colored, with dark cherty concre-	
	tions several inches in diameter, somewhat pyritic	1
1.	Limestone, light bluish gray, in heavy ledges with some shale	
	partings, and irregular nodules of chert; fossiliferous	3

Several small quarries have been opened in this vicinity. Quarrying operations have, however, been carried on only intermittently, and then in a dilatory way. Away from the Missouri bluffs, very few quarries have been opened, although the limestone members are occasionally exposed. The section given below shows more limestone than the average.

Section near the banks of Silver creek, one-third of a mile west of the center of section 5, White Cloud township:

		FEET.
7.	Loess and gravelly drift	17 +
6.	Shale, marly	-51
5.	Linestone, grayish yellow, in three or four heavy ledges,	
	cherty and cavernous	6
4.	Limestone, grayish blue, compact	8
3.	Talus slope	2
2.	Limestone, yellow, fragmental	2
ι.	Limestone, formerly quarried, but now concealed to water	
	level of Silver creek, about	3

These beds are much obscured, the outcropping edges of No. 5 being the only stone visible in place. Quarries were formerly operated in section 36, Rawls township, the upper ledge being striated. Stone is no longer quarried in the vicinity.

MONTGOMERY COUNTY.

Strata belonging to the Missouri stage of the Upper Carboniferous underlie the whole of Montgomery county. They are covered in part by Cretaceous beds, but are exposed at a large number of places along the principal streams. Carboniferous strata are the country rock of all lowlands, where the drift or alluvial beds rest directly upon them.

The principal exposures of economic importance occur along East Nishnabotna river and Walnut creek in the western half

507

FEET

of the county, and on the lower course of Tarkio river and the upper course of the West Nodaway in the eastern part of the county. The quarry industry is not at present in a very flourishing condition, but stone suitable for common building purposes has been taken out at times from a score or more of different places. Many of the quarries that were formerly worked on a scale of some magnitude are now abandoned and good, unobscured sections are somewhat difficult to find.

The town of Stennett in the southern part of Sherman township is the center of what has been the most extensive quarry operations in the county. Lonsdale^{*} records in his report on Montgomery county in 1895, nine working quarries in this district. Some dressed stone was produced and large quantities were shipped. At present stone is being taken from but one opening, the W. Stennett quarry, and this is sold locally. The section here as given by Lonsdale is as follows:

		FEET.
12.	Soil and loess	8
11.	Clay, residuary, red to brown in color	$1\frac{1}{5}$
10.	Limestone, weathered	. 2
9.	Shale, argillaceous	1
8.	Limestone, hard	18
7.	Shale, clayey, buff to gray	. 3±
6.	Limestone, earthy, in part ocherous	$2\frac{1}{2}$
5.	Limestone, shaly	. 3
4.	Limestone, impure, earthy	1
3.	Limestone, hard, sub-crystalline	3
2.	Limestone, contains much dark chert	ŝ
1.	Limestone, in thin layers	. 6

Number 8 is persistent in all exposures in the vicinity, and is one of the principal ledges used. It is hard, blue in color, and a very good building stone. As observed in the quarry, the other beds appear less stable under weathering influences. Occasional thin bands of shale separate the limestone ledges in most exposures. An overburden of two to eight feet of soil and loess is usually present, and this, along with on an average of five feet of worthless stone, must be stripped.

The principal quarries that have been worked here are located in sections 22, 26 and 27, of Sherman township. There are considerable areas in this vicinity in which the limestone is not

^{*}Iowa Geological Survey, Vol. IV, 1894.




PLATE LX-Typical exposure of the Missouri stage of the Coal Measures. Fate quarry, Stennett.

far beneath the surface, and where it would be available without an excessive amount of stripping. Near the southeast corner of section 21, and in section 22, along a small tributary, is exposed a thickness of some twenty-six feet of limestone strata, the principal layers of which are lower than the Stennett quarry section given. A maximum depth of twenty feet of loess covering is present a little back from the present face.

Following is the section at the old McCalla quarry, in the southwest quarter of the southeast quarter of section 23, Sherman township:

		FEET.
13.	Soil	1
12.	Limestone, decomposed, Fusulina-bearing] ^ş
11.	Clay, for the most part residual	1낢
10.	Limestone, hard, light to dark gray	also a
9.	Limestone, with black flint, hard in central part; many Fusu-	
	lina present throughout	6
8.	Limestone, buff to brown in color, Fusulina irregularly distrib-	
	uted	1
7.	Limestone, light, 12-inch ledges; weathered	18
6.	Unexposed, probably similar to No. 9	4
5.	Limestone, thin layers, shaly partings	5
4.	Limestone, hard, grayish brown; concretions of dark flint dis-	
	seminated in central portions	11
3.	Linuestone, earthy	1
2.	Shaly partings	16
1.	Limestone, buff, earthy	1

Several ledges of usable stone are here available, and the covering is not thick.

Limestone has been quarried along Walnut creek, in the east half of section 1, Walnut township. The following section was formerly exposed:

		FEET.
6.	Soil and residual material	5
5.	Shale, buff to gray	18
4.	Limestone (decomposed), and shales	5
3.	Limestone, flint-bearing	11
2.	Limestone, hard, grayish, in two ledges; very fossiliferous,	
	dimension stone	$1\frac{1}{2}$
1.	Limestone, "blue layer," dimension stone	11

Near Climax in the southeast quarter of section 19, West township, some ten feet of the Missouri strata under a heavy overburden were formerly quarried. They were:

		FEET.
7.	Soil, loess and drift	18
6.	Limestone, hard, drab, finely textured, not fully exposed	1
5.	Limestone and shale, marly	3
4.	Shale, argillaceous, gray	2
3.	Limestone, bluish, dull, earthy	1
2.	Shale, argillaceous, gray	1
1.	Limestone, light blue, hard; dimension stone	1]

Two or three small quarries have been worked along the Middle Tarkio river and its tributaries in section 20 of Scott township, and stone has been taken out at other points northward to Stanton. The stone used came from two ledges, each about one foot thick, and separated by six inches of marly shale. The upper layer is a yellowish gray, earthy limestone; the lower, a hard, grayish blue limestone, containing particles of iron pyrite which are often oxidized to the brown hydroxide or iron rust. Both strata are suited for undressed dimension stone and for foundation work.

A small amount of stone has been removed from an opening one and one-half miles east of Villisca. But one bed of value occurs here, and it is covered with several feet of shales. From this point northward, the Upper Coal Measures can be traced along the West Nodaway to the north county line.

Suitable stone for quarrying is found in the vicinity of Grant (Milford) in Douglas township. Here a number of quarries have been worked, but from only one is stone now being removed. The section is almost entirely limestone, and the ledges vary from a few inches to more than three feet in thickness. The old Fisher quarry, located near the south edge of section 3, and west of the river, is now worked intermittently by Mr. Richard Berry. The strata now exposed are:

	· · · · ·	LEET.
6.	Soil, loess, oxidized drift, sand and gravel	5
5.	Shale, plastic, gray to yellow	1호
4.	Shaly limestone, fossiliferous, thinly laminated and of no value	1
3.	Shale, soft, yellow	1-2
2.	Weathered limestone, nodular, yellow, marly texture; flint in	
	lower portion, distinctly separated from No. 1	18
1.	Limestone, filled with Fusulina which stand out on weathered	
	faces. Many small and large flint nodules often including	
	the Fusulina; yellow to gray in color, numerous cavities	
	lined with calcite. One solid ledge and apparently of a fair	
	grade	$3\frac{1}{4}$

EE ET

PAGE COUNTY.

The rock is exposed at the mill dam at Grant, and at other points up the river into Cass county. It has been quarried directly across the Nodaway from the Berry opening. No stone has been taken out for some time, but there is an old face some 600 feet in length along the hill-side. The covering is not excessive.

PAGE COUNTY.

The strata belonging to the Missouri stage in Page county are composed very largely of argillaceous beds, varying from typical shale to marly clays, and clayey limestones. Relatively thin beds of limestone are found in most exposures, alternating with much thicker beds of shale to such an extent as to make economical quarrying of the limestone impossible.

Two distinct horizons of Missouri limestone strata are exposed in the county, one along the East and West Nodaways, and the other principally along the Middle Tarkio river. Stratigraphically the latter come above the beds exposed on the Nodaway rivers, and are considered by Calvin to be the equivalents of the limestones quarried at Stennett in Montgomery and near Macedonia in Pottawattamie counties.




FIG. 44-Exposure of the Forbes limestone near Hawleyville, Page county 33

GEOLOGY OF IOWA QUARRY PRODUCTS.

Limestone has been quarried at Coin in the southern part of Lincoln township, and the same strata have been worked at intervals along the Middle Tarkio to the north line of the county. In most places the outcropping ledges are displaced and weathered, and a section of any considerable thickness is seldom seen.

A new quarry opening on the farm of Mr. Burns near the southeast corner of the southwest quarter of section 22, Tarkio township, affords the following section:

	FI	EET.
5.	Drift	10
4.	Fusulina limestone	1
3.	Yellow shale	4
2 .	Limestone, soft, yellow	율
1.	Blue, fine-grained, hard limestone, breaking at right angles to	
	bedding planes into excellent blocks for building purposes.	
	Fossiliferous, and contains occasional sphalerite grains	11

Professor Calvin^{*} gives a composite section from a number of openings in this same region and in section 27, which includes the following members, coming below those just given:

4.	Shale	12
	Limestone, soft, but of fair quality	
	Shale	
1.	Limestone	2

VEET

No. 1 is an excellent stone for a variety of purposes and is the ledge chiefly sought in all of the quarries. It is durable and the most important building stone in the county.

The next good exposure is to be seen in section 18, Douglas township, on a small tributary to the Tarkio:

5.	Drift, maximum of	20
4.	Fusulina limestone cap above quarry ledge	8
3.	"Blue ledge" limestone No. 1 of Burns' quarry section	1 +
2.	Calcareous and fossiliferous bluish shale	7
1.	Yellow, marly clay, apparently weathered limestone	11

As stated, the "blue ledge" is the one sought at all of the numerous small quarries along the Tarkio, the associated strata being almost universally of too incoherent a nature to be of value for building purposes. This ledge lies about eight feet above the water in the Douglas township exposures while in

^{*} Geology of Page county, Iowa Geol. Survey, Vol. XI, p. 430.

Tarkio and Lincoln townships it appears twenty to thirty feet above the stream. Although it crops out in both sides of the valley at intervals for miles, the heavy drift covering and its association with worthless argillaceous beds that require removal, render very limited in extent the quarrying possible at any one plant. From the natural outcop it is seldom possible, with the present hand methods of quarrying, to work back over twenty feet before the overburden becomes too heavy. Locally, however, this stone has been and will continue to be a very valuable resource to the county.

On a small branch of the East Nodaway, three-quarters of a mile above Hawleyville in Nebraska township, there is an exposure of some magnitude, composed of strata which lie, geologically, below the Tarkio beds. The section comprises alternating bands of calcareous and argillaceous material. The individual members are seldom more than a foot in thickness, and it is not probable that any of them will ever possess more than a very limited local value for building purposes. Similar beds are exposed below, the mill at Braddyville in section 31, Buchanan township. At both localities the Missouri beds are overlain by heavy deposits of loess and drift.

POTTAWATTAMIE COUNTY.

With the exception of small areas near the eastern edge of the county, the underlying inducated rocks belong to the Missouri stage of the Upper Carboniferous. These are limestones and shales. In general they lie deeply buried beneath the glacial deposits and where exposed along some of the larger streams, are usually overlain with great depths of drift and loess.

There are but two districts where Missouri strata are exposed. In Carson and Macedonia townships, in the vicinity of the towns of Carson and Macedonia, several small quarries have been operated. No stone is, however, being taken out at the present time, and all exposures are greatly obscured.

At the John Marten quarry near the northwest corner of section 23, Macedonia township, the main quarry beds are covered with fifteen feet of marly shales and weathered fossiliferous limestone, above which are eight to ten feet of drift and loess. The layers quarried consist of three ledges of gray, compact limestone, each about a foot thick and separated by seams of marly material. The upper layer contains nodules of dark chert. Below the gray stone are three feet of a soft, yellow limestone filled with *Fusulina cylindrica*. Similar strata were formerly worked near the northeast corner of section 27 in the Tompkins quarry. West of the river and opposite the town of Carson in section 3 of Carson township, rock has been quarried at several points along the edge of the valley. The following section was formerly exposed on the land of Mr. David Snapp:

		FEET.
7.	Drift and loess	20
6.	Limestone, gray, hard, strong, highly fossiliferous	6
5.	Shale, gray, indurated	.7
4.	Limestone, dark, soft, of fine and uniform texture, gray to	
	black, fossiliferous	1
3.	Shale	.5
2.	Limestone, dark, impure, fine-grained, soft	.5
1.	Shale, greenish gray, exposed	2

All of the rock ledges open to view in this district are much weathered, and of a poor grade for building purposes. These conditions, along with the heavy stripping that would be required, the thinness of the individual usable ledges, and their being interbedded with such large proportions of worthless materials, are all unfavorable to the development of the quarry business.

The Missouri limestones have been quarried at two other points in the county in past years; below the town of Crescent in sections 27 and 34, and on Mosquito creek, section 21, Garner township. At the former locality, the following strata outcrop almost continuously for three-fourths of a mile at the base of the Missouri river bluff.

		FEET.
6.	Loess and drift up to	100
5.	Limestone, yellowish to gray, in ledges six inches to one foot	
	in thickness, occasionally brecciated and at times having a	
	finely oölitic texture	5
4.	Shale, yellow	2
3.	Limestone, yellowish gray, compact, occasionally oölitic, fos-	
	siliferous	

TAYLOR COUNTY.

FEET.

These strata afford a good quality of building material, and lime was burned here many years ago. But the enormous quantity of stripping necessary to render any considerable amount of the stone available, is a barrier to further development at this point.

The Mosquito creek quarry has long since been abandoned and the strata are very meagerly exposed. Here also the extremely heavy overburden renders the further working of the quarry practically impossible.

TAYLOR COUNTY.

There seems little possibility that the quarry interests of Taylor county will attain any important development. The county is universally covered with glacial materials, and the underlying strata, where they do appear, consist largely of shales and shaly limestones. Stone has been quarried at but one known point in the county, viz., at Bedford. It is fifteen years since this quarry was worked and the ledge is almost entirely hidden from view. The stone was taken from about water level in East Hundred and Two creek at a point 100 yards north from the railroad station. The main ledge is about ten inches thick and contains abundant Fusulinæ. It splits very easily and is said to go to pieces in the weather. These qualities, along with the thick overburden, which runs twenty to thirty feet, have prevented its use.

Thin beds of limestone have been exposed in the banks of the Nodaway in the northwest corner of Dallas township, where they occur interstratified with much greater thicknesses of argillaceous strata. A detailed section may be found in *Geology of Page County*.* The factors just enumerated would prevent the utilization of these beds for structural purposes. The drift covering is more than ten feet in thickness, and the calcareous strata are of poor quality.

^{*} Samuel Calvin, Iowa Geol. Survey, Vol. XI, p. 423.

The Permian.

In the vicinity of Fort Dodge in Webster county a series of red clays associated with gypsum occur over a small area and comprise a well marked formation. In the earlier volumes of the present Survey these beds were referred by Keyes to the Cretaceous. The concensus of opinion at the present time favors Wilder's reference to the Permian and the strata are so considered in this report.

The only beds sufficiently indurated to merit consideration as a possible source of structural materials belong to the gypsum itself. In the early history of the county quarries were opened in the gypsum beds which outcrop along the Des Moines river below Fort Dodge and the natural stone was used for foundation purposes and even to construct the walls of buildings by the pioneer settlers of the county. Some of these old buildings still stand and the walls are in a fair state of repair. It was soon found, however, that the stone was too soft and too easily dissolved in meteoric water to warrant its general use in important structures. At the present time while its use as a building stone has been abandoned it is being developed extensively for the manufacture of hard wall plasters, calcimines, Plaster of Paris and as a mineral paint.

The Cretaceous.

The Cretaceous system is represented in Iowa by rather loosely aggregated sandstones, clay-shales and marly limestones. The sandstones are prevailingly calcareous. Occasionally they are sufficiently indurated to merit consideration as a source of structural materials. This is notably true in Woodbury county where the stone was developed formerly and sold as "Sioux City Granite." No commercial quarrying is being done at the present time on account of the excessive overburden.

The calcareous deposits have been explored to some extent but with slight promise of future development. The marl and chalk beds attracted some attention at one time as a possible source of material suitable for the manufacture of Portland cement. The thinness and patchy character of the beds, and the heavy overburden are considered sufficient to indefinitely postpone the development of the beds.

CALHOUN COUNTY.

Imperfectly inducated beds belonging to the Cretaceous are known to outcrop along Lake creek, about one and a half miles northwest of Lake City. Similar beds are reported to outcrop along the Coon river in the southwestern portion of the county. Near the plant of the Lake City Brick and Tile Company, the following section may be observed:

		FEET.
5.	Drift and wash	10
4.	Shale, somewhat fissile, grayish blue to dark blue, dries a light	
	gray-blue	4
3.	Sandstone, friable, in three ledges of about equal thickness;	
	the lower ledge ferruginous and concretionary; the middle	
	layer unindurated, white; the top layer stained a variable	
	yellow	2
2.	Shale, clayey, mixed, not laminated; variable	
1.	Sandstone, ferruginous and concretionary, exposed above bed	
	of creek	5

Only the concretionary portions of the sandstones are sufficiently inducated for structural purposes. The clay-shale is rather siliceous and might be used in the manufacture of Portland cement when blended with limestone similar to that exposed in Humboldt and Pocahontas counties. The heavy overburden and absence of transportation facilities detract from its attractiveness as a commercial proposition. The analysis of the clayshale is as follows:

Silica	74.83
Alumina	12.20
Ferric oxide	1.24
Lime	2.22
Magnesia	1.08
Potash	0.32
Soda	1.08
Sulphur trioxide	2.00
Loss on ignition	5.15
Moisture at 100°C	0.58
- Total	100.70
J. B. WEEMS,	

CASS COUNTY.

Although but few exposures are known, the gravels, sandstones, and clays of the Nishnabotna sub-stage of the Dakota probably occupy considerable areas in Cass county. The sandstone is, as a rule, friable and the grains are not sufficiently well cemented to make it of value for building purposes. Directly south of the town of Lewis in section 15 of Cass township. and to the east of the river, is an outcrop in which the sandstone is of a fairly firm texture and from which large amounts have been removed, to be used locally. It is composed largely of fine, even grains of sand, with occasional larger fragments of limestone, partially cemented together with iron oxide. Small mica scales are scattered through it. While the stone is tender and requires careful handling on first exposure, it is said to harden very materially on drying, and with age. The sandstone breaks somewhat irregularly, but as readily in one direction as in another. Eight to twelve feet of the rock are exposed. So far as known, this is the only locality in the county where the Dakota beds afford a quarry product.

GUTHRIE COUNTY.

Suitable materials for building purposes are to be had from the Cretaceous strata, which supply unlimited quantities of sandstone and which are available over the western two-thirds of the county. These are, however, fit for local, rough work only, as they are in general but partially consolidated and will endure neither much handling nor shaping. The sandstone has been quarried on a small scale at many points in the county, particularly along the Raccoon and its branches in the vicinity of Glendon, in Plover township. Both the conglomerate and sandstone are quite commonly employed in foundations for farm buildings.

POTTAWATTAMIE COUNTY.

Strata belonging to the Cretaceous system underlie portions of Pottawattamie county east of the West Nishnabotna river. They consist of beds of clay and soft, friable sandstone, the latter varying in color from white to gray and brown. The entire county is deeply covered with Pleistocene deposits and the only

evidence of the presence of the Cretaceous comes from deep wells and a few scattering exposures near the extreme southeast corner of the county.

J. A. Udden^{*} records a maximum thickness of forty-two feet of Cretaceous sandstone occurring in the northeast quarter of section 36, Wright township, as an escarpment over a quarter of a mile in length, facing the river. It is again seen near the southeast corner of section 1 of this same township, also in section 28 of Grove township. In all instances, the rock is of uniform fine texture, but the grains of sand are poorly cemented so that it will usually crumble in the hand. Bedding is not conspicuous, great thicknesses appearing as one continuous ledge. All the exposures noted are heavily covered with glacial deposits. Aside from being the source of local supplies of good sand, the Cretaceous sandstones of this county are of little economic value.

PLYMOUTH AND WOODBURY COUNTIES.

The Cretaceous beds in Plymouth and Woodbury counties comprise an extensive and somewhat complicated series of sandstones, shales and limestones. The limestones often present a marly facies and are practically confined to the upper portion of the Cretaceous, the Benton sub-stage. The principal calcareous member of the Cretaceous in this locality was named The Inoceramus Beds by White.* Later, the beds were referred to the Niobrara division of Meek and Hayden, but more recent studies show that they are to be correlated with The Green Horn Limestone, the middle division of the Benton group as it is developed in the Edgemont quadrangle, South Dakota. In the vicinity of Sioux City, the arenaceous beds are highly indurated in places and become quartzitic in character. They have been quarried to a limited extent, but the excessive overburden renders any extensive development of the beds commercially impossible. The calcareous beds are best exposed in Cedar Bluff and vicinity, near Westfield, and near LeMars. At all of the above places they are interbedded with shales and arenaceous deposits and usually overlain with a thick deposit of loess and glacial debris.

^{*}Geology of Pottawattamic county. Iowa Geol. Survey, Vol. XI, p. 237. *Report on the Geol. Surv. of the State of Iowa, by Charles A. White, M. D., Vol. I, p. 293; Des Moines, 1870.

They attain a maximum thickness of about thirty feet and are sufficiently pure to be used in the manufacture of lime and Portland cement. The following partial analyses were made for the Survey:

	Ι.	II.
Calcium carbonate (CaCO ₃)	83.70	94.39
Magnesium carbonate (MgCO ₃)		0.70
I. Chalk rock from old quarries on Big Sioux river a	south of	West-

field, Plymouth county. II. Chalk rock from Deep creek northeast of LeMars, southwest quar-

ter of section 2, America township, Plymouth county.

While the beds were formerly used in the manufacture of lime, the introduction of cheap limes of better grade from other localities has caused the abandonment of the industry. The great amount of stripping which must be done in order to develop the beds renders them unavailable under present conditions for the manufacture of Portland cement.

SAC COUNTY.

Stratified rocks outerop at but a single point within the confines of the county so far as known at this time. At Grant City the Coon river impinges strongly against its south bank and uncovers a series of coarse-grained sandstones, clay-shales and chalk deposits, the assemblage aggregating forty or fifty feet in thickness and belonging to the Cretaceous system. Where exposed the sandstone is not sufficiently indurated to be useful as a structural material. The clay-shales are of good quality and are used in a small way in the manufacture of brick. The chalk was used formerly for the manufacture of lime, an industry which long since was abandoned. The clay-shales and chalk blended in the proper proportions would probably produce a mixture suitable for the manufacture of Portland cement. The smallness of the section and the inaccessibility of the beds make such use impossible. PLYMOUTH COUNTY.




PLATE LXI-Chalk cliff on the Sioux river, Plymouth county.

The Pleistocene.

The various drift sheets supply a great variety of structural materials. Practically every great group of rocks save the volcanic is represented. The granitoid and gneissoid rocks are the predominant types. The Iowan drift area, especially, is rich in gigantic red and gray granites which have been and are being used extensively for structural purposes with excellent results. The high cost of working the bowlders into shapes suitable for building has been the chief factor against their general usage. In northwestern and western Iowa bowlders of the pink to red Sioux quartzite are common, but are usually of much smaller size than the granites of the Iowan.

Acknowledgments.

The writers have been the recipients of many courtesies from the quarrymen of the state, especially from those in charge of the commercial quarries.

The county reports have been freely used and oftentimes without mention in the text. The chapter on Cements, as previously stated, has been compiled largely from the paper by Eckel and Bain which appears in volume XV of these reports.

Most of the laboratory work on limes and cement materials was done by or under the immediate direction of the junior author of this report while the senior author assumes the major portion of the responsibility for the field work.

The Survey is fortunate in being able to include the chapter on Power Plants by Professor Bissell, which will undoubtedly prove a valuable reference work for commercial quarrymen.

The special tests of building stone, were made largely under the direction of Dean A. Marston.

The writers have had the advice and assistance of the officials of the Survey, especially the Director. The general geological section with notes prepared by Professor Calvin is an important contribution and aids greatly in understanding the sequence of the various quarry horizons. To these and to all who have in any way facilitated the work the authors take this occasion to acknowledge their obligations.